

## **CITY OF STONECREST, GEORGIA**

## CITY COUNCIL MEETING - AGENDA

## 3120 Stonecrest Blvd., Stonecrest, GA 30038

## Monday, August 22, 2022 at 7:00 PM

## Mayor Jazzmin Cobble

Council Member Tara Graves - District 1 Council Member Rob Turner - District 2

District 3 - Vacant Mayor Pro Tem George Turner - District 4

Council Member Tammy Grimes - District 5

Citizen Access: Stonecrest YouTube Live Channel

I. CALL TO ORDER: George Turner, Mayor Pro-Tem

II. ROLL CALL: Sonya Isom, City Clerk

III. INVOCATION

IV. PLEDGE OF ALLEGIANCE

V. APPROVAL OF THE AGENDA

VI. REVIEW AND APPROVAL OF MINUTES

**a.** Approval - of the July 25, 2022 Meeting Minutes

## VII. PUBLIC COMMENTS

The meeting will be conducted in person. Citizens may also submit public comments via email to <a href="mailto:cityclerk@stonecrestga.gov">cityclerk@stonecrestga.gov</a> by 2 pm on the day of the meeting to be read by the City Clerk.

There is a two (2) minute time limit for each speaker submitting or reading a public comment.

## VIII. PUBLIC HEARINGS

Citizens wishing to participate and comment during the public hearing portion of the meeting may comment in person. You may also submit your request including your full name, address, position on the agenda item you are commenting on (for or against) via email to <a href="mailto:cityclerk@stonecrestga.gov">cityclerk@stonecrestga.gov</a> by 2 pm the day of the Hearing. A zoom link for the meeting will be sent to you.

When it is your turn to speak, please state your name, address and relationship to the case.

As an alternative, you can submit comments and questions to the same email address by the same deadline to be read into the record at the meeting.

There is a ten (10) minute time limit for each item per side during all public hearings. Only the applicant may reserve time for rebuttal.

- **a.** For Decision- IDI Rezoning Ray White
- **b.** For Decision RZ-22-004 592 Lounge, LLC Ray White
- **c.** For Decision- RZ-22-005 3266 Hayden Quarry Ray White
- d. For Decision RZ-22-006 2975 Evans Mill Rd Ray White
- **e.** For Decision TMOD-22-001 Definitions and Uses *Ray White*
- IX. CONSENT AGENDA
- X. APPOINTMENTS
- XI. REPORTS & PRESENTATIONS
  - a. Presentation Mayor's Special Acknowledgements Mayor Jazzmin Cobble
- XII. OLD BUSINESS
  - **a.** For Decision Decriminalization of Marijuana 2nd Read *Mallory Minor*
  - **b.** For Decision SPD22-0000010 Preliminary Plat for Crestwind Township Ray White
  - **c.** For Decision SPD22-000011 Stonecrest Estates Preliminary Plat Ray White
  - **d.** For Decision Carl Vinson Institute of Government Study *Hari Karikaran*
- XIII. NEW BUSINESS
  - **a.** For Decision URA Resolution Winston Denmark
  - **b.** For Decision ARPA Janice A. Jackson
- XIV. CITY MANAGER UPDATE
- XV. MAYOR AND COUNCIL COMMENTS
- XVI. EXECUTIVE SESSION

(When an executive session is required, one will be called for the following issues: 1) Personnel, 2) Litigation, 3) Real Estate)

#### XVII. ADJOURNMENT

Americans with Disabilities Act

The City of Stonecrest does not discriminate on the basis of disability in its programs, services, activities and employment practices.

If you need auxiliary aids and services for effective communication (such as a sign language interpreter, an assistive listening device or print material in digital format) or reasonable modification to programs, services or activities contact the ADA Coordinator, Sonya Isom, as soon as possible, preferably 2 days before the activity or event.



# CITY OF STONECREST, GEORGIA

## CITY COUNCIL MEETING - MINUTES

3120 Stonecrest Blvd., Stonecrest, GA 30038

Monday, July 25, 2022 at 7:00 PM

Mayor Jazzmin Cobble

Council Member Tara Graves - District 1 Council Member Rob Turner - District 2

District 3 - Vacant Mayor Pro Tem George Turner - District 4

Council Member Tammy Grimes - District 5

Citizen Access: Stonecrest YouTube Live Channel

I. CALL TO ORDER: George Turner, Mayor Pro-Tem

The meeting started at 7:04 pm

II. ROLL CALL: Sonya Isom, City Clerk

Mayor Jazzmin Cobble, Councilmembers Tara Graves, Rob Turner, and Tammy Grimes all present with Mayor Pro Tem George Turner attending via Zoom due to illness.

III. INVOCATION

Invocation given by Councilmember Rob Turner.

- IV. PLEDGE OF ALLEGIANCE
- V. APPROVAL OF THE AGENDA

**Motion** - Made by Councilmember Robert Turner to approve the agenda for the City Council Meeting July 25, 2022. Councilmember Tara Graves seconded.

Motion passed unanimously.

- VI. REVIEW AND APPROVAL OF MINUTES
  - a. Approval of the June 29, 2022 Meeting Minutes

**Motion** - made by Councilmember Tammy Grimes to approve the June 29, 2022 meeting minutes with mentioned observations. Councilmember Tara Graves seconded.

## Motion passed unanimously.

**Approval** - of the July 6, 2022 Special Called Meeting Minutes

**Motion**- made by Councilmember Tara Graves to approve July 6, 2022 meeting minutes. Councilmember Rob Turner seconded.

Motion passed unanimously.

**Approval** - of the July 11, 2022 Special Called Meeting Minutes

Motion - made by Councilmember Robert Turner to approve July 11, 2022 Special Called meeting minutes. Councilmember Tammy Grimes seconded.

Motion approved unanimously.

#### VII. **PUBLIC COMMENTS**

The meeting will be conducted in person. Citizens may also submit public comments via email to cityclerk@stonecrestga.gov by 2 pm on the day of the meeting to be read by the City Clerk.

There is a two (2) minute time limit for each speaker submitting or reading a public comment.

City Clerk Sonya Isom read the one (1) public comment submitted online by Malaika Wells.

## In person comments:

Terry Fye: Spoke in support of Decriminalization of Marijuana.

Dave Marcus: Spoke on a lack of transparency in the city with the failure to have the packet posted in a timely manner and lack of documentation included. He also spoke against the city doing a study on Public Works. He stated that the city was not ready to take on Public Works and should focus on other departments/areas where improvements can be made.

Robert McPherson: Stated that he intended to speak on an item on the agenda later in the meeting, Stonecrest Estates.

Faye Coffield: Asked that council approve Wineries and Chicken farms in District 5, asked that Council mandate that all townhomes landscaping look like the landscaping that is seen in the townhomes next door, 2975 Evans Mills and 6378 East Glen are single family homes; there has been an error resubmitted, and this will open doors for commercial properties on Evans Mill. Asked that Council keep an eye out for this. She also suggested that Council take a ride down 124 towards Snellville and they will see why citizens are upset; clear distinction of where Gwinnett County ends and Stonecrest begins. Tractor Trailer concerns.

Justin Parker: Stated that he intended to speak on an item on the agenda later in the meeting, Stonecrest Estates.

#### VIII. **PUBLIC HEARINGS**

Citizens wishing to participate and comment during the public hearing portion of the meeting may comment in person. You may also submit your request including your full name, address, position on the agenda item you are commenting on (for or against) via email to <u>cityclerk@stonecrestga.gov</u> by 2 pm the day of the Hearing. A zoom link for the meeting will be sent to you.

When it is your turn to speak, please state your name, address and relationship to the case. As an alternative, you can submit comments and questions to the same email address by the same deadline to be read into the record at the meeting.

There is a ten (10) minute time limit for each item per side during all public hearings. Only the applicant may reserve time for rebuttal.

## a. Public Hearing - 3935 Cain Mill Drive- Short-term Rental - Ray White

Planning and Zoning Director Ray White gave a presentation. Staff recommendation is to approve. The Planning Commission has also approved.

**Motion** - made by Councilmember Rob Turner to open Public Hearing. Councilmember Tara Graves seconded.

## Motion passed unanimously.

Robert Peterson owner of the property spoke in favor of this item.

Faye Coffield spoke in opposition of this item. She expressed that she has concerns about stronger rules in regards to AirB&Bs. She suggests that they are monitored heavily and only a certain number of issues before the permit is revoked. No tolerance policy if allowed.

Angela Russell expressed concern about a lack of information.

**Motion** - made by Councilmember Rob Turner to close Public Hearing. Councilmember Tara Graves seconded.

#### Motion passed unanimously.

## **b.** For Decision - 3935 Cain Mill Drive - Short Term Rental - Ray White

Ray White, Planning and Zoning Director, stated a new SLUP application is required every year and if there is an issue at this property, this can be revoked and the parking requirement falls on the owner. He clarified that owners should not have long term leases or longer than 30 days. The code does not want a continuation of this practice but no timeline provided. Conditions can be added to the code. This is not considered a home occupation and if there are no violations within the year, the SLUP can continue. If there is a violation, the SLUP is voided at one year and the owner has to come back before Council to reapply.

**Motion** - made by Councilmember George Turner to approve SLU-22-005. Councilmember Rob Turner seconded.

## Motion passed unanimously.

## IX. CONSENT AGENDA

## X. APPOINTMENTS

a. Swearing In of District 5 Planning Commissioner Lemuel Hawkins - *Mayor Jazzmin Cobble* 

#### XI. REPORTS & PRESENTATIONS

Presentation by Councilmember Tammy Grimes to acknowledge Levi and Joshua Morris.

#### XII. OLD BUSINESS

**a.** For Decision - Carl Vinson Institute of Government Study - Hari Karikaran

Hari Karikaran gave a brief presentation.

**Motion** - made by Councilmember Tammy Grimes to defer this item until the next Council Meeting. Councilmember Tara Graves seconded.

Mayor Cobble stated that this would exceed the one hundred and twenty (120) days. Councilmember Rob Turner offered an amendment to the motion that this item could be heard at a special called meeting if possible. Councilmember Tara Graves seconded.

## Motion passed unanimously.

**b.** For Decision- Preliminary Plat for Crestwind Township - Ray White

Ray White gave a presentation. He stated that staff recommends approval of this Preliminary Plat as all requirements have been met under the Overlay uses. He stated that there is a conflict underway looking at the Overlay district that would allow for residential development to take place in a C-1 and C-2 zone. He stated that it was up to the Council to revisit it's zoning classifications.

Attorney Michelle Battle, representative for the builder, provided some clarification on why this item was before council for a decision and stated this was a Staff oversight issue that was now being corrected. She stated that she was not there when the oversight took place but was called in after the issue arose. She stated that a decision about this community being a rental community or not has not yet been made and the approval of this plat is simply a technical review. She stated that all requirements have been met and the LDP is ready for issuance.

City Attorney Winston Denmark provided some clarity on what Ray White and staff recommended. He stated based on all satisfied requirements, the staff has recommended that Council approve this Preliminary Plat. He stated he acknowledges some un-readiness from Council about this matter and recommended taking additional time to have their questions answered before moving forward.

**Motion** - made by Councilmember Tara Graves to defer this item until the next Council Meeting. Councilmember Rob Turner seconded.

Motion passed unanimously.

## XIII. NEW BUSINESS

**a.** For Decision - TMOD-22-001 Definitions and Uses - Ray White

Ray White gave an introduction and gave a recommendation of approval.

**Motion** - made by Councilmember Rob Turner to defer until the next Council Meeting. Councilmember Tammy Grimes seconded.

Motion passed unanimously.

**b.** For Decision - Stonecrest Estates Preliminary Plat - Ray White

Ray White provided an introduction and stated that Staff would like to take another look at the proposal because of the lot configuration. Staff is recommending that the item be deferred.

Rob McPherson spoke and asked that a conditional approval be given by Council.

**Motion** - by Councilmember Tara Graves to defer to a special called meeting or the next Council meeting. Councilmember Tammy Grimes seconded.

Motion passed unanimously.

**c. For Decision** - Resolution for Approving the Municipal Court Fee Schedule - *Mallory Minor* 

Mallory Minor gave a presentation.

**Motion** - made by Councilmember Rob Turner to approve the Resolution for the Municipal Court Fee Schedule. Councilmember Tammy grimes seconded.

Motion passed unanimously.

d. For Decision - Decriminalization of Marijuana - Mallory Minor

Mallory Minor provided a brief presentation. This item is a first read.

e. For Decision - Participation in the Community Service Program - Mallory Minor

Mallory Minor gave a brief presentation.

**Motion** - made by Councilmember Tammy Grimes to approve the Participation in the Community Service Program. Councilmember Tara Graves seconded.

Motion passed unanimously.

**f.** For Decision - Resolution for 2022 Resurfacing Contract - Gia Scruggs

Gia Scruggs gave a brief introduction.

**Motion** - to approve Stewart Brothers Inc Contract for 2022 resurfacing by Councilmember Tammy Grimes. Councilmember Tara Graves seconded.

## Motion passed unanimously.

**Motion -** Made by Councilmember Tammy Grimes to approve the ER Snell contract for 2022 resurfacing. Councilmember Tara Graves seconded.

## Motion passed unanimously.

For Decision - Fiscal Year 2023 Budget Calendar - Janice Allen Jackson

Janice Allen Jackson provided a brief introduction.

**Motion** - made by Councilmember Rob Turner to approve the FY2023 Budget Calendar. Councilmember Tara Graves seconded.

## Motion passed unanimously.

For Decision - Resolution for Service Delivery Strategy - Janice Allen Jackson

Janice Allen Jackson provided an brief introduction.

**Motion** - made by Councilmember Tara Graves to approve the Resolution of Service Delivery Strategy. Councilmember Tammy Grimes seconded.

Motion passed unanimously.

#### XIV. CITY MANAGER UPDATE

Janice Jackson gave an update on Covid-19 statistics and also told Council that all Senior Leadership positions have been filled.

#### XV. **EXECUTIVE SESSION**

(When an executive session is required, one will be called for the following issues: 1) Personnel, 2) Litigation, 3) Real Estate)

Motion - made by Councilmember Rob Turner to go into Executive Session for personnel and legal matters. Councilmember Tara Graves seconded.

## Motion passed unanimously.

Motion - made by Councilmember Rob Turner to end Executive session. Councilmember Tara Grimes seconded.

Motion passed unanimously.

#### XVI. MAYOR AND COUNCIL COMMENTS

Councilmember Tara Graves spoke about an community engagement event to be held at Stonecrest Library in August. She stated the event would be a 6-month lookback, community building, and sharing concerns and ideas. The date is to be determined and the information regarding the evert will be posted on the City's website and to social media. She stated July is Parks and Rec month and acknowledged the Parks and Rec (Leisure Services) staff and the back to school pop up event. She stated they are doing an amazing job and that she met the new Director Benjamin Dillard. She mentioned that back to school would also be taking place August 8th and that traffic would be changing. She mentioned she attended a great event by The First Black Family Magazine presented Mayor Cobble with the Black Family Impact award, a certificate of acknowledgement, on their behalf.

Councilmember Rob Tuner thanked Leisure Services Department for the popup event and Stonecrest citizens and staff.

Tammy Grimes mentioned the pop up event at Salem park happening on Friday and said she looked forward to everyone joining the event. She mentioned she visited Village Park in Henry County and was look forward to some changed in Salem's Park.

George Turner yielded to the Mayor.

Mayor Cobble mentioned the Park pop up event this Friday and that council is excited about all the other upcoming events in the City. Council was excited to join Traditions to celebrate their joint committee accreditation. A Job Well Done on their service to this community. Upcoming Proclamations this week and one last week. Look forward to supporting and encouraging them.

George Turner spoke about Covid - 19 and stated the numbers are going up. Council is gathering numbers about fatalities in the area and looking into a possible state of emergency. Code Enforcement is a major focus right now with the illegal dumping and citizens complaints about the same issue. Our brand and bridgescape designs will be apart of upcoming discussions and meetings.

## XVII. ADJOURNMENT

**Motion** - made by Councilmember Tammy Grimes to adjourn. Councilmember Rob Turner seconded.

## Motion passed unanimously.

Meeting ended at 11:37pm

#### Americans with Disabilities Act

The City of Stonecrest does not discriminate on the basis of disability in its programs, services, activities and employment practices.

If you need auxiliary aids and services for effective communication (such as a sign language interpreter, an assistive listening device or print material in digital format) or reasonable modification to programs, services or activities contact the ADA Coordinator, Sonya Isom, as soon as possible, preferably 2 days before the activity or event.



## CITY COUNCIL AGENDA ITEM

SUBJECT: RZ-22-002 IDI Rezoning			
AGENDA SECTION: (check all that apply)  □ PRESENTATION □ PUBLIC HEARING □ CONSENT AGENDA □ OLD BUSINESS □ NEW BUSINESS □ OTHER, PLEASE STATE: Click or tap here to enter text.			
	that apply)  SOLUTION		
ACTION REQUESTED	D: ☑ DECISION ☐ DISCUSSION, ☐ REVIEW, or ☐ UPDATE ONLY		
Previously Heard Date(s): Click or tap to enter a date. & Click or tap to enter a date.  Current Work Session: Click or tap to enter a date.  Current Council Meeting: Monday, August 22, 2022			

SUBMITTED BY: Keedra T. Jackson, Senior Planner of Planning & Zoning

PRESENTER: Ray White, Director of Planning & Zoning

**PURPOSE:** The applicant is requesting to rezone the subject properties from M and M-2 for the development of three warehouse building

**FACTS:** The applicant is requesting to rezone the 188.140 +/- acres of the subject property from M (Light Industrial) District and M-2 (Heavy Industrial) District to M (Light Industrial) District to allow the development of a three-building warehouse project. Subject Property consisting of three warehouse buildings totaling ±1,932,122 square feet, parking, and associated site improvements. The Applicant intends to rezone all parcels comprising the Subject Property to the M zoning district to create a uniform zoning for the development and allow the consolidation and replatting of the property in the future. In addition, the Applicant seeks to amend the conditions of zoning to better align with current design practices and to allow the Proposed Development.

**OPTIONS:** Choose an item. Click or tap here to enter text.

**RECOMMENDED ACTION:** Approval/Conditions

Item VIII. a.



# CITY COUNCIL AGENDA ITEM

## **ATTACHMENTS:**

- (1) Attachment 1 Staff Report
- (2) Attachment 2 IDI Rezoning Ordinance
- (3) Attachment 3 2022 Sonecrest Logistics Center DRI 3584- Final Report
- (4) Attachment 4 Click or tap here to enter text.
- (5) Attachment 5 Click or tap here to enter text.

Item VIII. a.



## PLANNING COMMISSION

## Planning Commission August 2, 2022 / Mayor and City Council Meeting August 22, 2022

#### **GENERAL INFORMATION**

**Petition Number:** RZ-22-002

**Applicant:** Nick Faber, IDI Logistics

Owner: James W. Kelly, Jr. and Daniel H. Kelly

**Project Location:** 2300, 2330, 2368 and 2376 South Stone Mountain Lithonia Rd and 1801

Coffee Rd.

Parcels: 16-125-01-002, 16-125-01-153, 16-124-01-003, 16-132-01-019, and 16-

132-01-001).

**District:** District 1

**Acreage:** 188.140 +/- acres

**Existing Zoning:** M (Light Industrial) / M-2 (Heavy Industrial)

**Proposed Zoning:** M (Light Industrial)

**Comprehensive Plan Community:** 

**Area Designation** 

HIND (Heavy Industrial)

**Proposed Development/Request:** The applicant is requesting to rezone the subject properties from M and

M-2 for the development of three warehouse building

Staff Recommendations: Approval/Conditional

**Planning Commission** Recommended Approval with Conditions

City Council Deferred back to Planning Commission for due to incorrect legal ad,

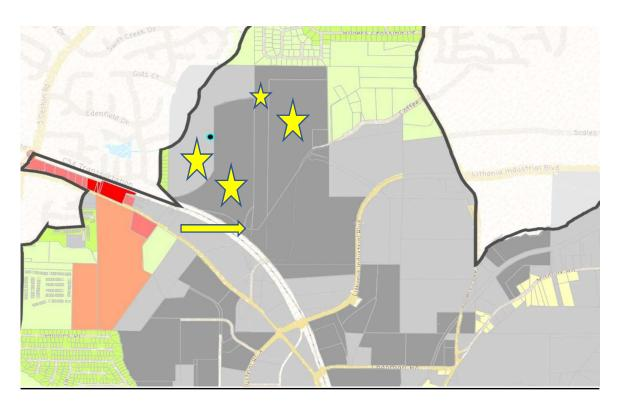
property deed and survey

ΚJ

13



## **Zoning Map**



**Zoning Case: RZ-22-002** 

Address: 2300, 2330, 2368, 2376 South Stone Mountain Lithonia Rd and 1801 Coffee Rd.

Current Zoning: M (Light Industrial) and M-2 (Heavy Industrial)

**Proposed Zoning: M (Light Industrial)** 



**Subject Property** 



# PLANNING COMMISSION <u>Aerial Map</u>



## **PROJECT OVERVIEW**

#### Location

The subject properties are located at 2300, 2330, 2368, 2376 South Stone Mountain Lithonia Road and 1801 Coffee Road (Parcel IDs: 16-125-01-002, 16-125-01-153, 16-124-01-003, 16-132-01-019, and 16-132-01-001). The Subject Property consists of a  $\pm 188.140$ -acre assemblage off five parcels located in Land Lots 124, 125 and 132, 16th District, City of Stonecrest, DeKalb County, Georgia ("Subject Property").

The property is bounded by Deshon Estates to the west, by The Villas at Rogers Crossing to the north and Home Depot to the southeast. Located to the south is CRX Transportation Services.





**Subject Property** 

ıst 2, 2022 KJ 3



#### **Background:**

The applicant is requesting to rezone the 188.140 +/- acres of the subject property from M (Light Industrial) District and M-2 (Heavy Industrial) District to M (Light Industrial) District to allow the development of a three-building warehouse project. Subject Property consisting of three warehouse buildings totaling ±1,932,122 square feet, parking, and associated site improvements. The Applicant intends to rezone all parcels comprising the Subject Property to the M zoning district to create a uniform zoning for the development and allow the consolidation and replatting of the property in the future. In addition, the Applicant seeks to amend the conditions of zoning to better align with current design practices and to allow the Proposed Development. On May 20, 2022, staff was advised by DeKalb County GIS there was a subdivision of Parcel # 16 125 01 002. Parcel 16 125 01 002 have total of 50.61 AC and newly created parcel 16 125 01 155 total acreage 18.08 AC.



Two of the five total parcels that comprise the Subject Property were rezoned on November 24, 1981, then located in unincorporated DeKalb County, from R-100 (Single Family Residential) to M Light Industrial and M-2 Heavy Industrial zoning district pursuant to zoning ordinance Z-81143. Although the subject property was incorporated under the jurisdiction of the City of Stonecrest when it was incorporated, this did not eradicate the 1981 Rezoning conditions. Zoning conditions stay with the land.

Item VIII. a.



#### PLANNING COMMISSION

The 1981 Rezoning was subject to seventeen conditions, the following conditions are what the applicant is seeking to amend:

- 1. The height of any building located on the site shall not exceed 40 feet. (#7)
- 2. All buildings shall use earth tone colors the same being defined as colors which shall attempt to blend with the landscape and foliage located on property. (#10)
- **3.** The fronts of all buildings constructed on the property shall use some brick veneer, stone, wood, or a mixture of some of the same. (#11)
- **4.** Access to the site shall be limited to the Stone Mountain-Lithonia Road or Coffey Road and no streets shall be connected to any existing street or future street which runs, or is to run, through any adjacent residentially zoned property. This paragraph does not apply to Coffey Road. (#14)
- **5.** A cyclone fence of not less than 6 feet in height shall be placed on the North and West property lines of said property. (#17)

The applicant is proposing modern warehouse facilities that will exceed 40 feet in height (48 feet). In addition, tilt-up panel construction has become an industry standard for modem warehouse design and concrete block has become less widely used, as envisioned in the 1981 Rezoning conditions. Furthermore, the 1981 Rezoning conditions call for a cyclone fence along the property lines. The Applicant's site design will provide additional landscaped buffers in lieu of the cyclone fence. The applicant will be providing a minimum of a 150-feet of vegetated buffer (the 150-foot buffer will be composed of 75-feet undisturbed and 75-feet landscaped buffers) along the north and west property lines. In areas where the proposed grading will encroach into the 150' buffer the Applicant will replant with landscaping. Lastly, the 1981 Rezoning requires access to South Stone Mountain Lithonia Road and Coffee Road. The applicant is proposing to utilize Stonecrest Industrial Way areas. the Applicant now seeks to modify the above conditions to match the following wording:

- 7. The height of any building located on the site shall not exceed 50 feet.
- 10. All buildings shall use colors in general accordance with the concept elevations.
- 11. The fronts of any and all buildings constructed on the property will be of a tilt-up concrete panel construction with a color in accordance with the elevations referenced in condition.
- 14. Access to the site shall be limited to the Stonecrest Industrial Way or Coffey Road and no streets shall be connected to any existing street or future street which runs, or is to run, through any adjacent residentially zoned property. This paragraph does not apply to Coffey Road.
- 7. A 75-foot vegetated landscape strip shall be placed on the North and West property lines as generally depicted on the site plan, dated February 28, 2022.

The applicant is seeking the following Parking requests:

RZ-22-2002 Planning Commission, August 2, 2022



	4 00 - 000	
	1,007,900	
<b>BUILDING 1:</b>	SF	
DOCK DOORS	180	_
<b>AUTO PARKING</b>	503	
TRAILER		
PARKING	228	(FUTURE 120)
	456,840	
<b>BUILDING 2:</b>	SF	
DOCK DOORS	107	_
<b>AUTO PARKING</b>	386	
TRAILER		
PARKING	120	
	467,382	
<b>BUILDING 3:</b>	SF	
DOCK DOORS	94	_
<b>AUTO PARKING</b>	379	
TRAILER		
PARKING	99	
Total Auto Parking:	1268	

**Total Trailer** 

447 **(FUTURE 120)** Parking:

**Total Loading Docks: 381** 

**Required Parking (Warehouse)** 

Min. 1 space per 2,500 sf of Floor Area

Max. 1 space per 500 sf of Floor Area

	Floor Area	Min Parking Req.	Max. Parking
BUILDING 1	1,007,900	403.16	2015.8
<b>BUILDING 2</b>	456,840	182.74	913.68
BUILDING 3	467,382	186.95	934.76

**Required Loading (Warehouse)** 3 spaces up to 99,000 sf + 1 space per additional 10,000 sf

	Floor Area	Min Loadin Spaces	g
BUIL	DING	•	
1	1,007,9	00 93.79	
BUIL	DING		
2	456,840	38.68	
BUIL	DING		
3	467,382	2 39.74	

Article 6, Section 6.1.5- "One space for each 500 square feet of floor area"

RZ-22-2002

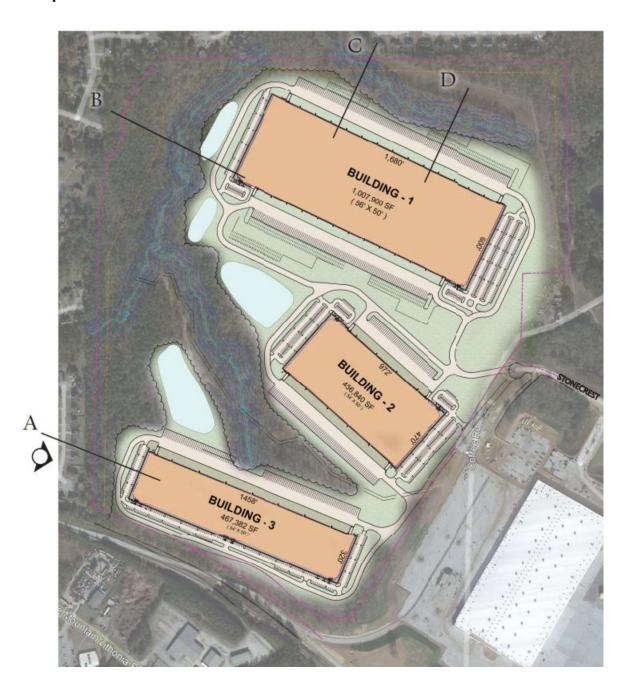
Planning Commission, August 2, 2022

ΚJ

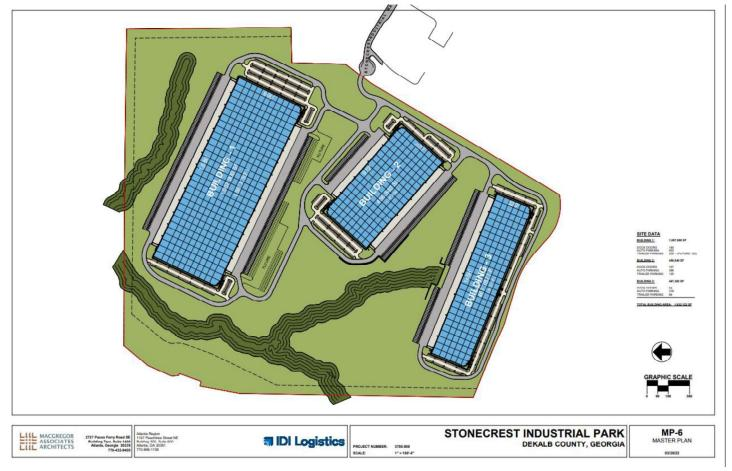
6



## **Conceptual Site Plan**







## **Public Participation**

Community Planning Information Meeting was on May 24, 2022. There were no surrounding property owner to speak in opposition of the rezoning petition.



## STANDARDS OF REZONING REVIEW

Section 7.3.4 of the Stonecrest Zoning Ordinance list eight factors to be considered in a technical review of a zoning case completed by the Community Development Department and Planning Commission. Each element is listed with staff analysis.

• Whether the proposed land use change will permit uses that are suitable in consideration of the use and development of adjacent and nearby property or properties.

As shown in the table below, the subject property is surrounded by industrial and residential development. \* *Please see the map below table* 

ADJACENT ZONING AND LAND USE		
	Zoning	Zoning Land Use
Adjacent: North	RSM(Residential Small Lot) District	Single-family (The Villas at Rogers Crossing)
Adjacent: East	M (Light Industrial) District	Industrial (Home Depot Flatbed Distribution)
Adjacent: South	M (Light Industrial) District	Industrial (CSX Transportation)
Adjacent: West	R-100 (Med Residential) District and RSM (Residential Small Lot) District	Residential (Deshong Estates Subdivision)



## Zoning Criteria, Analysis and Comments

Whether the proposed land use change will adversely affect the existing use or usability of adjacent or nearby property or properties.

The existing land use is Heavy Industrial and will not adversely affect the existing use or usability of adjacent of nearby property or properties. The current zoning of the property is the recommended zoning classification for the proposed land use and would be similar to adjacent property and properties.

Whether the proposed land use change will result in uses which will or could cause excessive or burdensome use of existing streets, transportation facilities, utilities, or schools.

There is one full-access point proposed on Stonecrest Industrial Way within the cul-du-sac, which it is planned to connect to Lithonia Industrial Boulevard. Lithonia Industrial Boulevard provides connection to the regional truck route Rock Chapel Road which is a Regional Thoroughfare and Regional Truck Route. The project is expected to generate a total of 2,012 daily new car trips and 1,036 daily new truck trips. The Transportation Impact Study does not recommend any roadway improvement conditions of approval.

Whether the amendment is consistent with the written policies in the comprehensive plan text and any applicable small areas studies.

The proposed use of a warehouse facility is in accordance with the written polices in the Stonecrest comprehensive plan. The land use designation for the subject properties is HIND, Heavy Industrial.

Whether there are potential impacts on property or properties in an adjoining governmental jurisdiction, in cases of proposed changes near county or municipal boundary lines.

On March 17, 2022, A DRI review of a proposal to construct 1,904,300 SF of industrial space on a 138.12 site on Stonecrest Industrial Way in the City of Stonecrest in Dekalb County. Currently the entire site is forested with significant stream and wetland areas. Three one-story industrial space buildings are proposed: Building 1 with 445,500 SF; Building 2 with 456,840 SF; and Building 3 with 1,002,000 SF. A total of 1,286 car parking spaces and 780 truck/trailer spaces are included. The local DRI review trigger is an application for a land disturbance permit. There will be one phase with build-out expected in 2024.

The site is currently entirely wooded. Additional retention of existing trees on the site would be desirable and in keeping with regional goals regarding carbon sequestration and climate change/heat island effect mitigation. The project can further support The Atlanta Region's Plan in general by incorporating other aspects of regional policy, including green infrastructure and/or low-impact design, e.g., pervious pavers, rain gardens, vegetated swales, etc., in parking areas and site driveways, and as part of any improvements to site frontages. Approximately 33

ΚJ



acres of the site are shown as not disturbed on the site plan. This includes site boundary buffer and stream buffer areas. There may be potential opportunities for linking these fragmented undeveloped areas with adjacent undeveloped or protected areas to ensure their maintenance and productive use.

• Whether there are other existing or changing conditions affecting the use and development of the affected land areas which support either approval or denial of the proposed land use change.

There are existing conditions affecting the use and development of the proposed warehouse facility as to why the applicant is seeking a rezoning to amend conditions Z-81143. The current zoning of the property (M) is a permitted zoning classification of warehouse and truck parking.

• Whether there will be an impact on historic buildings, sites, districts or archaeological resources resulting from the proposed change.

There are currently no historic buildings, sites, districts, or archaeological resources on the subject property, therefore there will be no impact on historic buildings.

#### STANDARDS OF REZONING REVIEW

Section 7.3.5 of the Stonecrest Zoning Ordinance list eight factors to be considered in a technical review of a zoning case completed by the Community Development Department and Planning Commission. Each element is listed with staff analysis.

 Whether the zoning proposal will permit a use that is suitable in view of the use and development of adjacent and nearby property or properties.

Yes. The Proposed Development will complement the existing industrial development in the area and will fully mitigate its impacts on the adjacent single family residential to the north and west. Additionally, the Applicant's request will not result in a different use than what is allowed under the current zoning, rather to seek a uniform zoning and to make technical changes to the current conditions to allow an updated design. Also, there is no proposed change in intensity beyond what is allowed under the current M-2 and M zoning districts. In addition, the Applicant is proposing enhanced buffers that are a minimum of 150 feet wide along the northern and western property lines to mitigate any impacts on the adjacent property. See attached as Exhibit 3, the concept sight-line sections illustrating the proposed buffers. As a result, the requested modification will have no bearing on the use and development of adjacent properties and will be a positive improvement in design over what the 1981 Rezoning allows.

• Whether the zoning proposal is in conformity with the policy and intent of the comprehensive plan.

The subject property is located within the Heavy Industrial character area of the Stonecrest Comprehensive Plan. The character area intends to lend to both industrial and single-family dwellings in unincorporated DeKalb

RZ-22-2002



County. The proposed zoning change and development of residential development would be in keeping with the policy and intent of the comp plan.

• Whether the property to be affected by the zoning proposal has a reasonable economic use as currently zoned.

The property is currently zoned M, which permits the development of a light industrial use such as warehousing. The property is also located in residential/industrial area where industrial uses are heavily present. The property does have reasonable economic use as currently zoned.

 Whether the zoning proposal will adversely affect the existing use or usability of adjacent or nearby property or properties.

The proposed zoning proposal is not anticipated to have a negative impact on the existing use or usability of adjacent or nearby properties. Staff believes the applicant has shown good faith by reaching out to staff several months in advance to discuss the proposed project and has conducted independent meetings with the surrounding community.

• Whether there are other existing or changing conditions affecting the use and development of the property, which gives supporting grounds for either approval or disapproval of the zoning proposal.

There are existing conditions affecting the use and development of the property, which give supporting grounds for either approval or disapproval of the zoning proposal. The current zoning is the same proposed zoning classification.

 Whether the zoning proposal will adversely affect historic buildings, sites, districts, or archaeological resources.

There are currently no historic buildings, sites, districts, or archaeological resources on the subject property.

• Whether the zoning proposal will result in a use that will or could cause excessive or burdensome use of existing streets, transportation facilities, utilities, or schools.

The zoning proposed would not cause excessive burdensome; however limited existing infrastructure in these areas will constrain the amount of additional growth that is possible. Transportation improvements are needed within these Developing Suburbs, but care should be taken not to spur unwanted growth. No EV charging stations are proposed; inclusion of some EV charging stations would be supportive of regional EV infrastructure development plans.

Whether the zoning proposal adversely impacts the environment or surrounding natural resources.

The zoning proposal will not adversely impact the environment or surrounding natural resources.



#### **STAFF RECOMMENDATION**

Staff recommends **APPROVAL/CONDITIONS** of RZ-22-002. The conditions are the following:

- 1. The applicant shall provide a minimum of 250 feet buffer of natural vegetation between the adjacent residential dwellings along the western and southern property line and 200 feet with 50 feet disturbed and replanted for the northern side (Rogers Lake Crossing) of the property line.
- 2. The applicant shall dedicate the conservation areas to the City of Stonecrest
- 3. The applicant shall supply at least 4 EV parking spaces
- 4. A 50 foot undisturbed, buffer shall be provided along the Western property line South of Lot 31 Block D of Deshong Estates to the Railroad Right-of-way, as shown on said site plan.
- 5. The applicant shall provide a landscape plan for the entrance off of Coffey Road or either Stone Mountain-Lithonia Road.
- 6. Any and all roadways, proposed streets, or industrial boulevards found within the site shall be grassed to the edge of the right-of-way, said right-of-way to be not less than 60 feet.
- 7. All surface water retention facilities shall be designed to 10% above requirements as set forth in the DeKalb County Code.
- 8. The height of any building shall not exceed 50 feet in height.
- 9. Rear yard loading and unloading shall be prohibited on all buildings constructed on property which is adjacent to Deshong Estates.
- 10. No building located on property adjacent to Deshong Estates shall have exposed concrete block.
- 11. All lighting on buildings located on property adjacent to any existing R-100 zoned property shall be focused and directed toward the building and away from said existing R-100 property.
- 12. Internal lit signs are prohibited on the property
- 13. No lights shall be located above the roofline of any building
- 14. All lights shall be of concealed source type so that the illumination therefrom shall be controlled in a particular direction away from Deshong Estates and Rogers Lake Crossing
- 15. Signs above the roofline are prohibited
- 16. Access to the site shall be limited to the Stonecrest Industrial Way or Coffey Road and no streets shall be connected to any existing street or future street which runs, or is to run, through any adjacent residentially zoned property. This paragraph does not apply to Coffey Road.
- 17. There shall be no discharge of any sewage or waste water into Swift Creek.
- 18. All truck access shall be through Stonecrest Industrial Way and not through Coffee Road or Rogers Lake Road.
- 19. All Truck traffic shall be limited to Lithonia Industrial Blvd, through Stonecrest Industrial Way.
- 20. A plat showing the connection of Stonecrest Industrial Way rights-of-way to the property line for the proposed road shall be provided.
- 21. Complete any missing sidewalks on Stonecrest Industrial Way to provide pedestrian access to sidewalk on Lithonia Industrial Blvd.
- 22. Applicant shall produce a Performance Bond compliant to the Stonecrest regulations. Amount will be set once the sidewalk calculations have been received.

RZ-22-2002

ΚJ

## STATE OF GEORGIA DEKALB COUNTY CITY OF STONECREST

<b>ORDINANCE</b>	NO.	-	

1	AN ORDINANCE BY THE MAYOR AND CITY COUNCIL OF THE CITY OF
2	STONECRET TO AMEND THE OFFICIAL ZONING MAP OF CITY OF STONECREST,
3	GEORGIA BY REZONING CERTAIN PARCELS LOCATED AT 2300, 2330, 2368 AND
4	2376 SOUTH STONE MOUNTAIN LITHONIA ROAD AND 1801 COFFEE ROAD IN
5	DISTRICT 1 FROM M(LIGHT INDUSTRIAL/M-2(HEAVY INDUSTRIAL) TO
6	M(LIGHT INDUSTRIAL); TO PROVIDE SEVERABILITY; TO PROVIDE A PENALTY;
7	TO PROVIDE FOR REPEAL OF CONFLICTING ORDINANCES; TO PROVIDE FOR
8	AN ADOPTION AND EFFECTIVE DATE; AND TO PROVIDE FOR OTHER LAWFUL
9	PUPOSES.
10	WHEREAS, the governing body of the City of Stonecrest ("City") is the Mayor and
11 12	City Council thereof; and
13 14 15	WHEREAS, Article IX, Section II, Paragraph IV of the 1983 Constitution of the State of
16 17	Georgia authorizes the City to adopt plans and exercise the power of zoning; and
18	WHEREAS, the governing authority of the City is authorized by O.C.G.A. § 36-35-3 to
19 20	adopt ordinances relating to its property, affairs, and local government; and
21 22	WHEREAS, the governing authority of the City has considered one or more of the criteria
23	of a rezoning request, provided in Section Sec. 7.3.1. Division 3 Zoning And Comprehensive
24	Plan Amendments and Procedures of Article VII ("Administration") in Chapter 27 ("Zoning") of
25	the Code of Ordinances, City of Stonecrest, Georgia; and

26 27	WHEREAS, the Mayor and City Council desire to amend Official Zoning Map,
28	City of Stonecrest, Georgia, by rezoning certain properties located at 2300, 2330, 2368 And 2376
29	South Stone Mountain Lithonia Road And 1801 Coffee Road In District 1; and
30	WHEREAS, the governing authority of the City desires to rezone the following parcels of
31	real property 1Parcels 16-125-01-002, 16-125-01-153, 16-124-01- 003, 16-132-01-019, and 16-
32	132-01-001 in District 1; and
33	WHEREAS, from time-to-time rezoning may be proposed for public necessity,
34 35	general welfare, or sound zoning practice that justify such action; and
36 37	WHEREAS, the City at its incorporation adopted the DeKalb County zoning map which
38 39	rezoned the two of the five total parcels that comprise the subject property from M(Light
40	Industrial/M-2(Heavy Industrial) To M(Light Industrial) zoning district pursuant to zoning
41	ordinance Z-81143 in November 24, 1981 when the subject parcels were then located in
42	unincorporated DeKalb County, Georgia; and
43	WHEREAS, the November 24, 1981 zoning ordinance Z-81143 had seventeen conditions
44 45	(17) which prevents owner of subject property to develop a three-building warehouse therein that
46 47 48	would create a uniform zoning for the development in the area, to allow the consolidation and
49 50	replating of the subject property in the future, and amend the conditions of zoning to better align
51 52	with current design practices for the proposed development; and
53 54	WHEREAS, the City desires the owner of subject property to update the legal description
55 56	of the subject property and have it properly recorded with the DeKalb Superior Court to comply
57 58	with the zoning requirements for a three-building warehouse on the subject property; and
59 60	WHEREAS, the City desires to change the subject properties from M (Light Industrial)

development of a three-building warehouse that will complement the existing industrial
development in the area and will fully mitigate its impacts on the adjacent single family residential
to the north and west of the subject properties after the owner of the subject properties meets its
obligations to update the legal description of its subject properties; and
WHEREAS, the City's Planning Commission recommends approved
based on the City Staff Report and said report is hereby incorporated by reference herein; and
WHEREAS, a public hearing pursuant to the provisions of the Zoning Procedures Act ha
been properly held prior to the adoption of this Ordinance; and
WHEREAS, the health, safety, and welfare of the citizens of the City will be positively
impacted by the adoption of this Ordinance.
BE IT AND IT IS HEREBY ORDAINED BY THE MAYOR AND CITY COUNCIL
OF THE CITY OF STONECREST, GEORGIA, and by the authority thereof:
Section 1. The parcels of real property found in Exhibit "A" are hereby rezoned to the
Section 1. The parcels of real property found in Exhibit "A" are hereby rezoned to the zoning designation M(Light Industrial) from M(Light Industrial/M-2(Heavy Industrial) as said
zoning designation M(Light Industrial) from M(Light Industrial/M-2(Heavy Industrial) as said
zoning designation M(Light Industrial) from M(Light Industrial/M-2(Heavy Industrial) as said designation is described in Chapter 27 ("Zoning") of the Code of Ordinances, City of Stonecrest
zoning designation M(Light Industrial) from M(Light Industrial/M-2(Heavy Industrial) as said designation is described in Chapter 27 ("Zoning") of the Code of Ordinances, City of Stonecrest Georgia.

approved by the City's Mayor and Council as soon as reasonably possible following adoption of

this Ordinance, along with an editorial note on the official City of Stonecrest Zoning Map specifying the parcels affected by this Ordinance and the date of adoption of this Ordinance.

Section 3. The Code of Ordinances of the City of Stonecrest, Georgia is hereby amended by replacing the portion of the Official Zoning Map, City of Stonecrest, Georgia, Parcels 16-125-01-002, 16-125-01-153, 16-124-01-003, 16-132-01-019, and 16-132-01-001 in District 1 as depicted in Exhibit A attached hereto and made part by reference, and adopting the provisions set forth in Exhibit A attached hereto and made a part by reference. That the rezoned properties are located at 2300, 2330, 2368 And 2376 South Stone Mountain Lithonia Road And 1801 Coffee Road In District 1.

<u>Section 4.</u> That the rezoning of the subject properties is in alignment with the comprehensive plan and it does not require an amendment.

<u>Section 5.</u> The preamble of this Ordinance shall be considered to be and is hereby incorporated by reference as if fully set out herein.

Section 6. (a) It is hereby declared to be the intention of the Mayor and Council that all sections, paragraphs, sentences, clauses, and phrases of this Ordinance are or were, upon their enactment, believed by the Mayor and Council to be fully valid, enforceable and constitutional.

(b) It is hereby declared to be the intention of the Mayor and Council that, to the greatest extent allowed by law, each and every section, paragraph, sentence, clause or phrase of this Ordinance is severable from every other section, paragraph, sentence, clause or phrase of this Ordinance. It is hereby further declared to be the intention of the Mayor and Council that, to the greatest extent allowed by law, no section, paragraph, sentence, clause, or phrase of this Ordinance is mutually dependent upon any other section, paragraph, sentence, clause, or phrase of this Ordinance.

(c) In the event that any phrase, clause, sentence, paragraph, or section of this Ordinance shall, for

ORDAINED this day of , 2022.
Stonecrest, Georgia.
provisions of this Ordinance shall become and be made part of the Code of Ordinances, City of
Section 10. It is the intention of the governing body, and it is hereby ordained that the
State of Georgia and the City of Stonecrest.
Section 9. The Ordinance shall be codified in a manner consistent with the laws of the
expressly repealed.
Section 8. All ordinances and parts of ordinances in conflict herewith are hereby
correct any scrivener's errors found in this Ordinance, including its exhibits, as enacted.
Section 7. The City Clerk, with the concurrence of the City Attorney, is authorized to
effect.
sections of the Ordinance shall remain valid, constitutional, enforceable, and of full force and
the greatest extent allowed by law, all remaining phrases, clauses, sentences, paragraphs and
of the remaining phrases, clauses, sentences, paragraphs or section of the Ordinance and that, to
greatest extent allowed by law, not render invalid, unconstitutional or otherwise unenforceable any
Mayor and Council that such invalidity, unconstitutionality or unenforceability shall, to the
valid judgment or decree of any court of competent jurisdiction, it is the express intent of the
any reason whatsoever, be declared invalid, unconstitutional, or otherwise unenforceable by the

[SIGNATURES TO FOLLOW]

	CITY OF STONECREST, GEORGIA	
	George Turner, Mayor Pro Tem	
ATTEST:		
City Clerk		
APPROVED AS TO FORM:		
City Attorney		

# EXHIBIT A (SEE ATTACHED)

Item VIII. a.



## PLANNING COMMISSION

## Planning Commission August 2, 2022 / Mayor and City Council Meeting August 22, 2022

#### **GENERAL INFORMATION**

**Petition Number:** RZ-22-002

**Applicant:** Nick Faber, IDI Logistics

Owner: James W. Kelly, Jr. and Daniel H. Kelly

**Project Location:** 2300, 2330, 2368 and 2376 South Stone Mountain Lithonia Rd and 1801

Coffee Rd.

Parcels: 16-125-01-002, 16-125-01-153, 16-124-01-003, 16-132-01-019, and 16-

132-01-001).

**District:** District 1

**Acreage:** 188.140 +/- acres

**Existing Zoning:** M (Light Industrial) / M-2 (Heavy Industrial)

**Proposed Zoning:** M (Light Industrial)

**Comprehensive Plan Community:** 

**Area Designation** 

HIND (Heavy Industrial)

**Proposed Development/Request:** The applicant is requesting to rezone the subject properties from M and

M-2 for the development of three warehouse building

Staff Recommendations: Approval/Conditional

**Planning Commission** Recommended Approval with Conditions


City Council Deferred back to Planning Commission for due to incorrect legal ad,

property deed and survey

ΚJ



## **Zoning Map**



**Zoning Case: RZ-22-002** 

Address: 2300, 2330, 2368, 2376 South Stone Mountain Lithonia Rd and 1801 Coffee Rd.

Current Zoning: M (Light Industrial) and M-2 (Heavy Industrial)

**Proposed Zoning: M (Light Industrial)** 



**Subject Property** 



# PLANNING COMMISSION <u>Aerial Map</u>



## **PROJECT OVERVIEW**

#### Location

The subject properties are located at 2300, 2330, 2368, 2376 South Stone Mountain Lithonia Road and 1801 Coffee Road (Parcel IDs: 16-125-01-002, 16-125-01-153, 16-124-01-003, 16-132-01-019, and 16-132-01-001). The Subject Property consists of a  $\pm 188.140$ -acre assemblage off five parcels located in Land Lots 124, 125 and 132, 16th District, City of Stonecrest, DeKalb County, Georgia ("Subject Property").

The property is bounded by Deshon Estates to the west, by The Villas at Rogers Crossing to the north and Home Depot to the southeast. Located to the south is CRX Transportation Services.





**Subject Property** 

ıst 2, 2022 KJ 3



#### **Background:**

The applicant is requesting to rezone the  $188.140 \pm -$  acres of the subject property from M (Light Industrial) District and M-2 (Heavy Industrial) District to M (Light Industrial) District to allow the development of a three-building warehouse project. Subject Property consisting of three warehouse buildings totaling  $\pm 1,932,122$  square feet, parking, and associated site improvements. The Applicant intends to rezone all parcels comprising the Subject Property to the M zoning district to create a uniform zoning for the development and allow the consolidation and replatting of the property in the future. In addition, the Applicant seeks to amend the conditions of zoning to better align with current design practices and to allow the Proposed Development. On May 20, 2022, staff was advised by DeKalb County GIS there was a subdivision of Parcel # 16 125 01 002. Parcel 16 125 01 002 have total of 50.61 AC and newly created parcel 16 125 01 155 total acreage 18.08 AC.



Two of the five total parcels that comprise the Subject Property were rezoned on November 24, 1981, then located in unincorporated DeKalb County, from R-100 (Single Family Residential) to M Light Industrial and M-2 Heavy Industrial zoning district pursuant to zoning ordinance Z-81143. Although the subject property was incorporated under the jurisdiction of the City of Stonecrest when it was incorporated, this did not eradicate the 1981 Rezoning conditions. Zoning conditions stay with the land.

Item VIII. a.



#### PLANNING COMMISSION

The 1981 Rezoning was subject to seventeen conditions, the following conditions are what the applicant is seeking to amend:

- 1. The height of any building located on the site shall not exceed 40 feet. (#7)
- 2. All buildings shall use earth tone colors the same being defined as colors which shall attempt to blend with the landscape and foliage located on property. (#10)
- 3. The fronts of all buildings constructed on the property shall use some brick veneer, stone, wood, or a mixture of some of the same. (#11)
- 4. Access to the site shall be limited to the Stone Mountain-Lithonia Road or Coffey Road and no streets shall be connected to any existing street or future street which runs, or is to run, through any adjacent residentially zoned property. This paragraph does not apply to Coffey Road. (#14)
- 5. A cyclone fence of not less than 6 feet in height shall be placed on the North and West property lines of said property. (#17)

The applicant is proposing modern warehouse facilities that will exceed 40 feet in height (48 feet). In addition, tilt-up panel construction has become an industry standard for modem warehouse design and concrete block has become less widely used, as envisioned in the 1981 Rezoning conditions. Furthermore, the 1981 Rezoning conditions call for a cyclone fence along the property lines. The Applicant's site design will provide additional landscaped buffers in lieu of the cyclone fence. The applicant will be providing a minimum of a 150-feet of vegetated buffer (the 150-foot buffer will be composed of 75-feet undisturbed and 75-feet landscaped buffers) along the north and west property lines. In areas where the proposed grading will encroach into the 150' buffer the Applicant will replant with landscaping. Lastly, the 1981 Rezoning requires access to South Stone Mountain Lithonia Road and Coffee Road. The applicant is proposing to utilize Stonecrest Industrial Way areas, the Applicant now seeks to modify the above conditions to match the following wording:

- 7. The height of any building located on the site shall not exceed 50 feet.
- 10. All buildings shall use colors in general accordance with the concept elevations.
- 11. The fronts of any and all buildings constructed on the property will be of a tilt-up concrete panel construction with a color in accordance with the elevations referenced in condition.
- 14. Access to the site shall be limited to the Stonecrest Industrial Way or Coffey Road and no streets shall be connected to any existing street or future street which runs, or is to run, through any adjacent residentially zoned property. This paragraph does not apply to Coffey Road.
- 7. A 75-foot vegetated landscape strip shall be placed on the North and West property lines as generally depicted on the site plan, dated February 28, 2022.

The applicant is seeking the following Parking requests: RZ-22-2002

Planning Commission, August 2, 2022



	1,007,900	
<b>BUILDING 1:</b>	SF	
DOCK DOORS	180	_
<b>AUTO PARKING</b>	503	
TRAILER		
PARKING	228	(FUTURE 120)
	456.040	
	456,840	
<b>BUILDING 2:</b>	SF	
DOCK DOORS	107	
<b>AUTO PARKING</b>	386	
TRAILER		
PARKING	120	
	465 202	
	467,382	
BUILDING 3:	SF	_
DOCK DOORS	94	
<b>AUTO PARKING</b>	379	
TRAILER		
PARKING	99	

**Total Auto Parking:** 

1268

**Total Trailer** 

Parking: 447

**Total Loading Docks: 381** 

**Required Parking (Warehouse)** 

Min. 1 space per 2,500 sf of Floor Area Max. 1 space per 500 sf of Floor Area

	Floor Area	Min Parking Req.	Max. Parking
BUILDING 1	1,007,900	403.16	2015.8
<b>BUILDING 2</b>	456,840	182.74	913.68
<b>BUILDING 3</b>	467,382	186.95	934.76

Required Loading (Warehouse) 3 spaces up to 99,000 sf + 1 space per additional 10,000 sf

	Floor	Min Loading
BUILDING	Area	Spaces
1 BUILDING	1,007,900	93.79
2	456,840	38.68
BUILDING 3	467,382	39.74

Article 6, Section 6.1.5- "One space for each 500 square feet of floor area"

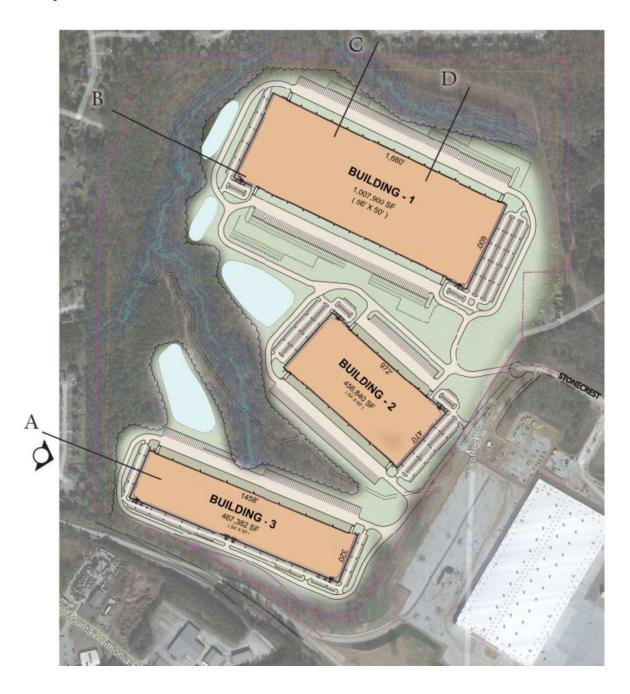
RZ-22-2002

Planning Commission, August 2, 2022

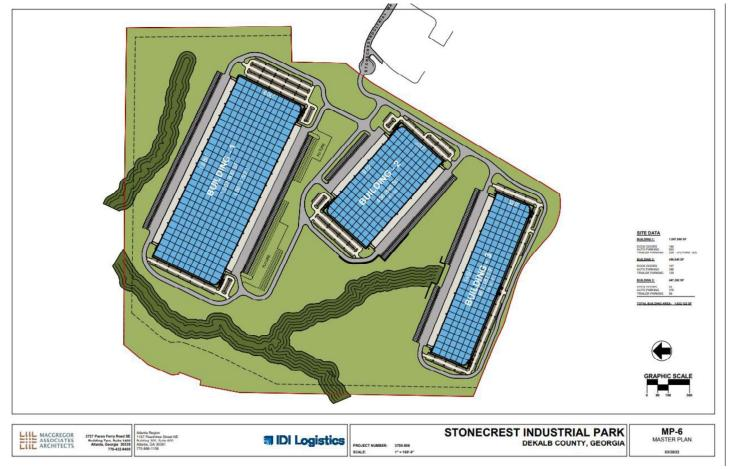
**(FUTURE 120)** 



## **Conceptual Site Plan**







### **Public Participation**

Community Planning Information Meeting was on May 24, 2022. There were no surrounding property owner to speak in opposition of the rezoning petition.



#### STANDARDS OF REZONING REVIEW

Section 7.3.4 of the Stonecrest Zoning Ordinance list eight factors to be considered in a technical review of a zoning case completed by the Community Development Department and Planning Commission. Each element is listed with staff analysis.

• Whether the proposed land use change will permit uses that are suitable in consideration of the use and development of adjacent and nearby property or properties.

As shown in the table below, the subject property is surrounded by industrial and residential development. \* *Please see the map below table* 

ADJACENT ZONING AND LAND USE		
	Zoning	Zoning Land Use
Adjacent: North	RSM(Residential Small Lot) District	Single-family (The Villas at Rogers Crossing)
Adjacent: East	M (Light Industrial) District	Industrial (Home Depot Flatbed Distribution)
Adjacent: South	M (Light Industrial) District	Industrial (CSX Transportation)
Adjacent: West	R-100 (Med Residential) District and RSM (Residential Small Lot) District	Residential (Deshong Estates Subdivision)



#### Zoning Criteria, Analysis and Comments

 Whether the proposed land use change will adversely affect the existing use or usability of adjacent or nearby property or properties.

The existing land use is Heavy Industrial and will not adversely affect the existing use or usability of adjacent of nearby property or properties. The current zoning of the property is the recommended zoning classification for the proposed land use and would be similar to adjacent property and properties.

• Whether the proposed land use change will result in uses which will or could cause excessive or burdensome use of existing streets, transportation facilities, utilities, or schools.

There is one full-access point proposed on Stonecrest Industrial Way within the cul-du-sac, which it is planned to connect to Lithonia Industrial Boulevard. Lithonia Industrial Boulevard provides connection to the regional truck route Rock Chapel Road which is a Regional Thoroughfare and Regional Truck Route. The project is expected to generate a total of 2,012 daily new car trips and 1,036 daily new truck trips. The Transportation Impact Study does not recommend any roadway improvement conditions of approval.

• Whether the amendment is consistent with the written policies in the comprehensive plan text and any applicable small areas studies.

The proposed use of a warehouse facility is in accordance with the written polices in the Stonecrest comprehensive plan. The land use designation for the subject properties is HIND, Heavy Industrial.

• Whether there are potential impacts on property or properties in an adjoining governmental jurisdiction, in cases of proposed changes near county or municipal boundary lines.

On March 17, 2022, A DRI review of a proposal to construct 1,904,300 SF of industrial space on a 138.12 site on Stonecrest Industrial Way in the City of Stonecrest in Dekalb County. Currently the entire site is forested with significant stream and wetland areas. Three one-story industrial space buildings are proposed: Building 1 with 445,500 SF; Building 2 with 456,840 SF; and Building 3 with 1,002,000 SF. A total of 1,286 car parking spaces and 780 truck/trailer spaces are included. The local DRI review trigger is an application for a land disturbance permit. There will be one phase with build-out expected in 2024.

The site is currently entirely wooded. Additional retention of existing trees on the site would be desirable and in keeping with regional goals regarding carbon sequestration and climate change/heat island effect mitigation. The project can further support The Atlanta Region's Plan in general by incorporating other aspects of regional policy, including green infrastructure and/or low-impact design, e.g., pervious pavers, rain gardens, vegetated swales, etc., in parking areas and site driveways, and as part of any improvements to site frontages. Approximately 33



acres of the site are shown as not disturbed on the site plan. This includes site boundary buffer and stream buffer areas. There may be potential opportunities for linking these fragmented undeveloped areas with adjacent undeveloped or protected areas to ensure their maintenance and productive use.

• Whether there are other existing or changing conditions affecting the use and development of the affected land areas which support either approval or denial of the proposed land use change.

There are existing conditions affecting the use and development of the proposed warehouse facility as to why the applicant is seeking a rezoning to amend conditions Z-81143. The current zoning of the property (M) is a permitted zoning classification of warehouse and truck parking.

• Whether there will be an impact on historic buildings, sites, districts or archaeological resources resulting from the proposed change.

There are currently no historic buildings, sites, districts, or archaeological resources on the subject property, therefore there will be no impact on historic buildings.

#### STANDARDS OF REZONING REVIEW

Section 7.3.5 of the Stonecrest Zoning Ordinance list eight factors to be considered in a technical review of a zoning case completed by the Community Development Department and Planning Commission. Each element is listed with staff analysis.

• Whether the zoning proposal will permit a use that is suitable in view of the use and development of adjacent and nearby property or properties.

Yes. The Proposed Development will complement the existing industrial development in the area and will fully mitigate its impacts on the adjacent single family residential to the north and west. Additionally, the Applicant's request will not result in a different use than what is allowed under the current zoning, rather to seek a uniform zoning and to make technical changes to the current conditions to allow an updated design. Also, there is no proposed change in intensity beyond what is allowed under the current M-2 and M zoning districts. In addition, the Applicant is proposing enhanced buffers that are a minimum of 150 feet wide along the northern and western property lines to mitigate any impacts on the adjacent property. See attached as Exhibit 3, the concept sight-line sections illustrating the proposed buffers. As a result, the requested modification will have no bearing on the use and development of adjacent properties and will be a positive improvement in design over what the 1981 Rezoning allows.

• Whether the zoning proposal is in conformity with the policy and intent of the comprehensive plan.

The subject property is located within the Heavy Industrial character area of the Stonecrest Comprehensive Plan. The character area intends to lend to both industrial and single-family dwellings in unincorporated DeKalb

RZ-22-2002

Planning Commission, August 2, 2022



County. The proposed zoning change and development of residential development would be in keeping with the policy and intent of the comp plan.

• Whether the property to be affected by the zoning proposal has a reasonable economic use as currently zoned.

The property is currently zoned M, which permits the development of a light industrial use such as warehousing. The property is also located in residential/industrial area where industrial uses are heavily present. The property does have reasonable economic use as currently zoned.

 Whether the zoning proposal will adversely affect the existing use or usability of adjacent or nearby property or properties.

The proposed zoning proposal is not anticipated to have a negative impact on the existing use or usability of adjacent or nearby properties. Staff believes the applicant has shown good faith by reaching out to staff several months in advance to discuss the proposed project and has conducted independent meetings with the surrounding community.

• Whether there are other existing or changing conditions affecting the use and development of the property, which gives supporting grounds for either approval or disapproval of the zoning proposal.

There are existing conditions affecting the use and development of the property, which give supporting grounds for either approval or disapproval of the zoning proposal. The current zoning is the same proposed zoning classification.

 Whether the zoning proposal will adversely affect historic buildings, sites, districts, or archaeological resources.

There are currently no historic buildings, sites, districts, or archaeological resources on the subject property.

• Whether the zoning proposal will result in a use that will or could cause excessive or burdensome use of existing streets, transportation facilities, utilities, or schools.

The zoning proposed would not cause excessive burdensome; however limited existing infrastructure in these areas will constrain the amount of additional growth that is possible. Transportation improvements are needed within these Developing Suburbs, but care should be taken not to spur unwanted growth. No EV charging stations are proposed; inclusion of some EV charging stations would be supportive of regional EV infrastructure development plans.

Whether the zoning proposal adversely impacts the environment or surrounding natural resources.

The zoning proposal will not adversely impact the environment or surrounding natural resources.



#### **STAFF RECOMMENDATION**

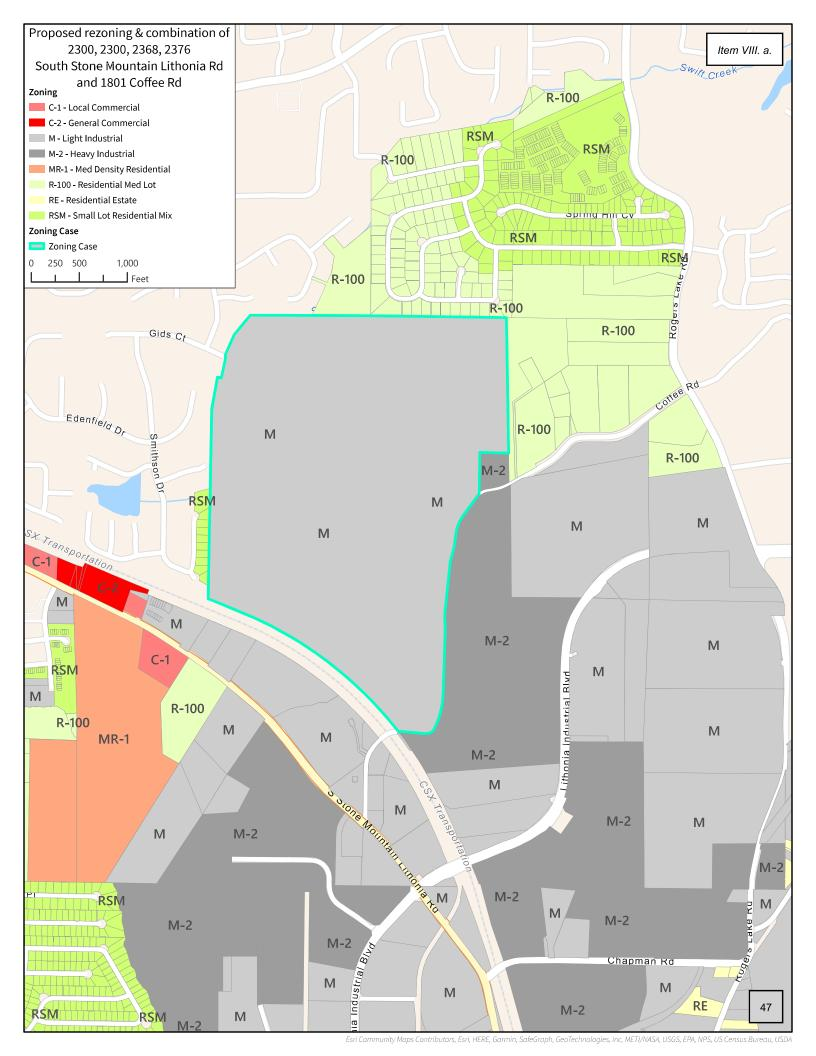
Staff recommends **APPROVAL/CONDITIONS** of RZ-22-002. The conditions are the following:

- 1. The applicant shall provide a minimum of 250 feet buffer of natural vegetation between the adjacent residential dwellings along the western and southern property line and 200 feet with 50 feet disturbed and replanted for the northern side (Rogers Lake Crossing) of the property line.
- 2. The applicant shall dedicate the conservation areas to the City of Stonecrest
- 3. The applicant shall supply at least 4 EV parking spaces
- 4. A 50 foot undisturbed, buffer shall be provided along the Western property line South of Lot 31 Block D of Deshong Estates to the Railroad Right-of-way, as shown on said site plan.
- 5. The applicant shall provide a landscape plan for the entrance off of Coffey Road or either Stone Mountain-Lithonia Road.
- 6. Any and all roadways, proposed streets, or industrial boulevards found within the site shall be grassed to the edge of the right-of-way, said right-of-way to be not less than 60 feet.
- 7. All surface water retention facilities shall be designed to 10% above requirements as set forth in the DeKalb County Code.
- 8. The height of any building shall not exceed 50 feet in height.
- 9. Rear yard loading and unloading shall be prohibited on all buildings constructed on property which is adjacent to Deshong Estates.
- 10. No building located on property adjacent to Deshong Estates shall have exposed concrete block.
- 11. All lighting on buildings located on property adjacent to any existing R-100 zoned property shall be focused and directed toward the building and away from said existing R-100 property.
- 12. Internal lit signs are prohibited on the property
- 13. No lights shall be located above the roofline of any building
- 14. All lights shall be of concealed source type so that the illumination therefrom shall be controlled in a particular direction away from Deshong Estates and Rogers Lake Crossing
- 15. Signs above the roofline are prohibited
- 16. Access to the site shall be limited to the Stonecrest Industrial Way or Coffey Road and no streets shall be connected to any existing street or future street which runs, or is to run, through any adjacent residentially zoned property. This paragraph does not apply to Coffey Road.
- 17. There shall be no discharge of any sewage or waste water into Swift Creek.
- 18. All truck access shall be through Stonecrest Industrial Way and not through Coffee Road or Rogers Lake Road.
- 19. All Truck traffic shall be limited to Lithonia Industrial Blvd, through Stonecrest Industrial Way.
- 20. A plat showing the connection of Stonecrest Industrial Way rights-of-way to the property line for the proposed road shall be provided.
- 21. Complete any missing sidewalks on Stonecrest Industrial Way to provide pedestrian access to sidewalk on Lithonia Industrial Blvd.
- 22. Applicant shall produce a Performance Bond compliant to the Stonecrest regulations. Amount will be set once the sidewalk calculations have been received.

RZ-22-2002

Planning Commission, August 2, 2022

# EXHIBIT B (SEE ATTACHED)



Item VIII. a.



## REGIONAL REVIEW FINDING

Atlanta Regional Commission • 229 Peachtree Street NE | Suite 100 | Atlanta, Georgia 30303 • ph: 404.463.3100 fax: 404.463.3205 • atlantaregional.org

**DATE:** April 13, 2022

TO: Mayor Pro Tem George Turner, City of Stonecrest ATTN TO: Keedra Jackson, Senior Planner, City of Stonecrest

FROM: Mike Alexander, Director, ARC Center for Livable Communities

**RE:** Development of Regional Impact (DRI) Review

ARC has completed a regional review of the below DRI. ARC reviewed the DRI's relationship to regional plans, goals and policies, and impacts it may have on the activities, plans, goals and policies of other local jurisdictions as well as state, federal and other agencies. This final report does not address whether the DRI is or is not in the best interest of the host local government.

Name of Proposal: Stonecrest Logistics Center DRI 3584

**Submitting Local Government**: City of Stonecrest

<u>Date Opened</u>: March 17, 2022 <u>Date Closed</u>: April 13, 2022

<u>Description</u>: A DRI Review of a proposal to construct 1,904,300 SF of industrial space on a 138.12 site on Stonecrest Industrial Way in the City of Stonecrest in Dekalb County. Currently the entire site is forested with significant stream and wetland areas. Three one-story industrial space buildings are proposed: Building 1 with 445,500 SF; Building 2 with 456,840 SF; and Building 3 with 1,002,000 SF. A total of 1,286 car parking spaces and 780 truck/trailer spaces are included. The local DRI review trigger is an application for a land disturbance permit. There will be one phase with build-out expected in 2024.

\_\_\_\_\_

#### Comments:

#### Key Comments

The project is not aligned with the applicable Developing Suburbs growth policy recommendations which state: "There is a need in these areas for additional preservation of critical environmental locations and resources, as well as agricultural and forest uses." It could be better aligned through retention of additional wooded area within the site and officially dedicating the proposed undisturbed areas as open space.

The project is expected to generate approximately 2,012 daily new car trips and 1,036 daily new truck trips. Opportunities to utilize multi-modal strategies are limited by the site's warehouse use and location; an internal sidewalk network will connect to the external sidewalk system for general pedestrian access and for connectivity to MARTA bus stops within walking/shuttle distance.

A blue line stream, Swift Creek, and its tributaries run through the property. Plans show a portion of the truck staging area for proposed Building Three intruding over the buffers at the headwaters of the south central unnamed tributary of Swift Creek. The truck staging area, as well as any associated mass grading, that intrudes into buffers may require a variance from the City and the State.

The project will affect regulated wetlands on the site. The applicant has stated that an Army Corp NWP 39 will be obtained and mitigation bank credit will be purchased to offset the impacts.

Incorporation of green stormwater and heat island mitigation approaches for the roughly 1,286 car parking spaces and 1,149 truck loading/trailer drop spaces proposed would be supportive of regional environmental policies.

No EV charging stations are proposed; inclusion of some EV charging stations would be supportive of regional EV infrastructure development plans.

#### **General Comments**

According to the ARC Unified Growth Policy Map (UGPM), part of The Atlanta Region's Plan, the site of this DRI is designated as Developing Suburbs. The Plan's Regional Development Guide (RDG) details general information and policy recommendations for Developing Suburbs which are provided at the end of these comments.

#### **Transportation and Mobility Comments**

ARC's Transportation Access and Mobility Group comments are attached.

Comments note that the project will be served by Lithonia Industrial Boulevard which directly connects with Rock Chapel Road/SR 124 which is a Regional Thoroughfare and Regional Truck Route.

The project is expected to generate a total of 2,012 daily new car trips and 1,036 daily new truck trips. The Transportation Impact Study does not recommend any roadway improvement conditions of approval.

Opportunities to utilize multi-modal strategies are limited by the site's warehouse use and location. An internal sidewalk network will connect to the external sidewalk system for general pedestrian access and for connectivity to MARTA bus stops within walking/shuttle distance. MARTA comments noted that the actual walking distance from the building entrances to the closest MARTA bus stops may be a little more than a mile.

Care should be taken to ensure that the constructed development provides an interconnected, functional, clearly marked and comfortable pedestrian experience on all driveways, paths, entrances, and parking areas. To the maximum extent possible, new driveways and intersection corners where pedestrians will cross should be constructed with minimal curb radii to reduce speeds of turning vehicles and decrease crossing distances for pedestrians.

#### **ARC Natural Resources Comments**

ARC's Natural Resources Group comments are attached.

Both the site plan and the USGS coverage for the project area show a blue line stream, Swift Creek running in the northwest portion of the project property. The site plan also shows two unnamed tributaries to Swift Creek in the south central and northern portions of the property. The City's 50-foot stream buffer and 75-foot impervious setback, as well as the State 25-foot Sediment and Erosion Control buffer, are shown along all streams on the plans.

The plans show a portion of the truck staging area for the proposed Building Three intruding over the buffers at the headwaters of the south central unnamed tributary. A sewer easement is also shown crossing this tributary but there is no indication as to whether it is existing or proposed. The truck staging area, as well as any associated mass grading, may require a variance from the City and the State. If proposed, the sewer easement shown may also require variances from the City and State. Any unmapped streams on the property may also be subject to the City and State buffers. Any unmapped waters of the state will also be subject to the State 25–foot Sediment and Erosion Control buffer.

#### **Other Environment Comments**

The site is currently entirely wooded. Additional retention of existing trees on the site would be desirable and in keeping with regional goals regarding carbon sequestration and climate change/heat island effect mitigation.

The project can further support The Atlanta Region's Plan in general by incorporating other aspects of regional policy, including green infrastructure and/or low-impact design, e.g., pervious pavers, rain gardens, vegetated swales, etc., in parking areas and site driveways, and as part of any improvements to site frontages.

Approximately 33 acres of the site are shown as not disturbed on the site plan. This includes site boundary buffer and stream buffer areas. There may be potential opportunities for linking these fragmented undeveloped areas with adjacent undeveloped or protected areas to ensure their maintenance and productive use.

No EV charging stations are proposed; inclusion of some EV charging stations would be supportive of regional EV infrastructure development plans.

#### **Unified Growth Policy: Developing Suburbs**

Developing Suburbs are areas in the region where suburban development has occurred, and the conventional development pattern is present but not set. These areas are characterized by residential development with pockets of commercial and industrial development. These areas represent the extent of

the urban service area. There is a need in these areas for additional preservation of critical environmental locations and resources, as well as agricultural and forest uses. Limited existing infrastructure in these areas will constrain the amount of additional growth that is possible. Transportation improvements are needed within these Developing Suburbs, but care should be taken not to spur unwanted growth.

While the intensity and use of the proposed project are in keeping with the City of Stonecrest's industrial land use and zoning designations for the parcel, the project is not aligned with The Atlanta Region's Plan's recommendations for Developing Suburbs. The project could be made more responsive to the regional Developing Suburbs goals and policies by retaining as much existing wooded area as possible, officially dedicating conservation areas, and employing green infrastructure in the large surface parking areas. City of Stonecrest leadership and staff, along with the applicant team, should collaborate closely to ensure absolute maximum sensitivity to nearby local governments, neighborhoods, land uses and natural resources.

#### THE FOLLOWING LOCAL GOVERNMENTS AND AGENCIES RECEIVED NOTICE OF THIS REVIEW:

ATLANTA REGIONAL COMMISSION GEORGIA DEPARTMENT OF TRANSPORTATION GEORGIA ENVIRONMENTAL FINANCE AUTHORITY **DEKALB COUNTY** 

**GWINNETT COUNTY** 

GEORGIA DEPARTMENT OF NATURAL RESOURCE GEORGIA REGIONAL TRANSPORTATION AUTHORITY GEORGIA CONSERVANCY **MARTA** 

**ROCKDALE COUNTY** 

GEORGIA DEPARTMENT OF COMMUNITY AFFAIRS GEORGIA SOIL AND WATER CONSERVATION COMMISSION CITY OF STONECREST CITY OF LITHONIA CITY OF LITHONIA

If you have any questions regarding this review, please contact Donald Shockey at (470) 378-1531 or dshockey@atlantaregional.org. This finding will be published to the ARC review website located at http://atlantaregional.org/plan-reviews.

Item VIII. a.





**DRI Home** Tier Map View Submissions <u>Login</u> <u>Apply</u>

#### **DRI #3584**

#### **DEVELOPMENT OF REGIONAL IMPACT Initial DRI Information**

This form is to be completed by the city or county government to provide basic project information that will allow the RDC to determine if the project appears to meet or exceed applicable DRI thresholds. Refer to both the Rules for the DRI Process and the DRI Tiers and Thresholds for more information.

#### **Local Government Information**

Submitting Local Government: City of Stonecrest Individual completing form: Keedra T. Jackson Telephone: 470-542-0057

E-mail: kjackson@stonecrestga.gov

\*Note: The local government representative completing this form is responsible for the accuracy of the information contained herein. If a project is to be located in more than one jurisdiction and, in total, the project meets or exceeds a DRI threshold, the local government in which the largest portion of the project is to be located is responsible for initiating the DRI review process.

#### **Proposed Project Information**

Name of Proposed Project: Stonecrest Logistics Center Location (Street Address, GPS Stonecrest Industrial Way

Coordinates, or Legal Land Lot Description):

Brief Description of Project: The proposed development will consist of 1,904,300 square feet (sf) of industrial

space on a 138.12-acre plot.

$\bigcirc$	not sel	ected)	
$\bigcirc$	Office		
	_		

If other development type, describe:

**Development Type:** 

Hotels Wastewater Treatment Facilities Mixed Use Petroleum Storage Facilities

Commercial Airports Wholesale & Distribution Attractions & Recreational Facilities 
Intermodal Terminals

Water Supply Intakes/Reservoirs

Hospitals and Health Care Facilities Post-Secondary Schools Housing Waste Handling Facilities

Truck Stops Any other development types

Industrial Quarries, Asphalt & Cement Plants

Project Size (# of units, floor area, etc.): 6,016,507.2 SF

Developer: IDI Logistics

Mailing Address: 1197 Peachtree Street, NE

Address 2: Suite 600

City:Atlanta State: GA Zip:30361

Telephone: 77-8411500

Email: gary.minor@idilogistics.com

Is property owner different from (not selected) Yes No developer/applicant?

If yes, property owner:

Is the proposed project entirely located within your local government's jurisdiction?

(not selected) Yes No

If no, in what additional Item VIII. a. jurisdictions is the project located? Is the current proposal a continuation or expansion of a previous DRI? (not selected) Yes No If yes, provide the following Project Name: information: Project ID: Rezoning The initial action being requested of the local government for this Variance Sewer project: Water Permit Other Is this project a phase or part of a larger overall project? (not selected) Yes No If yes, what percent of the overall project does this project/phase represent? Estimated Project Completion This project/phase: 1/24/2024 Dates: Overall project: 12/31/2024 Back to Top

GRTA DRI Page | ARC DRI Page | RC Links | DCA DRI Page

DRI Site Map | Contact

Item VIII. a.





#### **Developments of Regional Impact**

**DRI Home** 

Tier Map

<u>Apply</u>

View Submissions

<u>Login</u>

#### **DRI #3584**

#### **DEVELOPMENT OF REGIONAL IMPACT Additional DRI Information**

This form is to be completed by the city or county government to provide information needed by the RDC for its review of the proposed DRI. Refer to both the Rules for the DRI Process and the DRI Tiers and Thresholds for more information.

#### **Local Government Information**

Submitting Local Government: City of Stonecrest

Individual completing form: Keedra T. Jackson

Telephone: 470-542-0057

Email: kjackson@stonecrestga.gov

#### **Project Information**

Name of Proposed Project: Stonecrest Logistics Center

DRI ID Number: 3584

Developer/Applicant: IDI Logistics

Telephone: 77-8411500

Email(s): gary.minor@idilogistics.com

#### **Additional Information Requested**

Has the RDC identified any additional information

required in order to proceed with the official regional

(not selected) Yes No review process? (If no,

proceed to Economic

Impacts.)

If yes, has that additional information been provided

(not selected) Yes No to your RDC and, if applicable, GRTA?

If no, the official review process can not start until this additional information is provided.

#### **Economic Development**

Estimated Value at Build-Out:

198,000,000

Estimated annual local tax revenues (i.e., property tax, sales tax) likely to be

1,800,000

generated by the proposed

Is the regional work force sufficient to fill the demand created by the proposed

(not selected) Yes No

Will this development

(not selected) Yes No

displace any existing uses? If yes, please describe (including number of units, square feet, etc):

Water Supply

Name of water supply provider for this site:

DeKalb County

Item VIII. a.

What is the estimated water supply demand to be generated by the project, measured in Millions of Gallons Per Day (MGD)?	0.042 MGD
Is sufficient water supply capacity available to serve the proposed project?	(not selected) Yes No
If no, describe any plans to e	xpand the existing water supply capacity:
Is a water line extension required to serve this project?	(not selected) Yes No
If yes, how much additional	ine (in miles) will be required?
	Wastewater Disposal
Name of wastewater treatment provider for this site:	DeKalb County
What is the estimated sewage flow to be generated by the project, measured in Millions of Gallons Per Day (MGD)?	0.042 MGD
Is sufficient wastewater treatment capacity available to serve this proposed project?	(not selected) Yes No
If no, describe any plans to e	xpand existing wastewater treatment capacity:
Is a sewer line extension required to serve this project?	(not selected) Yes No
If yes, how much additional li	ne (in miles) will be required?
	Land Transportation
How much traffic volume is expected to be generated by the proposed development, in peak hour vehicle trips per day? (If only an alternative measure of volume is available, please provide.)	Peak hour trips are 255 (in PM) & 252 (in AM). Daily trips are 3, 048.
Has a traffic study been performed to determine whether or not transportation or access improvements will be needed to serve this project?	○(not selected)  Yes No
Are transportation improvements needed to serve this project?	(not selected) Yes No
If yes, please describe below	
Solid Waste Disposal	
How much solid waste is the project expected to generate annually (in tons)?	1,100 tons
Is sufficient landfill capacity available to serve this proposed project?	(not selected) Yes No
If no, describe any plans to e	xpand existing landfill capacity:
Will any hazardous waste be generated by the development?	(not selected) Yes No
If yes, please explain:	
	Stormwater Management
What percentage of the site	~

What percentage of the site 50% is projected to be impervious surface once the proposed development has been constructed?

Describe any measures proposed (such as buffers, detention or retention ponds, pervious parking areas) to mitigate the project's impacts on stormwater management: The site will utilize a stormwater facility with water quality, channel protection and detention to treat the water.		Item VIII. a.
	Environmental Quality	
Is the development located w	vithin, or likely to affect any of the following:	
Water supply watersheds?	(not selected) Yes No	
Significant groundwater recharge areas?	(not selected) Yes No	
3. Wetlands?	(not selected) Yes No	
4. Protected mountains?	(not selected) Yes No	
5. Protected river corridors?	(not selected) Yes No	
6. Floodplains?	(not selected) Yes No	
7. Historic resources?	(not selected) Yes No	
8. Other environmentally sensitive resources?	(not selected) Yes No	
	uestion above, describe how the identified resource(s) may be affected: e obtained for the site and mitigation bank credit will be purchased to offset the impacts.	
Back to Top		

GRTA DRI Page | ARC DRI Page | RC Links | DCA DRI Page

DRI Site Map | Contact





regional impact + local relevance

## **Development of Regional Impact**

## **Assessment of Consistency with the Regional Transportation Plan**

#### **DRI INFORMATION**

DRI Number #3584

**DRI Title** Stonecrest Logistics Center

**County** DeKalb County

City (if applicable) Stonecrest

Address / Location Stonecrest Industrial Way northwest of Lithonia Boulevard

**Proposed Development Type:** It is proposed to develop a 1,904,300-sf industrial development.

Build Out: 2024

Review Process EXPEDITED

NON-EXPEDITED

#### **REVIEW INFORMATION**

**Prepared by** ARC Transportation Access and Mobility Division

Staff Lead Aries Little

**Copied** Marquitrice Mangham

**Date** March 16, 2022

#### **TRAFFIC STUDY**

**Prepared by** NV5 Engineers and Consultants, Inc.

Date March 2, 2022

## **REGIONAL TRANSPORTATION PLAN PROJECTS**

01. Did the traffic analysis incorporate all projects contained in the current version of the fiscally constrained RTP which are within the study area or along major transportation corridors connecting the study area with adjacent jurisdictions?
YES (provide the regional plan referenced and the page number of the traffic study where relevant projects are identified)
Click here to provide comments.
NO (provide comments below)
There are no projects identified in the fiscally constrained RTP.
REGIONAL NETWORKS  02. Will the development site be directly served by any roadways identified as Regional Thoroughfares?
A Regional Thoroughfare is a major transportation corridor that serves multiple ways of traveling, including walking, bicycling, driving, and riding transit. It connects people and goods to important places in metropolitan Atlanta. A Regional Thoroughfare's operations should be managed through application of special traffic control strategies and suitable land development guidelines in order to maintain travel efficiency, reliability, and safety for all users. In light of the special function that Regional Thoroughfares serve in supporting cross-regional and interjurisdictional mobility and access, the network receives priority consideration for infrastructure investment in the Metro Atlanta region. Any access points between the development and a Regional Thoroughfare, combined with the development's on-site circulation patterns, must be designed with the goal of preserving the highest possible level of capacity and safety for all users of the roadway.
□ NO
YES (identify the roadways and existing/proposed access points)
There is one full-access driveway proposed on Stonecrest Industrial Way within the cul-du-sac, which it is planned to connect to Lithonia Industrial Boulevard. Lithonia Industrial Boulevard which

provides connection to the regional thoroughfare Rock Chapel Road/SR 124.

#### 03. Will the development site be directly served by any roadways identified as Regional Truck Routes?

A Regional Truck Route is a freeway, state route or other roadway which serves as a critical link for the movement of goods to, from and within the Region by connecting airports, intermodal/multimodal facilities, distribution and warehousing centers and manufacturing clusters with the rest of the state and nation. These facilities often serve a key mobility and access function for other users as well, including drivers, bicyclists, pedestrians and transit users. A Regional Truck Route's operations should be managed through application of special traffic control strategies and suitable land development guidelines in order to maintain travel efficiency, reliability, and safety for all users. In light of the special function that Regional Truck Routes serve in supporting cross-regional and interjurisdictional mobility and access, the network receives priority consideration for infrastructure investment in the Metro Atlanta region. Any access points between the development and a Regional Truck Route, combined with the development's on-site circulation patterns, must be designed with the goal of preserving the highest possible level of capacity and safety for all users of the roadway.

NO
YES (identify the roadways and existing/proposed access points)
There is one full-access point proposed on Stonecrest Industrial Way within the cul-du-sac, which it is planned to connect to Lithonia Industrial Boulevard. Lithonia Industrial Boulevard provides connection to the regional truck route Rock Chapel Road.

# 04. If the development site is within one mile of an existing rail service, provide information on accessibility conditions.

Access between major developments and transit services provide options for people who cannot or prefer not to drive, expand economic opportunities by better connecting people and jobs, and can help reduce congestion. If a transit service is available nearby, but walking or bicycling between the development site and the nearest station is a challenge, the applicable local government(s) is encouraged to make the route a funding priority for future walking and bicycling infrastructure improvements.

$\boxtimes$	NOT APPLICABLE (neare	st station more than one mile away)
	RAIL SERVICE WITHIN ONE MILE (provide additional information below)	
	Operator / Rail Line	
	Nearest Station	Click here to enter name of operator and rail line
	Distance*	☐ Within or adjacent to the development site (0.10 mile or less)
		0.10 to 0.50 mile
		0.50 to 1.00 mile
	Walking Access*	Sidewalks and crosswalks provide sufficient connectivity

	Sidewalk and crosswalk network is incomplete
	Not applicable (accessing the site by walking is not consistent with the type of development proposed)
	Click here to provide comments.
Bicycling Access*	Dedicated paths, lanes or cycle tracks provide sufficient connectivity
	☐ Low volume and/or low speed streets provide connectivity
	☐ Route follows high volume and/or high speed streets
	Not applicable (accessing the site by bicycling is not consistent with the type of development proposed)
Transit Connectivity	Fixed route transit agency bus service available to rail station
	Private shuttle or circulator available to rail station
	No services available to rail station
	Not applicable (accessing the site by transit is not consistent with the type of development proposed)
	Click here to provide comments.

<sup>\*</sup> Following the most direct feasible walking or bicycling route to the nearest point on the development site

# 05. If there is currently no rail transit service within one mile of the development site, is nearby rail service planned in the fiscally constrained RTP?

Access between major developments and transit services provide options for people who cannot or prefer not to drive, expand economic opportunities by better connecting people and jobs, and can help reduce traffic congestion. If a transit agency operates within the jurisdiction and expansion plans are being considered in the general vicinity of the development site, the agency should give consideration to how the site can be best served during the evaluation of alignments and station locations. Proactive negotiations with the development team and local government(s) are encouraged to determine whether right-of-way within the site should be identified and protected for potential future service. If direct service to the site is not feasible or cost effective, the transit agency and local government(s) are encouraged to ensure good walking and bicycling access accessibility is provided between the development and the future rail line. These improvements should be considered fundamental components of the overall transit expansion project, with improvements completed concurrent with or prior to the transit service being brought online.

	NOT APPLICABLE (rail service already exists)
	NOT APPLICABLE (accessing the site by transit is not consistent with the type of development proposed)
$\boxtimes$	NO (no plans exist to provide rail service in the general vicinity)
	YES (provide additional information on the timeframe of the expansion project below)
	CST planned within TIP period
	CST planned within first portion of long range period
	CST planned near end of plan horizon

Click here to provide comments.

06. If the development site is within one mile of fixed route bus services (including any privately operated shuttles or circulators open to the general public), provide information on walking and bicycling accessibility conditions.

Access between major developments and transit services provide options for people who cannot or prefer not to drive, expand economic opportunities by better connecting people and jobs, and can help reduce congestion. If a transit service is available nearby, but walking or bicycling between the development site and the nearest station is a challenge, the applicable local government(s) is encouraged to make the connection a funding priority for future walking and bicycling infrastructure improvements.

1	NOT APPLICABLE (neare:	st bus, shuttle or circulator stop more than one mile away)
]	•	ILE (provide additional information below)
	Operator(s)	MARTA
	Bus Route(s)	Route 116
	Distance*	☐ Within or adjacent to the development site (0.10 mile or less)
		☐ 0.10 to 0.50 mile
	Walking Access*	Sidewalks and crosswalks provide sufficient connectivity
		Sidewalk and crosswalk network is incomplete
		Not applicable (accessing the site by walking is not consistent with the type of development proposed)
		Click here to provide comments.
	Bicycling Access*	Dedicated paths, lanes or cycle tracks provide sufficient connectivity
		Route uses high volume and/or high speed streets
		Not applicable (accessing the site by bicycling is not consistent with the type of development proposed)
	* Following the most di	rect feasible walking or bicycling route to the nearest point on the

development site

07.	Does a transit agency which provides rail and/or fixed route bus service operate anywhere within
	the jurisdiction in which the development site is located?

Access between major developments and transit services provide options for people who cannot or prefer not to drive, expand economic opportunities by better connecting people and jobs, and can help reduce traffic congestion. If a transit agency operates within the jurisdiction and a comprehensive operations plan update is undertaken, the agency should give consideration to serving the site during the evaluation of future routes, bus stops and transfer facilities. If the nature of the development is amenable to access by transit, walking or bicycling, but direct service to the site is not feasible or cost effective, the transit agency and local government(s) should ensure good walking and bicycling access accessibility is provided between the development and any routes within a one mile radius. The applicable local government(s) is encouraged to make these connections a funding priority for future walking and bicycling infrastructure improvements.

NO			
YES			

MARTA provides fixed route bus service within the jurisdiction.

08. If the development site is within one mile of an existing multi-use path or trail, provide information on accessibility conditions.

Access between major developments and walking/bicycling facilities provide options for people who cannot or prefer not to drive, expand economic opportunities by better connecting people and jobs, and can help reduce traffic congestion. If connectivity with a regionally significant path or trail is available nearby, but walking or bicycling between the development site and those facilities is a challenge, the applicable local government(s) is encouraged to make the route a funding priority for future walking and bicycling infrastructure improvements.

$\boxtimes$	NOT APPLICABLE (neare	st path or trail more than one mile away)	
	YES (provide additional information below)		
	Name of facility	Click here to provide name of facility.	
	Distance	☐ Within or adjacent to development site (0.10 mile or less)	
		0.15 to 0.50 mile	
		0.50 to 1.00 mile	
	Walking Access*	Sidewalks and crosswalks provide connectivity	
		Sidewalk and crosswalk network is incomplete	
		Not applicable (accessing the site by walking is not consistent with the type of development proposed)	
	Bicycling Access*	☐ Dedicated lanes or cycle tracks provide connectivity	
		Low volume and/or low speed streets provide connectivity	

	Route uses high volume and/or high speed streets
	Not applicable (accessing the site by bicycling is not consistent with the type of development proposed
	* Following the most direct feasible walking or bicycling route to the nearest point on the development site
OTHER TR	ANSPORTATION DESIGN CONSIDERATIONS
	es the site plan provide for the construction of publicly accessible local road or drive aisle nnections with adjacent parcels?
а	the ability for drivers and bus routes to move between developments without using the adjacent rterial or collector roadway networks can save time and reduce congestion. Such opportunities should be considered and proactively incorporated into development site plans whenever possible.
	YES (connections to adjacent parcels are planned as part of the development)
	YES (stub outs will make future connections possible when adjacent parcels redevelop)
	NO (the site plan precludes future connections with adjacent parcels when they redevelop)
	OTHER ( Please explain)
	es the site plan enable pedestrians and bicyclists to move between destinations within the velopment site safely and conveniently?
r p	The ability for walkers and bicyclists to move within the site safely and conveniently reduces eliance on vehicular trips, which has congestion reduction and health benefits. Development site plans should incorporate well designed and direct sidewalk connections between all key lestinations. To the extent practical, bicycle lanes or multiuse paths are encouraged for large acreage sites and where high volumes of bicyclists and pedestrians are possible.
	YES (sidewalks provided on all key walking routes and both sides of roads whenever practical and bicyclists should have no major issues navigating the street network)
	PARTIAL (some walking and bicycling facilities are provided, but connections are not comprehensive and/or direct)
	NO (walking and bicycling facilities within the site are limited or nonexistent)
	NOT APPLICABLE (the nature of the development does not lend itself to internal walking and bicycling trips)
	OTHER ( Please explain)

r	the ability for walkers and bicyclists to move between developments safely and conveniently educes reliance on vehicular trips, which has congestion reduction and health benefits. Such pportunities should be considered and proactively incorporated into development site plans whenever possible.
	YES (connections to adjacent parcels are planned as part of the development)
	YES (stub outs will make future connections possible when adjacent parcels redevelop)
	NO (the development site plan does not enable walking or bicycling to/from adjacent parcels)
	NO (the site plan precludes future connections with adjacent parcels when they redevelop)
	NOT APPLICABLE (adjacent parcels are not likely to develop or redevelop in the near future)
	NOT APPLICABLE (the nature of the development or adjacent parcels does not lend itself to interparcel walking and bicycling trips)
7	In the flow of pedestrians, bicyclists and motorists both within the site and on the surrounding ad network?  The ability for delivery and service vehicles to efficiently enter and exit major developments is ften key to their economic success. So is the ability of visitors and customers being able to move
7 0 0 s	ad network? The ability for delivery and service vehicles to efficiently enter and exit major developments is
7 0 0 s	the ability for delivery and service vehicles to efficiently enter and exit major developments is ften key to their economic success. So is the ability of visitors and customers being able to move round safely and pleasantly within the site. To the extent practical, truck movements should be egregated by minimizing the number of conflict points with publicly accessible internal roadways,
7 0 0 s	the ability for delivery and service vehicles to efficiently enter and exit major developments is ften key to their economic success. So is the ability of visitors and customers being able to move round safely and pleasantly within the site. To the extent practical, truck movements should be egregated by minimizing the number of conflict points with publicly accessible internal roadways, idewalks, paths and other facilities.  YES (truck routes to serve destinations within the site are clearly delineated, provide ample space for queuing and turning around, and are separated from other users to the extent practical)
7 c c s s	the ability for delivery and service vehicles to efficiently enter and exit major developments is ften key to their economic success. So is the ability of visitors and customers being able to move round safely and pleasantly within the site. To the extent practical, truck movements should be egregated by minimizing the number of conflict points with publicly accessible internal roadways, idewalks, paths and other facilities.  YES (truck routes to serve destinations within the site are clearly delineated, provide ample space for queuing and turning around, and are separated from other users to the extent practical)  PARTIAL (while one or more truck routes are also used by motorists and/or interface with primar walking and bicycling routes, the site plan mitigates the potential for conflict adequately)
7 c c s s	the ability for delivery and service vehicles to efficiently enter and exit major developments is ften key to their economic success. So is the ability of visitors and customers being able to move round safely and pleasantly within the site. To the extent practical, truck movements should be egregated by minimizing the number of conflict points with publicly accessible internal roadways, idewalks, paths and other facilities.  YES (truck routes to serve destinations within the site are clearly delineated, provide ample space for queuing and turning around, and are separated from other users to the extent practical)  PARTIAL (while one or more truck routes are also used by motorists and/or interface with primar walking and bicycling routes, the site plan mitigates the potential for conflict adequately)  NO (one or more truck routes serving the site conflict directly with routes likely to be used heavily by pedestrians, bicyclists and/or motorists)
	the ability for delivery and service vehicles to efficiently enter and exit major developments is ften key to their economic success. So is the ability of visitors and customers being able to move round safely and pleasantly within the site. To the extent practical, truck movements should be egregated by minimizing the number of conflict points with publicly accessible internal roadways, idewalks, paths and other facilities.  YES (truck routes to serve destinations within the site are clearly delineated, provide ample space for queuing and turning around, and are separated from other users to the extent practical)  PARTIAL (while one or more truck routes are also used by motorists and/or interface with primar walking and bicycling routes, the site plan mitigates the potential for conflict adequately)  NO (one or more truck routes serving the site conflict directly with routes likely to be used heavily by pedestrians, bicyclists and/or motorists)  NOT APPLICABLE (the nature of the development will not generate a wide variety of users and/or
7 c c c c c c c c c c c c c c c c c c c	the ability for delivery and service vehicles to efficiently enter and exit major developments is ften key to their economic success. So is the ability of visitors and customers being able to move round safely and pleasantly within the site. To the extent practical, truck movements should be egregated by minimizing the number of conflict points with publicly accessible internal roadways, idewalks, paths and other facilities.  YES (truck routes to serve destinations within the site are clearly delineated, provide ample space for queuing and turning around, and are separated from other users to the extent practical)  PARTIAL (while one or more truck routes are also used by motorists and/or interface with primar walking and bicycling routes, the site plan mitigates the potential for conflict adequately)  NO (one or more truck routes serving the site conflict directly with routes likely to be used heavil by pedestrians, bicyclists and/or motorists)  NOT APPLICABLE (the nature of the development will not generate a wide variety of users and/or very low truck volumes, so the potential for conflict is negligible)

	YES (based on information made available through the review process; does not represent a thorough engineering / financial analysis)
	NO (see comments below)
	Click here to enter text.
14.	Is ARC aware of any issues with the development proposal which may result in it being opposed by one or more local governments, agencies or stakeholder groups?
	NO (based on information shared with ARC staff prior to or during the review process; does not reflect the outcome of an extensive stakeholder engagement process)
	YES (see comments below)
	Click here to enter text.
15.	ARC offers the following additional comments for consideration by the development team and/or the applicable local government(s):

### STONECREST LOGISTICS CENTER DRI City of Stonecrest

## Natural Resources Group Comments March 14, 2022

While ARC and the Metropolitan North Georgia Water Planning District have no regulatory or review authority over this project, the Natural Resources Group has identified City and State regulations that could apply to this property. Other regulations may also apply that we have not identified.

#### **Watershed Protection**

The proposed project is in the Yellow River watershed which is not a water supply watershed within the Atlanta Region or the Metropolitan North Georgia Water Planning District and is not subject to the Part 5 Water Supply Watershed Criteria of the 1989 Georgia Planning Act.

#### **Stream Buffers**

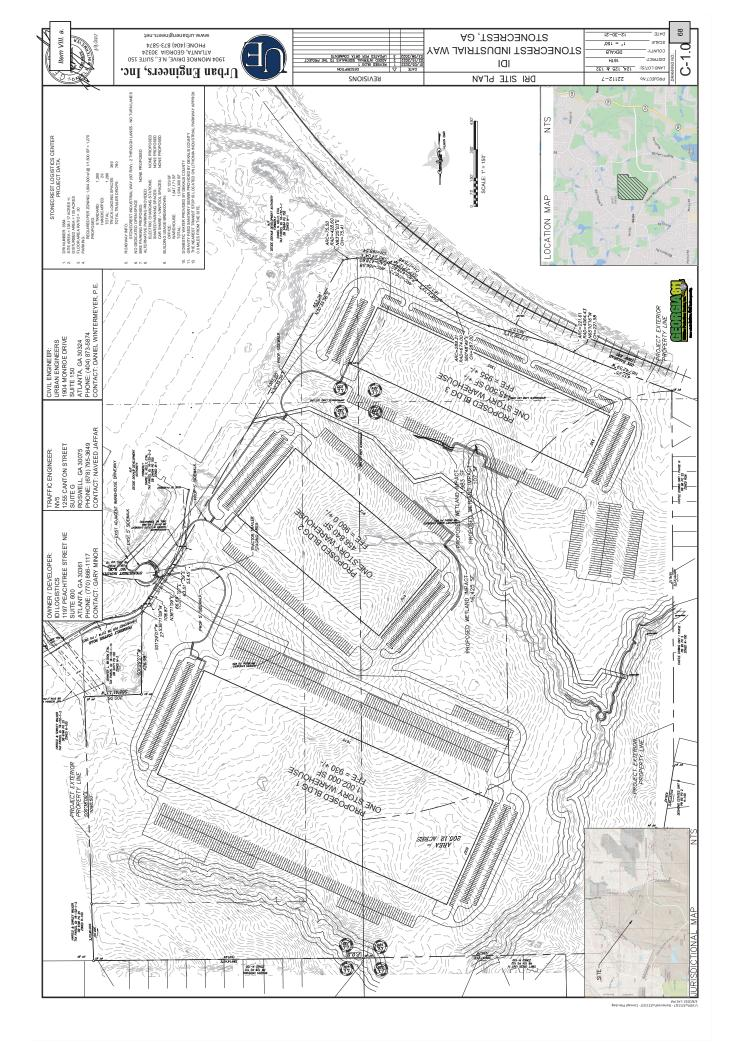
Both the site plan and the USGS coverage for the project area show a blue line stream, Swift Creek running in the northwest portion of the project property. The site plan also shows two unnamed tributaries to Swift Creek in the south central and northern portions of the property. The City's 50-foot stream buffer and 75-foot impervious setback, as well as the State 25-foot Sediment and Erosion Control buffer, are shown along all streams on the plans. The plans show a portion of the truck staging area for the proposed Building Three intruding over the buffers at the headwaters of the south central unnamed tributary. A sewer easement is also shown crossing this tributary but there is no indication as to whether it is existing or proposed. The truck staging area, as well as any associated mass grading, mat require a variance from the City and the State. If proposed, the sewer easement shown may also require variances from the City and State. Any unmapped streams on the property may also be subject to the City and State buffers. Any unmapped waters of the state will also be subject to the State 25-foot Sediment and Erosion Control buffer.

#### Stormwater/Water Quality

The project should adequately address the impacts of the proposed development on stormwater runoff and downstream water quality.

During the planning phase, the stormwater management system (system) should meet the requirements of the local jurisdiction's post-construction (or post-development) stormwater management ordinance. The system should be designed to prevent increased flood damage, streambank channel erosion, habitat degradation and water quality degradation, and enhance and promote the public health, safety and general welfare. The system design should also be in accordance with the applicable sections of the Georgia Stormwater Management Manual (<a href="www.georgiastormwater.com">www.georgiastormwater.com</a>) such as design standards, calculations, formulas, and methods. Where possible, the project should use stormwater better site design practices included in the Georgia Stormwater Management Manual, Volume 2, Section 2.3.

During construction, the project should conform to the relevant state and federal erosion and sedimentation control requirements.





## CITY COUNCIL AGENDA ITEM

SUBJECT: RZ-22-0	704 592 Lounge, LLC		
AGENDA SECTION: ( □ PRESENTATION □ NEW BUSINESS	<b>⋈</b> PUBLIC HEARING	☐ CONSENT AGENDA  ATE: Click or tap here to enter	
CATEGORY: (check al.  □ ORDINANCE □ RE  □ OTHER, PLEASE S	ESOLUTION   CONTRA	ACT □ POLICY □ STATE	U <b>S REPORT</b>
ACTION REQUESTEI	D: ⊠ DECISION □ DISCU	USSION, □ REVIEW, or □	UPDATE ONLY
<b>Current Work Session:</b>	(s): Click or tap to enter a date Click or tap to enter a date. ng: Monday, August 22, 2022	. & Click or tap to enter a date.	

SUBMITTED BY: Keedra T. Jackson, Senior Planner of Planning & Zoning

PRESENTER: Ray White, Director of Planning & Zoning

**PURPOSE:** The applicant is requesting to rezone the subject properties from C-1, Stonecrest Overlay Tier 3 to C-1, Stonecrest Overlay Tier 1.

**FACTS:** To seek a rezoning from the C-1 (Local Commercial Business) Stonecrest Overlay Tier 3 to the C-1, Stonecrest Overlay Tier 1 to allow for a latenight establishment. Staff is asking to defer this petition back to Planning Commission to be heard on September 6<sup>th</sup>. The applicant was not in attendance at the Community Planning Information Meeting.

**OPTIONS:** Choose an item. Click or tap here to enter text.

**RECOMMENDED ACTION:** To defer back to Planning Commission

#### **ATTACHMENTS:**

- (1) Attachment 1 Cover Letter
- (2) Attachment 2 Staff Report

Item VIII. b.



## CITY COUNCIL AGENDA ITEM

- (3) Attachment 3 Click or tap here to enter text.
- (4) Attachment 4 Click or tap here to enter text.
- (5) Attachment 5 Click or tap here to enter text.

Item VIII. b.



#### PLANNING COMMISSION

### Planning Commission August 2, 2022 / Mayor and City Council Meeting August 22, 2022

#### **GENERAL INFORMATION**

**Petition Number:** RZ-22-004

**Applicant:** Calvin Chan

**Project Location:** 7301 Stonecrest Concourse Boulevard

**Proposal:** To seek a rezoning from the C-1 (Local Commercial Business)

Stonecrest Overlay Tier 3 to the C-1, Stonecrest Overlay Tier 1 to allow

for a late-night establishment.

**Staff's Recommendation:**To defer back to Planning Commission to allow the applicant an

additional opportunity to attend the Community Planning Information

Meeting.



## CITY COUNCIL AGENDA ITEM

SUBJECT: RZ-22-005 3266 Hayden Quarry	
AGENDA SECTION: (check all that apply)  □ PRESENTATION ☑ PUBLIC HEARING □ CONSENT AGENDA □ OLD BUSINI □ NEW BUSINESS □ OTHER, PLEASE STATE: Click or tap here to enter text.	ESS
CATEGORY: (check all that apply)  □ ORDINANCE □ RESOLUTION □ CONTRACT □ POLICY □ STATUS REPORT  ⊠ OTHER, PLEASE STATE: Rezoning	
ACTION REQUESTED: $oxtimes$ DECISION $oxtimes$ DISCUSSION, $oxtimes$ REVIEW, or $oxtimes$ UPDATE ONLY	
Previously Heard Date(s): Click or tap to enter a date. & Click or tap to enter a date.  Current Work Session: Click or tap to enter a date.  Current Council Meeting: Monday, August 22, 2022	

SUBMITTED BY: Keedra T. Jackson, Senior Planner of Planning & Zoning

PRESENTER: Ray White, Director of Planning & Zoning

**PURPOSE:** To develop a 55 single-family attached townhomes.

**FACTS:** Is seeking to rezone the subject properties from R-100 (Residential Medium Lot) to MR-1 (Medium Density Residential) to develop 55 single-family attached townhomes to be owned fee simple on +/- 6.9 acres of land being Tax Parcel Nos. 16 182 03 001 and 16 182 02 003 having frontage on 3266 and 7407 Hayden Quarry Road.

**OPTIONS:** Choose an item. Click or tap here to enter text.

**RECOMMENDED ACTION:** To defer back to Planning Commission

#### **ATTACHMENTS:**

- (1) Attachment 1 Staff Report
- (2) Attachment 2 Click or tap here to enter text.
- (3) Attachment 3 Click or tap here to enter text.

Item VIII. c.



# CITY COUNCIL AGENDA ITEM

- (4) Attachment 4 Click or tap here to enter text.
- (5) Attachment 5 Click or tap here to enter text.

Item VIII. c.



## **PLANNING COMMISSION**

# Planning Commission August 2, 2022 / Mayor and City Council Meeting August 22, 2022

#### **GENERAL INFORMATION**

**Petition Number:** RZ-22-005

**Applicant:** Dorsey, LLC c/o Battle Law P.C.

Owner: Thomas W. Poole, Jr., Chad D. Johnson, Patricia C. Johnson

**Project Location:** 3266 and 7407 Hayden Quarry Road

Parcels: 16-182-03-001 and 16-182-02-003

**District:** District 1

Acreage: Tract 1: 20.98 acres and Tract 2: 10.05 acres

**Existing Zoning:** R-100 (Residential Medium Lot)

**Proposed Zoning:** MR-1 (Medium Residential Density)

**Comprehensive Plan Community:** 

**Area Designation** 

UN (Urban Neighborhood)

**Proposed Development/Request:** Seeking to rezone the subject properties from R-100 (Residential

Medium Lot) to MR-1 (Medium Density Residential) to develop 55 single-family attached townhomes to be owned fee simple on +/- 6.9 acres of land being Tax Parcel Nos. 16 182 03 001 and 16 182 02 003

having frontage on 3266 and 7407 Hayden Quarry Road.

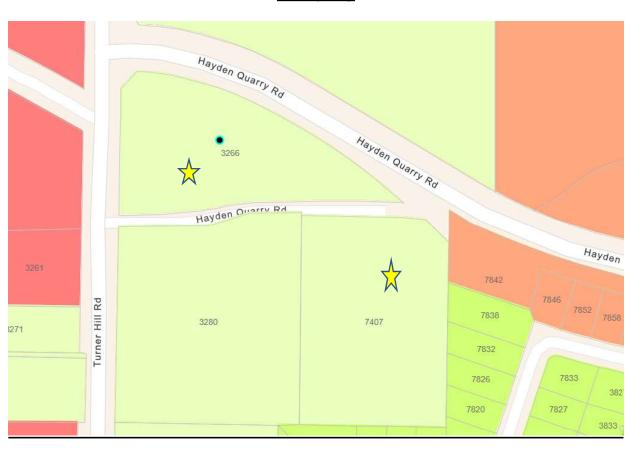
**Staff Recommendations:** Approval

**Planning Commission** To defer to September 6, 2022

City Council N/A



# **Zoning Map**



 $\bigstar$ 

**Subject Property** 





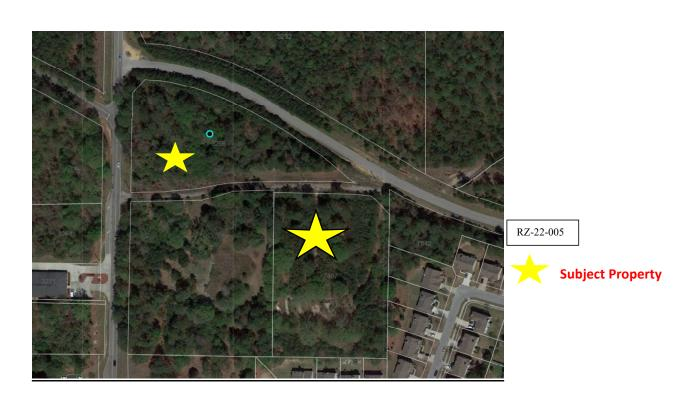
Zoning Case: RZ-22-005

Address: 3266 and 7407 Hayden Quarry Road

**Current Zoning: R-100 (Residential Medium Lot)** 

**Proposed Zoning: OD (Office Distribution)** 

# Aerial Map







# **PROJECT OVERVIEW**

The applicant, Dossey, LLC. is seeking to develop on +/- 6.9 acres of land being Tax Parcel Nos. 16 182 03 001 and 16182 02 003 having frontage on 3266 and 7407 Hayden Quarry Road (the "Subject Property") with fifty-five (55) single-family attached townhomes to be owned fee simple. The Applicant is seeking a rezoning of the Subject Property from R-100 to MR-1.

## **BACKGROUND:**

The subject property is a heavily wooded lot and has no past zoning petition attached to the staff.

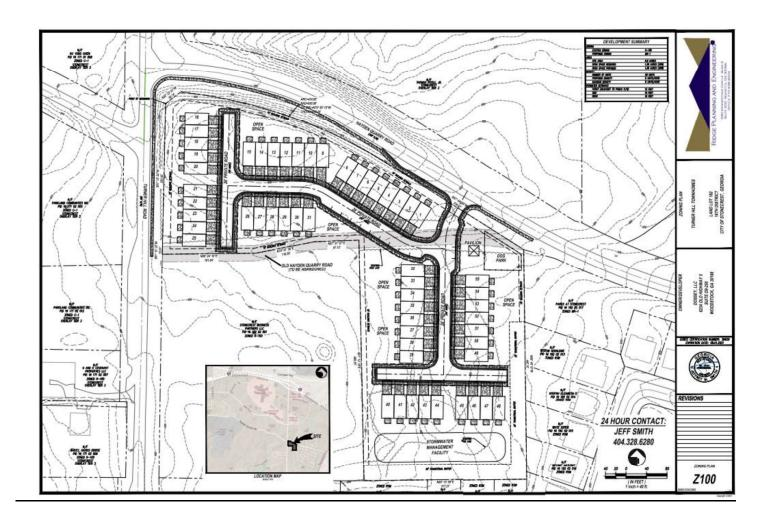
Item VIII. c.



# **PLANNING COMMISSION**

# **Public Participation**

Community Planning Information Meeting is scheduled on July 26, 2022.



Item VIII. c.



# **PLANNING COMMISSION**

As shown in the table below, the subject property is surrounded by industrial and residential development. \* *Please see the map below table* 

ADJACENT ZONING AND LAND USE				
	Zoning	Zoning Land Use		
Adjacent: North	R-100 (Single- Family Medium Density) and C-1 (Local Commercial)	Single-family residential, Chick-fil-A, TGI Fridays and Walmart Supercenter		
Adjacent: East	RSM (Residential Small Lot) and MR- 1 (Medium Density Residential)	Residential Development		
Adjacent: South	R-100 (Residential Medium Lot), C-1 (Local Business) and RSM (Residential Small Lot)	Turner Hill Baptist Church		
Adjacent: West	R-100 (Med Residential) District C-1 (Local Commercial) and MR-1 (Medium Density Residential)	Residential and Mall at Stonecrest		



## Zoning Criteria, Analysis and Comments

#### STANDARDS OF REZONING REVIEW

Section 7.3.4 of the Stonecrest Zoning Ordinance list eight factors to be considered in a technical review of a zoning case completed by the Community Development Department and Planning Commission. Each element is listed with staff analysis.

 Whether the proposed land use change will permit uses that are suitable in consideration of the use and development of adjacent and nearby property or properties.

The surrounding properties are developed with apartments, single-family detached homes, and a learning center. Some of the surrounding parcels are vacant.

• Whether the proposed land use change will adversely affect the existing use or usability of adjacent or nearby property or properties.

The zoning proposal will not adversely affect the existing use or usability of adjacent or nearby properties. The only properties that will be affected are those that once used Old Hayden Quarry Road for access. However, Old Hayden Quarry Road has been blocked off from use and kept in a state of disrepair for quite some time. The application will be submitting a right-of-way abandonment application along with this rezoning application to formally close Old Hayden Quarry Road. That properties that once used it are vacant, so no property owner will be affected by this request. The property abutting the Subject Property to the Southwest will also not be adversely affected by this zoning proposal. A substantial, thirty (30) foot buffer will be maintained at the portions of the Subject Property that abut those properties. This buffer will ensure that the new development will not adversely affect the existing single-family detached homes. Therefore, the zoning proposal will not adversely affect the existing use or usability of adjacent or nearby property.

• Whether the proposed land use change will result in uses which will or could cause excessive or burdensome use of existing streets, transportation facilities, utilities, or schools.

The proposed land use will not cause excessive burdensome to this area. According to the trip generation report prepared for this zoning proposal by Ridge Planning and Engineering, the zoning proposal will add a total of 318 total trips over a twenty-four (24) hour period with twenty-five of those trips taking place during the morning peak travel time and twenty-nine (29) taking place during the evening peak travel time. The rest will take place

RZ-22-2005



outside of the peak travel hours. Therefore, the zoning proposal will not result in a use which will or could cause an excessive or burdensome use of existing streets, transportation facilities, utilities, or schools.

• Whether the amendment is consistent with the written policies in the comprehensive plan text and any applicable small areas studies.

The Subject Property has a future land use designation of Urban Neighborhood and is currently zoned R-100. Thus, the current zoning designation does not conform to the future land use. The zoning proposal requests MR-1, which is in line with the future land use designation. Additionally, according to the Comprehensive Land Use Plan, "townhomes" are a specifically permitted use in the Urban Neighborhood land use designation. Thus, the zoning proposal conforms to the Comprehensive Land Use Plan.

 Whether there are potential impacts on property or properties in an adjoining governmental jurisdiction, in cases of proposed changes near county or municipal boundary lines.

The subject property is not directly adjacent to an adjoining governmental jurisdiction.

• Whether there are other existing or changing conditions affecting the use and development of the affected land areas which support either approval or denial of the proposed land use change.

There are no existing or changing conditions affecting the use and development of the affected land areas.

• Whether there will be an impact on historic buildings, sites, districts or archaeological resources resulting from the proposed change.

There are currently no historic buildings, sites, districts, or archaeological resources on the subject property, therefore there will be no impact on historic buildings.

#### STAFF RECOMMENDATION:

Staff recommends APPROVAL of the proposed petition.



# CITY COUNCIL AGENDA ITEM

SUBJECT: RZ-22-0	06		
AGENDA SECTION: ( □ PRESENTATION □ NEW BUSINESS	<b>☑ PUBLIC HEARING</b>	☐ CONSENT AGENDA  ATE: Click or tap here to enter	
CATEGORY: (check al □ ORDINANCE □ RE ☑ OTHER, PLEASE S	ESOLUTION CONTRA	ACT □ POLICY □ STATI	US REPORT
ACTION REQUESTEI	D: ⊠ DECISION □ DISCU	USSION, □ REVIEW, or □	UPDATE ONLY
Current Work Session:	(s): Click or tap to enter a date Click or tap to enter a date. ng: Monday, August 22, 202	e. & Click or tap to enter a date.	

SUBMITTED BY: Keedra T. Jackson, Senior Planner of Planning & Zoning

PRESENTER: Ray White, Director of Planning & Zoning

**PURPOSE:** To seek a rezoning from R-100 (Residential Medium Lot) Stonecrest Overlay Tier 4 to OD (Office Distribution) and to seek a comprehensive land use change from City Center to Light Industrial for the development of a distribution center.

**FACTS:** The applicant submitted a letter of withdrawal on July 29<sup>th</sup>.

**OPTIONS:** Choose an item. Click or tap here to enter text.

**RECOMMENDED ACTION:** To withdraw without prejudice

## **ATTACHMENTS:**

- (1) Attachment 1 Cover Letter
- (2) Attachment 2 Staff Report
- (3) Attachment 3 Withdrawal Request
- (4) Attachment 4 Click or tap here to enter text.
- (5) Attachment 5 Click or tap here to enter text.

Item VIII. d.



## **PLANNING COMMISSION**

# Planning Commission August 2, 2022 / Mayor and City Council Meeting August 22, 2022

## **GENERAL INFORMATION**

**Petition Number:** RZ-22-006

**Applicant:** Wilson, Brock, Irby, LLC. on behalf of Duke Realty Limited

Partnership

Owner: James W. Kelly, Jr. and Daniel H. Kelly

**Project Location:** 2975 Evans Mill Road and 6378 East Glen Road

**Parcels:** 16-106-01-006 and 16-106-01-007

**District:** District 5

**Acreage:** Tract 1: 20.98 acres and Tract 2: 10.05 acres

**Existing Zoning:** R-100 (Residential Medium Lot) and Stonecrest Overlay Tier 4

**Proposed Zoning:** OD (Office Distribution)

**Comprehensive Plan Community:** 

**Area Designation** 

CC (City Center)

**Proposed Development/Request**: To seek a rezoning from R-100 (Residential Medium Lot) Stonecrest

Overlay Tier 4 to OD (Office Distribution) and to seek a comprehensive land use change from City Center to Light Industrial for the development

of a distribution center.

Staff Recommendations: Denial

Planning Commission Approved the request for withdrawal

City Council N/A



# Zoning Map



**Subject Property** 

Zoning Case: RZ-22-006

Address: 2975 Evans Mill Road and 6378 East Glen Road

**Current Zoning: R-75 and R-100 (Residential Medium Lot)** 

**Proposed Zoning: OD (Office Distribution)** 

Item VIII. d.



# **PLANNING COMMISSION**

# Aerial Map



RZ-22-2006





#### Location

The subject properties are located at 2975 Evans Mill Road and 6378 East Glen Road (Parcel IDs: 16-106-06-006 (Tract 2) and 16-106-01-007). The Subject Property consists of a ±31.03-acre assemblage of two parcels located in Land Lot 106, 16th District, City of Stonecrest, DeKalb County, Georgia ("Subject Property").

The subject property abuts Village East Duplex Retirement Community. The surrounding properties are residential dwellings.

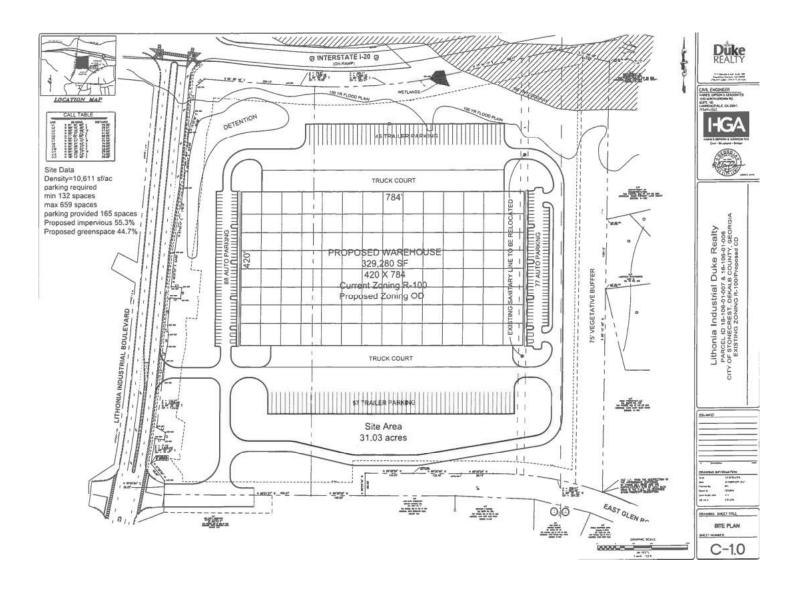
#### **BACKGROUND:**

On August 3, 2021, the rezoning and comprehensive plan amendment was deferred by the Planning Commission to allow the applicant more time to meet with the community. On August 18, 2021, the applicant submitted a withdrawal of the petition without prejudice.

The proposed distribution center will consist of an office-distribution building and accessory car and truck parking. Parking is provided in four interconnected parking areas. Truck parking will be provided on the north and south sides of the building, adjacent to the building's loading areas. The two areas for car parking spaces will be provided at the front and rear of the building. Vehicular access to the Site will be provided exclusively from Lithonia Industrial Boulevard.

The site has a total land area of approximately 30 acres. The Aquatic Report identified approximately 0.030 acres (1,306,80 square feet) of wetland area long the site's northern boundary, adjacent to the I-20 right-of-way. This small wetland area, which drains into a concrete culvert underneath I-20, is the only environmentally sensitive area on the site.





# **Public Participation**

Community Planning Information Meeting is scheduled on July 26, 2022.



# **STANDARDS OF REZONING REVIEW**

Section 7.3.4 of the Stonecrest Zoning Ordinance list eight factors to be considered in a technical review of a zoning case completed by the Community Development Department and Planning Commission. Each element is listed with staff analysis.

• Whether the proposed land use change will permit uses that are suitable in consideration of the use and development of adjacent and nearby property or properties.

As shown in the table below, the subject property is surrounded by industrial and residential development. \* *Please see the map below table* 

ADJACENT ZONING AND LAND USE				
	Zoning	Zoning Land Use		
Adjacent: North	I-20 Interstate and M (Light Industrial)	Industrial Development, Marbut Elementary and Lithonia High School		
Adjacent: East	C-1 (Local Business) and R-75 (Residential Medium Lot)	Krystals, Waffle House, DaBomb Sports and Grill, Village East Duplex Retirement Community		
Adjacent: South	R-100 (Residential Medium Lot), C-1 (Local Business) and O-I (Office Institutional)	Microtel Inn Suites & Hotel, Luther Rice University & Seminary,		
Adjacent: West	R-100 (Med Residential) District and R-75 (Residential Medium Lot) District	New Birth Missionary Baptist Church		



# Zoning Criteria, Analysis and Comments

 Whether the proposed land use change will adversely affect the existing use or usability of adjacent or nearby property or properties.

The intent of the City Center Character Area is to promote the concentration of residential and commercial uses, which serve surrounding communities in order to reduce automobile travel, promote walkability and increase transit usage. The areas should be a focal point for several neighborhoods with a variety of activities such as general retail, commercial, professional office, high-density housing, entertainment and recreational uses and appropriate public open spaces that are easily accessible by pedestrians. This character area is similar to neighborhood center, but at a larger scale. The preferred density for areas of this type is up to 40 dwelling units per acre. The subject property is located within the City Center future land use characteristic area of the Comprehensive Plan. The proposed rezoning and comprehensive land use change would not be compatible with this policy and intent of the Comprehensive Plan.

• Whether the proposed land use change will result in uses which will or could cause excessive or burdensome use of existing streets, transportation facilities, utilities, or schools.

The subject properties are zoned R-100 and R-75, which prohibits the development of a warehouse/distribution development. Redesignating the site to light industrial will introduce a land use that is more intensive than the existing land use infrastructure.

• Whether the amendment is consistent with the written policies in the comprehensive plan text and any applicable small areas studies.

The proposed use of a warehouse facility is not in accordance with the written polices in the Stonecrest comprehensive plan. The land use designation for the subject properties is City Center. The proposed land use will encroach into an established neighborhood development.

 Whether there are potential impacts on property or properties in an adjoining governmental jurisdiction, in cases of proposed changes near county or municipal boundary lines.

There are potential impacts on property or properties in an adjoining governmental jurisdiction.

The site is currently entirely wooded. Additional retention of existing trees on the site would be desirable and in keeping with regional goals regarding carbon sequestration and climate change/heat island effect mitigation. The



project can further support the Comprehensive Plan by incorporating other aspects of regional policy, including green infrastructure and/or low-impact design, e.g., pervious pavers, rain gardens, vegetated swales, etc., in parking areas and site driveways, and as part of any improvements to site frontages.

 Whether there are other existing or changing conditions affecting the use and development of the affected land areas which support either approval or denial of the proposed land use change.

There are no existing or changing conditions affecting the use and development of the affected land areas.

 Whether there will be an impact on historic buildings, sites, districts or archaeological resources resulting from the proposed change.

There are currently no historic buildings, sites, districts, or archaeological resources on the subject property, therefore there will be no impact on historic buildings.

## STANDARDS OF REZONING REVIEW

Section 7.3.5 of the Stonecrest Zoning Ordinance list eight factors to be considered in a technical review of a zoning case completed by the Community Development Department and Planning Commission. Each element is listed with staff analysis.

• Whether the zoning proposal will permit a use that is suitable in view of the use and development of adjacent and nearby property or properties.

The proposed change in zoning would not permit a use that would be suitable in view and development of the nearby properties. The surrounding uses are strictly residential. The Village East Apartments were constructed in 1965 establishing a residential characteristic in this area. The subject properties are not contiguous in which questions the suitability of the proposed development.

• Whether the zoning proposal is in conformity with the policy and intent of the comprehensive plan.

The subject property is located within the Heavy Industrial character area of the Stonecrest Comprehensive Plan. The character area intends to lend to both industrial and single-family dwellings in unincorporated DeKalb County. The proposed zoning change and development of residential development would be in keeping with the policy and intent of the comp plan.

• Whether the property to be affected by the zoning proposal has a reasonable economic use as currently zoned.

The properties are currently zoned R-100 and R-75 has been zoned residential since the incorporation of the City of Stonecrest, which permits the development of residential development such as single-family residential



dwelling. The property is also located in residential/commercial area where industrial residential uses are heavily present. The property does have reasonable economic use as currently zoned.

 Whether the zoning proposal will adversely affect the existing use or usability of adjacent or nearby property or properties.

The proposed zoning proposal may have a negative impact on the existing use or usability of adjacent or nearby properties. The proposed development is South of I-20 which primarily consists of residential development. This development is suitable for an industrialized area that is located North of I-20.

• Whether there are other existing or changing conditions affecting the use and development of the property, which gives supporting grounds for either approval or disapproval of the zoning proposal.

There are existing conditions affecting the use and development of the property, which give supporting grounds for either approval or disapproval of the zoning proposal. The current zoning is the different from the proposed zoning classification.

 Whether the zoning proposal will adversely affect historic buildings, sites, districts, or archaeological resources.

There are currently no historic buildings, sites, districts, or archaeological resources on the subject property.

• Whether the zoning proposal will result in a use that will or could cause excessive or burdensome use of existing streets, transportation facilities, utilities, or schools.

The zoning proposed may cause excessive burdensome; however limited existing infrastructure in these areas will constrain the amount of additional growth that is possible. Transportation improvements are needed within these Developing Suburbs, but care should be taken not to spur unwanted growth

Whether the zoning proposal adversely impacts the environment or surrounding natural resources.

The site has a total land area of approximately 30 acres. The Aquatic Report identified approximately 0.030 acres (1,306,80 square feet) of wetland area long the site's northern boundary, adjacent to the I-20 right-of-way. This small wetland area, which drains into a concrete culvert underneath I-20, is the only environmentally sensitive area on the site.

#### STAFF RECOMMENDATION

Item VIII. d.



Staff recommends **DENIAL** of the proposed petition.

KJ



# CITY COUNCIL AGENDA ITEM

SUBJECT: TMOD-22-001 Definitions and Uses
AGENDA SECTION: (check all that apply)  □ PRESENTATION □ PUBLIC HEARING □ CONSENT AGENDA □ OLD BUSINES □ NEW BUSINESS □ OTHER, PLEASE STATE: Click or tap here to enter text.
CATEGORY: (check all that apply)  ☑ ORDINANCE ☐ RESOLUTION ☐ CONTRACT ☐ POLICY ☐ STATUS REPORT ☐ OTHER, PLEASE STATE: Click or tap here to enter text.
ACTION REQUESTED: ☑ DECISION ☐ DISCUSSION, ☐ REVIEW, or ☐ UPDATE ONLY
Previously Heard Date(s): 01/24/22 & 07/25/22  Current Work Session: Click or tap to enter a date.  Current Council Meeting: Monday, August 22, 2022

SUBMITTED BY: Keedra T. Jackson, Senior Planner of Planning & Zoning

PRESENTER: Ray White, Director of Planning & Zoning

**PURPOSE:** Amendment to Stonecrest Zoning Ordinance, Chapter 27, standardizing land use definitions and terms and to clarify and update the uses allowed in each zoning district.

**FACTS:** Click or tap here to enter text.

**OPTIONS:** Choose an item. Click or tap here to enter text.

**RECOMMENDED ACTION:** Approval

## **ATTACHMENTS:**

- (1) Attachment 1 Staff Report
- (2) Attachment 2 Chapter 27 Zoning Ordinance
- (3) Attachment 3 2022-04-14 Track Changes Summary
- (4) Attachment 4 2022-03-02 Chapter 27 Zoning Ordinance Track Changes Draft
- (5) Attachment 5 Click or tap here to enter text.





TMOD-22-001

## PLANNING & ZONING STAFF REPORT

**MEETING DATE: July 25, 2022** 

# **GENERAL INFORMATION**

**Petition Number:** TMOD 22-001

**Applicant:** Stonecrest Planning and Zoning Department

**Project Location:** City-Wide

**Proposed amendment:** Amendment to Stonecrest Zoning Ordinance, Chapter 27,

standardizing land use definitions and terms and to clarify and update the uses allowed in each zoning

district.

## **Facts and Issues:**

- So many amendments have been made to the Zoning Ordinance since its original adoption in 2017, that questions often arise as to how the ordinance actually reads, let alone how to interpret it. Even Municode, a service that the city uses to codify the code is not up to date as of the writing of this report. Twelve text amendments alone were adopted in 2021 and none are included on the codified version of the Zoning Ordinance found online.
- To address this problem, staff has prepared two versions of the code in Adobe PDF digital format: (1) A version that includes all known adopted text amendments as of January 24, 2022, and (2) a June 14, 2022 draft version of the Zoning Ordinance that includes this text amendment TMOD-22-001 with all changes denoted by strikethrough and underline.
- For the sake of brevity only the June 14, 2022 version the code is included in the Planning Commission packet. The February 28, 2022 version can be found online on the city website.
- Throughout the adopted zoning ordinance numerous terms are used to describe the same land use, this text modification is an attempt to standardize those terms for the sake of consistency and readability.
- Many terms used in the current Zoning Ordinance are not defined, so additional definitions were added to help with document clarity.



TMOD-22-001

## PLANNING & ZONING STAFF REPORT

 In preparing any updated version of the ordinance, several inconsistency and Scribner's errors were discovered which are corrected in this draft text. In short, this text amendment is primarily a much needed housekeeping exercise that should help citizens, developers and city officials all gain a better understanding of what is included in the City's adopted Zoning Ordinance.

# **Proposal:**

- Staff is recommending that TMOD-22-001 be APPROVED as presented in the track changes version of the entire Zoning Ordinance dated June 14, 2022, and as summarized in Attachment 1, TMOD-22-001 Summary of Changes Table
- All of the proposed changes included in TMOD-22-001 are summarized in a 16-page table included in your packet, Attachment 1.
- Note that the table of contents included in PDF of the zoning ordinance is hyperlinked for ease of navigation.

**Staff Recommendation:** Approval of TMOD-22-001

**Planning Commission Recommendation:** Planning Commission heard the case on February 1, 2022, and recommends to City Council **a full cycle Deferal** back to the Planning Commission to allow more time to review the proposal.

Recommended approval on June 6, 2022

**City Council recommended** deferral at the January 24<sup>th</sup>, June 29<sup>th</sup> and July 25<sup>th</sup> regular council meeting

# **ATTACHMENTS:**

- 1. TMOD-22-001 Summary of Changes
- 2. June 14, 2022 Draft Zoning Ordinance with TMOD-22-001 changes shown in strikethrough and underline.

STATE OF GEROGIA DEKALB COUNTY CITY OF STONECREST

<b>ORDINANCE NO.</b>	-
----------------------	---

AN ORDINANCE TO AMEND THE CODE OF ORDINANCES, CITY OF STONECREST, GEORGIA, BY AMENDING THE TABLE OF CONTENTS, ARTICLE 2 (DISTRICT REGULATIONS) IN ITS ENTIRETY, DIVISION 1 (OVERLAY DISTRICTS), DIVISION 4 (ARABIA MOUNTAIN CONSERVATION OVERLAY DISTRICT), DIVISION 5 (STONECREST AREA OVERLAY DISTRICT) AND DIVISION 33 (INTERSTATE 20 CORRIDOR COMPATIBLE USE OVERLAY DISTRICT) OF ARTICLE 3 (OVERLAY DISTRICT REGULATIONS), DIVISION 1 (OVERVIEW OF USE CATEGORIES AND USE TABLE), DIVISION 2 (SUPPLEMENTAL USE REGULATIONS) AND DIVISION 3 (TEMPORARY USE REGULATIONS OF ARTICLE 4 (USE REGULATIONS), ARTICLE 6 (PARKING), DIVISION 3 (ZONING AND COMPREHENSIVE PLAN AMENDMENTS AND PROCEDURES) AND DIVISION 4 (SPECIAL LAND USE PERMITS) OF ARTICLE 7 (ADMINISTRATION) AND ARTICLE 9 (DEFINITIONS) WITHIN CHAPTER 27 (ZONING ORDINANCE); TO STANDARDIZE LAND USE DEFINITIONS AND TERMS; TO CLARIFY AND UPDATE THE USES ALLOWED IN EACH ZONING DISTRICT WITHIN CITY LIMITS; TO PROVIDE SEVERABILITY; TO PROVIDE A PENALTY; TO PROVIDE FOR REPEAL OF CONFLICTING ORDINANCES; TO PROVIDE FOR AN ADOPTION AND EFFECTIVE DATE; AND TO PROVIDE FOR OTHER LAWFUL PUPOSES.

WHEREAS, the governing body of the City of Stonecrest ("City") is the Mayor and

City Council thereof; and

WHEREAS, Article IX, Section II, Paragraph IV of the 1983 Constitution of the State of Georgia authorizes the City to adopt plans and exercise the power of zoning; and

WHEREAS, the governing authority of the City is authorized by O.C.G.A. § 36-35-3 to adopt ordinances relating to its property, affairs, and local government; and

**WHEREAS**, the Mayor and City Council desire to amend Chapter 27 (Zoning Ordinance) in its entirety; and

WHEREAS, the City desires to standardize land use definitions and terms for the sake of consistency, readability and minimization of Scribner's errors; and

WHEREAS, the City desires to clarify and update the uses allowed in each zoning district within City limits to reduce conflict in interpreting definitions and terms; and to remove land uses that does not fit the characterization and the zoning intent of the zoning district.

WHEREAS, from time-to-time amendments may be proposed for public necessity, general welfare, or sound zoning practice that justify such action; and

WHEREAS, the Director of Planning and Planning Commission recommend approval based on the City Staff Report and said report is hereby incorporated by reference herein; and

**WHEREAS,** a public hearing pursuant to the provisions of the Zoning Procedures Act has been properly held prior to the adoption of this Ordinance; and

**WHEREAS,** the health, safety, and welfare of the citizens of the City will be positively impacted by the adoption of this Ordinance.

BE IT AND IT IS HEREBY ORDAINED BY THE MAYOR AND CITY COUNCIL

OF THE CITY OF STONECREST, GEORGIA, and by the authority thereof:

Section 1. The Code of Ordinances of the City of Stonecrest, Georgia is hereby amended by amending the Table of Contents, Article 2 (District Regulations) in its entirety, Division 1 (Overlay Districts),

Division 4 (Arabia Mountain Conservation Overlay District), Division 5 (Stonecrest Area Overlay District) and Division 33 (Interstate 20 Corridor Compatible Use Overlay District) of Article 3 (Overlay District Regulations), Division 1 (Overview of Use Categories and Use Table), Division 2 (Supplemental Use Regulations) and Division 3 (Temporary Use Regulations of Article 4 (Use Regulations), Article 6 (Parking), Division 3 (Zoning and Comprehensive Plan Amendments and Procedures) and Division 4 (Special Land Use Permits) of Article 7 (Administration) and Article 9 (Definitions) within and adopting the provisions set forth in Exhibit

Section 2. That text added to current law appears in red. Text removed from current law

"A" attached hereto and made a part by reference.

appears as red and strikethrough.

<u>Section 3.</u> The preamble of this Ordinance shall be considered to be and is hereby incorporated by reference as if fully set out herein.

Section 4. (a) It is hereby declared to be the intention of the Mayor and Council that all sections, paragraphs, sentences, clauses, and phrases of this Ordinance are or were, upon their enactment, believed by the Mayor and Council to be fully valid, enforceable and constitutional.

(b) It is hereby declared to be the intention of the Mayor and Council that, to the greatest extent allowed by law, each and every section, paragraph, sentence, clause or phrase of this Ordinance is severable from every other section, paragraph, sentence, clause or phrase of this Ordinance. It is hereby further declared to be the intention of the Mayor and Council that, to the greatest extent allowed by law, no section, paragraph, sentence, clause, or phrase of this Ordinance is mutually

dependent upon any other section, paragraph, sentence, clause, or phrase of this Ordinance.

(c) In the event that any phrase, clause, sentence, paragraph, or section of this Ordinance shall, for any reason whatsoever, be declared invalid, unconstitutional, or otherwise unenforceable by the valid judgment or decree of any court of competent jurisdiction, it is the express intent of the Mayor and Council that such invalidity, unconstitutionality or unenforceability shall, to the greatest extent allowed by law, not render invalid, unconstitutional or otherwise unenforceable any of the remaining phrases, clauses, sentences, paragraphs or section of the Ordinance and that, to the greatest extent allowed by law, all remaining phrases, clauses, sentences, paragraphs and sections of the Ordinance shall remain valid, constitutional, enforceable, and of full force and effect.

<u>Section 5.</u> The City Clerk, with the concurrence of the City Attorney, is authorized to correct any scrivener's errors found in this Ordinance, including its exhibits, as enacted.

**Section 6.** All ordinances and parts of ordinances in conflict herewith are hereby expressly repealed.

Section 7. The Ordinance shall be codified in a manner consistent with the laws of the State of Georgia and the City of Stonecrest.

Section 8. It is the intention of the governing body, and it is hereby ordained that the provisions of this Ordinance shall become and be made part of the Code of Ordinances, City of Stonecrest, Georgia.

ORDAINED this	day of	, 2022.

# [SIGNATURES TO FOLLOW]

	CITY OF STONECREST, GEORGIA
	George Turner, Mayor Pro Tem
ATTEST:	
City Clerk	
APPROVED AS TO FORM:	
City Attorney	

# EXHIBIT "A" (SEE ATTACHED)

## **CHAPTER 27: ZONING ORDINANCE**

#### TABLE OF CONTENTS -

Chapter	27	ZONING	<b>ORDINA</b>	NCE
---------	----	--------	---------------	-----

C	10	NΤ	FI	N <sup>-</sup>	TS:
$\sim$	91	VI	_	·	ı J.

ARTICLE 2	DISTRICT	REGULATIONS	9

- DIVISION 18. MIXED-USE ZONING DISTRICTS Error! Bookmark not defined.
- Sec. 2.18.1. Statement of purpose and intent. Error! Bookmark not defined.
- Sec. 2.18.2. Mixed-use district densities. Error! Bookmark not defined.
- Sec. 2.18.3. Mixed-use dimensional requirements. Error! Bookmark not defined.
- DIVISION 19. MU-1 (MIXED-USE LOW DENSITY) DISTRICT47
- Sec. 2.19.1. Dimensional requirements. Error! Bookmark not defined.
- Sec. 2.19.2. Site and building design standards. Error! Bookmark not defined.
- Sec. 2.19.3. Permitted and special land uses. 47
- Sec. 2.19.4. MU-1 (Mixed-Use Low Density) District rezoning submittal requirements. **Error! Bookmark not defined.**
- Sec. 2.19.5. Mixed-use building restrictions. **Error! Bookmark not defined.**
- Sec. 2.19.6. Density and location criteria (MU-1 District) 50
- Sec. 2.19.7. Reserved. Error! Bookmark not defined.
- Sec. 2.19.8. MU-1 retail size restrictions. Error! Bookmark not defined.
- DIVISION 20. MU-2 (MIXED-USE LOW-MEDIUM DENSITY) DISTRICT 50
- Sec. 2.20.1. District requirements, standards and criteria. 51
- Sec. 2.20.2. Permitted and special land uses. 51
- DIVISION 21. MU-3 (MIXED-USE MEDIUM DENSITY) DISTRICT 54
- Sec. 2.21.1. District requirements, standards and criteria. 54
- Sec. 2.21.2. Permitted and special land uses. 54
- DIVISION 22. MU-4 (MIXED-USE HIGH DENSITY) DISTRICT 57
- Sec. 2.22.1. District requirements, standards and criteria. 58
- Sec. 2.22.2. Permitted and special land uses. 58
- DIVISION 23. MU-5 (MIXED-USE VERY HIGH DENSITY) DISTRICT 61

Sec. 2.23.1. District requirements, standards and criteria. 61

Sec. 2.23.2. Permitted and special land uses. 61

DIVISION 31. M (LIGHT INDUSTRIAL) DISTRICT 83

Sec. 2.31.1. Statement of purpose and intent. **Error! Bookmark not defined.** 

Sec. 2.31.2. Permitted and special land uses. 83

Sec. 2.31.3. Dimensional requirements. Error! Bookmark not defined.

Sec. 2.31.4. Site and building design standards. Error! Bookmark not defined.

Sec. 2.31.5 Conversion of buildings to residential prohibited. Error! Bookmark not defined.

DIVISION 32. M-2 (HEAVY INDUSTRIAL) DISTRICT 87

Sec. 2.32.1. Statement of purpose and intent. **Error! Bookmark not defined.** 

Sec. 2.32.2. Permitted and special land uses. 87

Sec. 2.32.3. Dimensional requirements. Error! Bookmark not defined.

Sec. 2.32.4. Site and building design standards. Error! Bookmark not defined.

Sec. 2.32.5. [RESERVED] 90

Sec. 2.32.6. – Conversion of buildings to residential use prohibited. Error! Bookmark not defined.

DIVISION 3. TEMPORARY USE REGULATIONS Error! Bookmark not defined.

Sec. 4.3.1. Temporary outdoor uses; general requirements. Error! Bookmark not defined.

Sec. 4.3.2. Duration, frequency and hours of operation of temporary outdoor uses. **Error! Bookmark not defined.** 

Sec. 4.3.3. Temporary outdoor seasonal activities. Error! Bookmark not defined.

Sec. 4.3.4. Temporary outdoor retail sales displays. **Error! Bookmark not defined.** 

Sec. 4.3.5. Temporary outdoor sales or events. 147

Sec. 4.3.6. Yard sales. Error! Bookmark not defined.

Sec. 4.3.7. Temporary buildings, use and construction of. Error! Bookmark not defined.

## **CHAPTER 27: ZONING ORDINANCE**

## ARTICLE 2 – DISTRICT REGULATIONS

## **ARTICLE 2. DISTRICT REGULATIONS**

# DIVISION 3. RE (RESIDENTIAL ESTATE) DISTRICT

## Sec. 2.3.2. Permitted and special land uses.

Permitted uses and uses requiring special land use permits shall be as provided in Table 4.1 below. In cases where a use is permitted but there are supplemental use regulations for that use specified in article 4 of this chapter, such regulations shall also apply.

(Ord. of 8-2-2017, § 1(2.3.2))

#### A. Permitted Uses

The following uses are permitted as of right under this code:

- Agricultural Activities
  - a. Dairy; see section 4.2
  - b. Keeping of livestock; see section 4.2
  - c. Keeping of poultry/pigeons; see section 4.2
  - d. Livestock sales pavilion; see section 4.2
  - e. Riding academies or stables; see section 4.2
  - f. Sawmill, temporary or portable; see section 4.2
  - g. Urban Community Garden, up to 5 acres; see section 4.2
- 2. Residential
  - a. Dwelling, single-family (detached)
- 3. Institutional/Public
  - a. Golf course or clubhouse, public or private; see section 4.2
  - b. Government facilities
  - c. Neighborhood or subdivision clubhouse or amenities; see section 4.2
  - d. School, public kindergarten, elementary, middle or high schools
- 4. Commercial
  - a. Kennel, noncommercial
- 5. Communications Utility
  - a. Essential services
  - b. Satellite television antenna; see section 4.2
- 6. Wireless Telecommunications
  - a. Carrier on Wheels (declared emergency); see section 4.2

#### B. Special Administrative Uses

The following uses are permitted only with administrative approval:

- 1. Agricultural
  - a. Urban, community garden, over 5 acres
- 2. Residential
  - a. Home occupation, no customer contact; see section 4.2
  - b. Party house
- 3. Commercial
  - a. Farmer's market, temporary/seasonal; see section 4.2
  - b. Temporary outdoor retail sales; see section 4.2
  - c. Temporary outdoor sales or events, seasonal; see section 4.2
  - d. Temporary produce stand; see section 4.2
  - e. Temporary trailer, as home sales office or construction trailer; see section 4.2
- 4. Wireless Telecommunications
  - a. Attached wireless telecommunication facility used for non-residential purposes (prohibited if used as residential)
  - b. Carrier on wheels (non-emergency or event, no more than 120 days); see section 4.2
  - c. Small cell installations (new support structures or collocation) on private property or ROW; see section 4.2

# C. Special Land Use Permit

The following uses are permitted only with a special land use permit:

- Residential
  - a. Bed and breakfast establishment; see section 4.2
  - b. Home occupation, with customer contact; see section 4.2
  - c. Child care home, 5 or less; see section 4.2
  - d. Convents or monasteries; see section 4.2
  - e. Personal care home, 6 or less; see section 4.2
  - f. Senior housing; see section 4.2
  - g. Short-term vacation rental
- 2. Institutional/Public
  - a. Cemetery, columbarium, mausoleum; see section 4.2
  - b. Places of worship; see section 4.2
  - c. Recreation club; see section 4.2

- d. School, private kindergarten, elementary, middle or high schools; see section
- 4.2
- e. Special events facility
- f. Swimming pools, commercial; see section 4.2
- 3. Commercial
  - a. Adult daycare facility, up to 6; see section 4.2
  - b. Animal shelter/rescue center; see section 4.2
  - c. Child day care facility, up to 6; see section 4.2
  - d. Kennel, breeding; see section 4.2
  - e. Kennel, commercial
- 4. Communication Utility
  - a. Amateur radio service or antenna; see section 4.2
- 5. Wireless Telecommunication
  - a. New support structure from 51 feet to 150 feet; see section 4.2
- D. Permitted Accessory

The following uses are permitted as accessory only to a principal use:

- 1. Residential
  - a. Accessory uses and structures
  - b. Dwelling, single-family, accessory (guesthouse, in-law suite); see section 4.2
- 2. Institutional/Public
  - a. Educational use, private; see section 4.2
  - b. Tennis courts, swimming pools, play or recreation areas, community; see section 4.2
- 3. Commercial
  - a. Fitness center

# DIVISION 4. RLG (RESIDENTIAL LARGE LOT) DISTRICT

# Sec. 2.4.2. Permitted and special land uses.

Permitted uses and uses requiring special land use permits shall be as provided in Table 4.1 below. In cases where a use is permitted but there are supplemental use regulations for that use specified in article 4 of this chapter, such regulations shall also apply.

(Ord. of 8-2-2017, § 1(2.4.2))

#### A. Permitted Uses

The following uses are permitted as of right under this code:

- 1. Agricultural Activities
  - a. Keeping of livestock; see section 4.2
  - b. Keeping of poultry/pigeons; see section 4.2
  - c. Riding academies or stables; see section 4.2
  - d. Urban Community Garden, up to 5 acres; see section 4.2
- 2. Residential
  - a. Dwelling, single-family (detached)
- 3. Institutional/Public
  - a. Golf course or clubhouse, public or private; see section 4.2
  - b. Government facilities
  - c. Neighborhood or subdivision clubhouse or amenities; see section 4.2
  - d. School, public kindergarten, elementary, middle or high schools
- 4. Communications Utility
  - a. Essential services
  - b. Satellite television antenna; see section 4.2
- 5. Wireless Telecommunications
  - a. Carrier on Wheels (declared emergency); see section 4.2

#### B. Special Administrative Uses

The following uses are permitted only with administrative approval:

- 1. Agricultural
  - a. Urban, community garden, over 5 acres
- 2. Residential
  - a. Home occupation, no customer contact; see section 4.2
  - b. Party house
- 3. Commercial
  - a. Farmer's market, temporary/seasonal; see section 4.2
  - b. Temporary outdoor retail sales; see section 4.2
  - c. Temporary outdoor sales or events, seasonal; see section 4.2
  - d. Temporary produce stand; see section 4.2
  - e. Temporary trailer, as home sales office or construction trailer; see section 4.2
- 4. Wireless Telecommunications
  - a. Attached wireless telecommunication facility used for non-residential purposes (prohibited if used as residential)
  - b. Carrier on wheels (non-emergency or event, no more than 120 days); see section 4.2
  - Small cell installations (new support structures or collocation) on private property or ROW; see section 4.2

## C. Special Land Use Permit

The following uses are permitted only with a special land use permit:

- 1. Residential
  - a. Bed and breakfast establishment; see section 4.2
  - b. Home occupation, with customer contact; see section 4.2
  - c. Child care home, 5 or less; see section 4.2
  - d. Convents or monasteries; see section 4.2
  - e. Personal care home, 6 or less; see section 4.2
  - f. Senior housing; see section 4.2
  - g. Short-term vacation rental
- 2. Institutional/Public
  - a. Cemetery, columbarium, mausoleum; see section 4.2
  - b. Places of worship; see section 4.2
  - c. Recreation club; see section 4.2
  - d. School, private kindergarten, elementary, middle or high schools; see section 4.2
  - e. Swimming pools, commercial; see section 4.2
- 3. Commercial
  - a. Adult daycare facility, up to 6; see section 4.2
  - b. Child day care facility, up to 6; see section 4.2
  - c. Kennel, noncommercial
- 4. Communication Utility
  - a. Amateur radio service or antenna; see section 4.2
- 5. Wireless Telecommunication
  - a. New support structure from 51 feet to 150 feet; see section 4.2

# D. Permitted Accessory

The following uses are permitted as accessory only to a principal use:

- 1. Residential
  - a. Accessory uses and structures
  - b. Dwelling, single-family, accessory (guesthouse, in-law suite); see section 4.2
- 2. Institutional/Public
  - a. Educational use, private; see section 4.2
  - b. Tennis courts, swimming pools, play or recreation areas, community; see section 4.2
- 3. Commercial
  - a. Fitness center

# DIVISION 5. R-100 (RESIDENTIAL MEDIUM LOT-100) DISTRICT

# Sec. 2.5.2. Permitted and special land uses.

Permitted uses and uses requiring special land use permits shall be as provided in Table 4.1 below. In cases where a use is permitted but there are supplemental use regulations for that use specified in article 4 of this chapter, such regulations shall also apply.

(Ord. of 8-2-2017, § 1(2.5.2))

#### A. Permitted Uses

The following uses are permitted as of right under this code:

- 1. Agricultural Activities
  - a. Keeping of livestock; see section 4.2
  - b. Keeping of poultry/pigeons; see section 4.2
  - c. Riding academies or stables; see section 4.2
  - d. Urban Community Garden, up to 5 acres; see section 4.2

# 2. Residential

- a. Dwelling, single-family (detached)
- 3. Institutional/Public
  - a. Golf course or clubhouse, public or private; see section 4.2
  - b. Government facilities
  - c. Neighborhood or subdivision clubhouse or amenities; see section 4.2
  - d. School, public kindergarten, elementary, middle or high schools
- 4. Communications Utility
  - a. Essential services
  - b. Satellite television antenna; see section 4.2
- 5. Wireless Telecommunications
  - a. Carrier on Wheels (declared emergency); see section 4.2
- B. Special Administrative Uses

The following uses are permitted only with administrative approval:

- 1. Agricultural
  - a. Urban, community garden, over 5 acres
- 2. Residential
  - a. Home occupation, no customer contact; see section 4.2
- 3. Commercial
  - a. Farmer's market, temporary/seasonal; see section 4.2
  - b. Temporary outdoor retail sales; see section 4.2
  - c. Temporary outdoor sales or events, seasonal; see section 4.2
  - d. Temporary produce stand; see section 4.2
  - e. Temporary trailer, as home sales office or construction trailer; see section 4.2

### 4. Wireless Telecommunications

- a. Attached wireless telecommunication facility used for non-residential purposes (prohibited if used as residential)
- b. Carrier on wheels (non-emergency or event, no more than 120 days); see section 4.2
- Small cell installations (new support structures or collocation) on private property or ROW; see section 4.2

# C. Special Land Use Permit

The following uses are permitted only with a special land use permit:

- 1. Residential
  - a. Bed and breakfast establishment; see section 4.2
  - b. Home occupation, with customer contact; see section 4.2
  - c. Child care home, 5 or less; see section 4.2
  - d. Convents or monasteries; see section 4.2
  - e. Personal care home, 6 or less; see section 4.2
  - f. Senior housing; see section 4.2
  - g. Short-term vacation rental
- 2. Institutional/Public
  - a. Cemetery, columbarium, mausoleum; see section 4.2
  - b. Places of worship; see section 4.2
  - c. Recreation club; see section 4.2
  - d. School, private kindergarten, elementary, middle or high schools; see section 4.2
  - e. Swimming pools, commercial; see section 4.2

### 3. Commercial

- a. Adult daycare facility, up to 6; see section 4.2
- b. Child day care facility, up to 6; see section 4.2
- c. Kennel, noncommercial

# 4. Communication – Utility

a. Amateur radio service or antenna; see section 4.2

### 5. Wireless Telecommunication

a. New support structure from 51 feet to 150 feet; see section 4.2

# D. Permitted Accessory

The following uses are permitted as accessory only to a principal use:

- 1. Residential
  - a. Accessory uses or structures
  - b. Dwelling, single-family, accessory (guesthouse, in-law suite); see section 4.2
- 2. Institutional/Public
  - a. Educational use, private; see section 4.2
  - b. Tennis courts, swimming pools, play or recreation areas, community; see section 4.2

- 3. Commercial
  - a. Fitness center

# DIVISION 6. R-85 (RESIDENTIAL MEDIUM LOT-85) DISTRICT

# Sec. 2.6.2. Permitted and special land uses.

Permitted uses and uses requiring special land use permits shall be as provided in Table 4.1 below. In cases where a use is permitted but there are supplemental use regulations for that use specified in article 4 of this chapter, such regulations shall also apply.

(Ord. of 8-2-2017, § 1(2.6.2))

#### A. Permitted Uses

The following uses are permitted as of right under this code:

- 1. Agricultural Activities
  - a. Keeping of livestock; see section 4.2
  - b. Keeping of poultry/pigeons; see section 4.2
  - c. Riding academies or stables; see section 4.2
  - d. Urban Community Garden, up to 5 acres; see section 4.2

#### 2. Residential

a. Dwelling, single-family (detached)

# 3. Institutional/Public

- a. Golf course or clubhouse, public or private; see section 4.2
- b. Government facilities
- c. Neighborhood or subdivision clubhouse or amenities; see section 4.2
- d. School, public kindergarten, elementary, middle or high schools

# 4. Communications – Utility

- a. Essential services
- b. Satellite television antenna; see section 4.2

## 5. Wireless Telecommunications

a. Carrier on Wheels (declared emergency); see section 4.2

### B. Special Administrative Uses

The following uses are permitted only with administrative approval:

- 1. Agricultural
  - a. Urban, community garden, over 5 acres

### 2. Residential

a. Home occupation, no customer contact; see section 4.2

- f. Farmer's market, temporary/seasonal; see section 4.2
- g. Temporary outdoor retail sales; see section 4.2
- h. Temporary outdoor sales or events, seasonal; see section 4.2
- i. Temporary produce stand; see section 4.2

- j. Temporary trailer, as home sales office or construction trailer; see section 4.2
- 4. Wireless Telecommunications
  - a. Attached wireless telecommunication facility used for non-residential purposes (prohibited if used as residential)
  - b. Carrier on wheels (non-emergency or event, no more than 120 days); see section 4.2
  - c. Small cell installations (new support structures or collocation) on private property or ROW; see section 4.2

# C. Special Land Use Permit

The following uses are permitted only with a special land use permit:

- 1. Residential
  - a. Home occupation, with customer contact; see section 4.2
  - b. Child care home, 5 or less; see section 4.2
  - c. Convents or monasteries; see section 4.2
  - d. Personal care home, 6 or less; see section 4.2
  - e. Senior housing; see section 4.2
- 2. Institutional/Public
  - a. Cemetery, columbarium, mausoleum; see section 4.2
  - b. Places of worship; see section 4.2
  - c. Recreation club; see section 4.2
  - d. School, private kindergarten, elementary, middle or high schools; see section 4.2
  - e. Swimming pools, commercial; see section 4.2
- 3. Commercial
  - a. Adult daycare facility, up to 6; see section 4.2
  - b. Child day care facility, up to 6; see section 4.2
  - c. Kennel, noncommercial
- 4. Communication Utility
  - b. Amateur radio service or antenna; see section 4.2
- 5. Wireless Telecommunication
  - a. New support structure from 51 feet to 150 feet; see section 4.2
- D. Permitted Accessory

The following uses are permitted as accessory only to a principal use:

- 1. Residential
  - a. Accessory uses or structures
  - b. Dwelling, single-family, accessory (guesthouse, in-law suite); see section 4.2
- 2. Institutional/Public
  - a. Educational use, private; see section 4.2
  - b. Tennis courts, swimming pools, play or recreation areas, community; see section 4.2

## 3. Commercial

a. Fitness center

# DIVISION 7. R-75 (RESIDENTIAL MEDIUM LOT-75) DISTRICT

# Sec. 2.7.2. Permitted and special land uses.

Permitted uses and uses requiring special land use permits shall be as provided in Table 4.1 below. In cases where a use is permitted but there are supplemental use regulations for that use specified in article 4 of this chapter, such regulations shall also apply.

(Ord. of 8-2-2017, § 1(2.7.2))

#### A. Permitted Uses

The following uses are permitted as of right under this code:

- 1. Agricultural Activities
  - a. Keeping of livestock; see section 4.2
  - b. Keeping of poultry/pigeons; see section 4.2
  - c. Riding academies or stables; see section 4.2
  - d. Urban Community Garden, up to 5 acres; see section 4.2

# 2. Residential

a. Dwelling, single-family (detached)

## 3. Institutional/Public

- a. Golf course or clubhouse, public or private; see section 4.2
- b. Government facilities
- c. Neighborhood or subdivision clubhouse or amenities; see section 4.2
- d. School, public kindergarten, elementary, middle or high schools

## 4. Communications – Utility

- a. Essential services
- b. Satellite television antenna; see section 4.2

# 5. Wireless Telecommunications

b. Carrier on Wheels (declared emergency); see section 4.2

## B. Special Administrative Uses

The following uses are permitted only with administrative approval:

- 1. Agricultural
  - a. Urban, community garden, over 5 acres

#### 2. Residential

a. Home occupation, no customer contact; see section 4.2

### 3. Commercial

- a. Farmer's market, temporary/seasonal; see section 4.2
- b. Temporary outdoor retail sales; see section 4.2
- c. Temporary outdoor sales or events, seasonal; see section 4.2
- d. Temporary produce stand; see section 4.2
- e. Temporary trailer, as home sales office or construction trailer; see section 4.2

# 4. Wireless Telecommunications

- a. Attached wireless telecommunication facility used for non-residential purposes (prohibited if used as residential)
- b. Carrier on wheels (non-emergency or event, no more than 120 days); see section 4.2
- c. Small cell installations (new support structures or collocation) on private property or ROW; see section 4.2

# C. Special Land Use Permit

The following uses are permitted only with a special land use permit:

- 1. Residential
  - a. Home occupation, with customer contact; see section 4.2
  - b. Child care home, 5 or less; see section 4.2
  - c. Convents or monasteries; see section 4.2
  - d. Personal care home, 6 or less; see section 4.2
  - e. Senior housing; see section 4.2

# 2. Institutional/Public

- a. Cemetery, columbarium, mausoleum; see section 4.2
- b. Places of worship; see section 4.2
- c. Recreation club; see section 4.2
- d. School, private kindergarten, elementary, middle or high schools; see section 4.2
- e. Swimming pools, commercial; see section 4.2

# 3. Commercial

- a. Adult daycare facility, up to 6; see section 4.2
- b. Child day care facility, up to 6; see section 4.2
- c. Kennel, noncommercial

# 4. Communication – Utility

a. Amateur radio service or antenna; see section 4.2

# 5. Wireless Telecommunication

a. New support structure from 51 feet to 150 feet; see section 4.2

# D. Permitted Accessory

The following uses are permitted as accessory only to a principal use:

- 1. Residential
  - a. Accessory uses or structures

- b. Dwelling, single-family, accessory (guesthouse, in-law suite); see section 4.2
- 2. Institutional/Public
  - a. Educational use, private; see section 4.2
  - b. Tennis courts, swimming pools, play or recreation areas, community; see section 4.2
- 3. Commercial
  - a. Fitness center

# DIVISION 8. R-60 (RESIDENTIAL SMALL LOT-60) DISTRICT

# Sec. 2.8.2. Permitted and special land uses.

Permitted uses and uses requiring special land use permits shall be as provided in Table 4.1 below. In cases where a use is permitted but there are supplemental use regulations for that use specified in article 4 of this chapter, such regulations shall also apply.

(Ord. of 8-2-2017, § 1(2.8.2))

#### A. Permitted Uses

The following uses are permitted as of right under this code:

- 1. Agricultural Activities
  - a. Keeping of livestock; see section 4.2
  - b. Keeping of poultry/pigeons; see section 4.2
  - c. Riding academies or stables; see section 4.2
  - d. Urban Community Garden, up to 5 acres; see section 4.2
- 2. Residential
  - a. Dwelling, cottage home
  - b. Dwelling, single-family (detached)
- 3. Institutional/Public
  - a. Golf course or clubhouse, public or private; see section 4.2
  - b. Government facilities
  - c. Neighborhood or subdivision clubhouse or amenities; see section 4.2
  - d. School, public kindergarten, elementary, middle or high schools
- 4. Communications Utility
  - a. Essential services
  - b. Satellite television antenna; see section 4.2
- 5. Wireless Telecommunications
  - a. Carrier on Wheels (declared emergency); see section 4.2

## B. Special Administrative Uses

The following uses are permitted only with administrative approval:

- 1. Agricultural
  - a. Urban, community garden, over 5 acres
- 2. Residential
  - a. Home occupation, no customer contact; see section 4.2
- 3. Commercial
  - a. Farmer's market, temporary/seasonal; see section 4.2
  - b. Temporary outdoor retail sales; see section 4.2
  - c. Temporary outdoor sales or events, seasonal; see section 4.2
  - d. Temporary produce stand; see section 4.2
  - e. Temporary trailer, as home sales office or construction trailer; see section 4.2
- 4. Wireless Telecommunications
  - a. Attached wireless telecommunication facility used for non-residential purposes (prohibited if used as residential)
  - b. Carrier on wheels (non-emergency or event, no more than 120 days); see section 4.2
  - Small cell installations (new support structures or collocation) on private property or ROW; see section 4.2

## C. Special Land Use Permit

The following uses are permitted only with a special land use permit:

- 1. Residential
  - a. Home occupation, with customer contact; see section 4.2
  - b. Child care home, 5 or less; see section 4.2
  - c. Convents or monasteries; see section 4.2
  - d. Personal care home, 6 or less; see section 4.2
  - e. Senior housing; see section 4.2
- 2. Institutional/Public
  - a. Cemetery, columbarium, mausoleum; see section 4.2
  - b. Places of worship; see section 4.2
  - c. Recreation club; see section 4.2
  - d. School, private kindergarten, elementary, middle or high schools; see section 4.2
  - e. Swimming pools, commercial; see section 4.2
- 3. Commercial
  - a. Adult daycare facility, up to 6; see section 4.2
  - b. Child day care facility, up to 6; see section 4.2
- 4. Communication Utility
  - a. Amateur radio service or antenna; see section 4.2
- 5. Wireless Telecommunication
  - a. New support structure from 51 feet to 150 feet; see section 4.2

# D. Permitted Accessory

The following uses are permitted as accessory only to a principal use:

- 1. Residential
  - a. Accessory uses or structures
  - b. Dwelling, single-family, accessory (guesthouse, in-law suite); see section 4.2
- 2. Institutional/Public
  - a. Educational use, private; see section 4.2
  - b. Tennis courts, swimming pools, play or recreation areas, community; see section 4.2

#### 3. Commercial

a. Fitness center

# DIVISION 9. MHP (MOBILE HOME PARK) DISTRICT

# Sec. 2.9.2. Permitted and special land uses.

Permitted uses and uses requiring special land use permits shall be as provided in Table 4.1 below. In cases where a use is permitted but there are supplemental use regulations for that use specified in article 4 of this chapter, such regulations shall also apply.

(Ord. of 8-2-2017, § 1(2.9.2))

#### A. Permitted Uses

The following uses are permitted as of right under this code:

- 1. Agricultural Activities
  - a. Keeping of livestock; see section 4.2
  - b. Keeping of poultry/pigeons; see section 4.2
  - c. Riding academies or stables; see section 4.2
  - d. Urban Community Garden, up to 5 acres; see section 4.2

## 2. Residential

- a. Dwelling, mobile home; see section 4.2
- b. Dwelling, single-family (detached)
- c. Mobile home park

# 3. Institutional/Public

- a. Golf course or clubhouse, public or private; see section 4.2
- b. Government facilities
- c. Neighborhood or subdivision clubhouse or amenities; see section 4.2
- d. School, public kindergarten, elementary, middle or high schools

#### 4. Commercial

- a. Adult daycare center, 7 or more; see section 4.2
- b. Child day care center (kindergarten), 7 or more

# 5. Communications – Utility

- a. Essential services
- b. Satellite television antenna; see section 4.2

## 6. Wireless Telecommunications

a. Carrier on Wheels (declared emergency); see section 4.2

# B. Special Administrative Uses

The following uses are permitted only with administrative approval:

- 1. Agricultural
  - a. Urban, community garden, over 5 acres

## 2. Residential

a. Home occupation, no customer contact; see section 4.2

## 3. Commercial

- a. Farmer's market, temporary/seasonal; see section 4.2
- b. Temporary outdoor retail sales; see section 4.2
- c. Temporary produce stand; see section 4.2
- d. Temporary trailer, as home sales office or construction trailer; see section 4.2

#### 4. Wireless Telecommunications

- a. Carrier on wheels (non-emergency or event, no more than 120 days); see section 4.2
- b. Small cell installations (new support structures or collocation) on private property or ROW; see section 4.2

## C. Special Land Use Permit

The following uses are permitted only with a special land use permit:

- 1. Residential
  - a. Home occupation, with customer contact; see section 4.2
  - b. Senior housing; see section 4.2

# 2. Institutional/Public

- a. School, private kindergarten, elementary, middle or high schools; see section 4.2
- b. Swimming pools, commercial; see section 4.2

# 3. Communication – Utility

b. Amateur radio service or antenna; see section 4.2

# D. Permitted Accessory

The following uses are permitted as accessory only to a principal use:

- 1. Residential
  - a. Accessory uses or structures

### 2. Institutional/Public

a. Tennis courts, swimming pools, play or recreation areas, community; see section 4.2

#### a. Fitness center

# DIVISION 10. RNC (RESIDENTIAL NEIGHBORHOOD CONSERVATION) DISTRICT

# Sec. 2.10.3. Permitted and special land uses.

Permitted uses and uses requiring special land use permits shall be as provided in Table 4.1 below. In cases where a use is permitted but there are supplemental use regulations for that use specified in article 4 of this chapter, such regulations shall also apply.

(Ord. of 8-2-2017, § 1(2.10.3))

#### A. Permitted Uses

The following uses are permitted as of right under this code:

- 1. Agricultural Activities
  - a. Keeping of livestock; see section 4.2
  - b. Keeping of poultry/pigeons; see section 4.2
  - c. Riding academies or stables; see section 4.2
  - d. Urban Community Garden, up to 5 acres; see section 4.2

#### 2. Residential

- a. Dwelling, cottage home
- b. Dwelling, single-family (detached)
- c. Dwelling; three family; see section 4.2
- d. Dwelling, townhouse; see section 4.2
- e. Dwelling, two-family; see section 4.2

## 3. Institutional/Public

- a. Golf course or clubhouse, public or private; see section 4.2
- b. Government facilities
- c. Neighborhood or subdivision clubhouse or amenities; see section 4.2
- d. School, public kindergarten, elementary, middle or high schools

# 4. Communications – Utility

- a. Essential services
- b. Satellite television antenna; see section 4.2

# 5. Wireless Telecommunications

- a. Attached wireless telecommunication facility; see section 4.2
- b. Carrier on Wheels (declared emergency); see section 4.2

# B. Special Administrative Uses

The following uses are permitted only with administrative approval:

- 1. Agricultural
  - a. Urban, community garden, over 5 acres

#### 2. Residential

a. Home occupation, no customer contact; see section 4.2

## 3. Commercial

- a. Farmer's market, temporary/seasonal; see section 4.2
- b. Temporary outdoor retail sales; see section 4.2
- c. Temporary outdoor sales or events, seasonal; see section 4.2
- d. Temporary produce stand; see section 4.2
- e. Temporary trailer, as home sales office or construction trailer; see section 4.2

### 4. Wireless Telecommunications

- a. Attached wireless telecommunication facility used for non-residential purposes (prohibited if used as residential)
- b. Carrier on wheels (non-emergency or event, no more than 120 days); see section 4.2
- Small cell installations (new support structures or collocation) on private property or ROW; see section 4.2

### C. Special Land Use Permit

The following uses are permitted only with a special land use permit:

- 1. Residential
  - a. Home occupation, with customer contact; see section 4.2
  - b. Child care home, 5 or less; see section 4.2
  - c. Convents or monasteries; see section 4.2
  - d. Personal care home, 6 or less; see section 4.2
  - e. Senior housing; see section 4.2

# 2. Institutional/Public

- a. Places of worship; see section 4.2
- b. Recreation club; see section 4.2
- c. School, private kindergarten, elementary, middle or high schools; see section 4.2
- d. Swimming pools, commercial; see section 4.2

### 3. Commercial

- a. Adult daycare facility, up to 6; see section 4.2
- b. Child day care facility, up to 6; see section 4.2

## D. Permitted Accessory

The following uses are permitted as accessory only to a principal use:

- 1. Residential
  - a. Accessory uses or structures
  - b. Dwelling, single-family, accessory (guesthouse, in-law suite); see section 4.2

# 2. Institutional/Public

- a. Educational use, private; see section 4.2
- b. Tennis courts, swimming pools, play or recreation areas, community; see section 4.2

#### 3. Commercial

a. Fitness center

# Sec. 2.10.7. Minimum lot width; minimum lot size; building setback; street width; and private drive width requirements.

- A. The following standards shall apply to all single-family detached dwellings, other than condominiums and fee simple condominiums, located in RNC (Residential Neighborhood Conservation) District:
  - Maximum density: Eight dwelling units per acre of total land area, excluding undevelopable areas as identified in section 2.10.5.B.
  - 2. Minimum lot width: At least 60 feet as measured at the required front building setback line; except for a lot on a cul-de-sac, which lot shall have a minimum width of 35 feet.
  - 3. Minimum lot area: 6,000 square feet, except that each lot on the periphery of a development within property zoned RNC (Residential Neighborhood Conservation) District that abuts adjacent property zoned and used for single-family residential purposes shall contain a lot area that is at least 80 percent of the minimum lot area required by the adjoining residential zoning.
  - 4. Minimum building setback adjacent to public or private streets:
    - a. From thoroughfares: 30 feet.
    - b. From arterials: 30 feet.
    - c. From collector streets: 30 feet.
    - d. From local streets: 20 feet.
  - 5. Minimum interior lot side building setback: 7½ (7.5) feet.
  - Minimum periphery lot side building setback: Lots on the periphery of any RNC (Residential Neighborhood Conservation) District development shall maintain a minimum 20-foot side yard setback from any adjacent parcel located outside of the boundary of such development.
  - 7. Minimum rear building setback: 20 feet.
- B. The following standards shall apply to single-family detached condominiums and fee simple condominiums located in RNC (Residential Neighborhood Conservation) District:
  - 1. Maximum density: Eight dwelling units per acre on total land area, excluding undevelopable areas as identified in section 2.10.5.B.
  - 2. Minimum building setback from all peripheral property lines: 20 feet, except that when a peripheral property line adjoins a public or private street, the building setback shall be as required in section 2.10.7.A.4.
  - 3. Minimum distance between building structures: 15 feet.
  - 4. Minimum building setback from a private drive or private street: Ten feet, except that where a garage door or carport entrance faces the street, in which case the minimum setback shall be 20 feet. The building setback shall be measured from back of curb, or, where a sidewalk is provided, from back of sidewalk.

- 5. Minimum travel lane width, private drive or private streets internal to the development: 24 feet. Where on-street parking is provided, it shall be provided in the form of a parking lane located between the travel lane and the curb, which lane shall be no less than ten feet wide, measured from the edge of the travel lane to front of curb.
- 6. Sidewalks shall be provided on both sides of private drives or private streets that are internal to the development, as provided for in chapter 14 of this Code.
- 7. Street tree species shall cause minimal interference with underground utilities, subject to approval by the city arborist.
- 8. Driveways shall be a minimum of 20 feet long, measured from back of curb or, where sidewalks are provided, from the back of sidewalk, in order to prevent vehicular encroachment on areas intended for vehicular or pedestrian circulation.
- 9. A public access and utility easement for electric, gas, telephone, and cable television utilities, in the form of a joint utility trench, shall be located on each side of the internal private streets or internal private drives, and shall be a minimum width of six feet, five inches.
- C. The following standards shall apply to all single-family detached dwellings, other than condominiums and fee simple condominiums, located in RNC (Residential Neighborhood Conservation) District:
- Maximum density: Four dwelling units per acre on total land area excluding undevelopable areas as identified in section 2.10.5.B.
- Minimum lot width: At least 60 feet as measured at the required front building setback line, except for a lot on a cul-de-sac, which lot shall have a minimum width of 35 feet.
- 3. Minimum lot area: 8,000 square feet, except that each lot on the periphery of a development within property zoned RNC (Residential Neighborhood Conservation) District that abuts adjacent property zoned and used for single-family residential purposes shall contain a lot area that is at least 80 percent of the minimum lot area required by the adjoining residential zoning.
- 4. Minimum building setback adjacent to public or private streets:
- a. From thoroughfares: 30 feet.
- b. From arterials: 30 feet.
- c. From collector streets: 30 feet.
- d. From local streets: 20 feet.
- 5. Minimum interior lot side building setback: 7½ (7.5) feet.
- 6. Minimum periphery lot side building setback: Lots on the periphery of any RNC (Residential Neighborhood Conservation) District development shall maintain a minimum 20-foot side yard setback from any adjacent parcel located outside of the boundary of such development.
- 7. Minimum rear building setback: 40 feet.
- D. The following standards shall apply to single-family detached condominiums and fee simple condominiums located in RNC (Residential Neighborhood Conservation) District:
- Maximum density: Four dwelling units per acre on total land area excluding undevelopable areas as
  identified in section 2.10.5.B.
- 2. Minimum building setback from all peripheral property lines: 20 feet, except that when a peripheral property line adjoins a public or private street, the building setback shall be as required in section 2.10.7.A.4.
- 3. Minimum distance between building structures: 15 feet.

- 4. Minimum building setback from a private drive or private street: Ten feet, except that where a garage door or carport entrance faces the street, in which case the minimum setback shall be 20 feet. The building setback shall be measured from back of curb, or, where a sidewalk is provided, from back of sidewalk.
- 5. Minimum travel lane width, private drive or private streets internal to the development: 24 feet. Where onstreet parking is provided, it shall be provided in the form of a parking lane located between the travel lane and the curb, which lane shall be no less than ten feet wide, measured from the edge of the travel lane to front of curb.
- Sidewalks shall be provided on both sides of private drives or private streets that are internal to the development, as provided for in chapter 14 of this Code.
- 7. Street tree species shall cause minimal interference with underground utilities, subject to approval by the city arborist.
- 8. Driveways shall be a minimum of 20 feet long, measured from back of curb or, where sidewalks are provided, from the back of sidewalk, in order to prevent vehicular encroachment on areas intended for vehicular or pedestrian circulation.
- 9. A public access and utility easement for electric, gas, telephone, and cable television utilities, in the form of a joint utility trench, shall be located on each side of the internal private streets or internal private drives, and shall be a minimum width of six feet, five inches.

(Ord. of 8-2-2017, § 1(2.10.7)) [TMOD-22-001]

# Sec. 2.10.11. Off-street parking requirements.

Minimum off-street parking requirements for uses and structures authorized and permitted in the RNC (Residential Neighborhood Conservation) District are as follows:

- A. Detached single-family dwelling: Three spaces.
- B. Reserved.
- C. Personal care home, group: Four spaces.
- D. Child caring care institution, group: Four spaces.
- E. Reserved.
- F. Child daycare facility: Three spaces.
- G. Convent or monastery: One space for each 200 square feet of floor area within the principal structure.
- H. Neighborhood recreation club: One space for each five club members but in no case less than ten spaces.
- I. Place of worship: Where fixed seats are used, one space for each three seats in the largest assembly room used for public worship, or, where fixed seats are not utilized, one space for each 25 square feet of floor space in the largest assembly room used for public worship.
- J. Private elementary, middle and high school:
  - 1. Elementary and middle school: Two spaces for each classroom.
  - 2. High school: Five spaces for each classroom.
- K. Other uses: One space for each 200 square feet of floor area within the principal structure.

(Ord. of 8-2-2017, § 1(2.10.11))

# DIVISION 12. RSM (SMALL LOT RESIDENTIAL MIX) DISTRICT

# Sec. 2.12.2. Permitted and special land uses.

Permitted uses and uses requiring special land use permits shall be as provided in Table 4.1 below. In cases where a use is permitted but there are supplemental use regulations for that use specified in article 4 of this chapter, such regulations shall also apply.

(Ord. of 8-2-2017, § 1(2.12.2))

#### A. Permitted Uses

The following uses are permitted as of right under this code:

- 1. Agricultural Activities
  - a. Urban Community Garden, up to 5 acres; see section 4.2
- 2. Residential
  - a. Dwelling, cottage home; see section 4.2
  - b. Dwelling, single-family (attached)
  - c. Dwelling, single-family (detached)
  - d. Dwelling, three-family
  - e. Dwelling, townhouse; see section 4.2
  - f. Dwelling, two family
  - g. Dwelling, urban single-family; see section 4.2
- 3. Institutional/Public
  - a. Golf course or clubhouse, public or private; see section 4.2
  - b. Government facilities
  - c. Neighborhood or subdivision clubhouse or amenities; see section 4.2
  - d. School, public kindergarten, elementary, middle or high schools
- 4. Communications Utility
  - a. Essential services
  - b. Satellite television antenna; see section 4.2
- 5. Wireless Telecommunications
  - a. Carrier on Wheels (declared emergency); see section 4.2
- B. Special Administrative Uses

The following uses are permitted only with administrative approval:

- 1. Agricultural
  - a. Urban, community garden, over 5 acres
- 2. Residential
  - a. Home occupation, no customer contact; see section 4.2

## 3. Commercial

- a. Farmer's market, temporary/seasonal; see section 4.2
- b. Temporary outdoor retail sales; see section 4.2
- c. Temporary outdoor sales or events, seasonal; see section 4.2
- d. Temporary produce stand; see section 4.2
- e. Temporary trailer, as home sales office or construction trailer; see section 4.2

#### 4. Wireless Telecommunications

- a. Attached wireless telecommunication facility used for non-residential purposes (prohibited if used as residential)
- b. Carrier on wheels (non-emergency or event, no more than 120 days); see section 4.2
- c. Small cell installations (new support structures or collocation) on private property or ROW; see section 4.2

## C. Special Land Use Permit

The following uses are permitted only with a special land use permit:

- 1. Residential
  - a. Bed and breakfast establishment; see section 4.2
  - b. Home occupation, with customer contact; see section 4.2
  - c. Child care home, 5 or less; see section 4.2
  - d. Convents or monasteries; see section 4.2
  - e. Personal care home, 6 or less; see section 4.2
  - f. Personal care home, 7 or more; see section 4.2
  - g. Senior housing; see section 4.2

# 2. Institutional/Public

- a. Cemetery, columbarium, mausoleum; see section 4.2
- b. Places of worship; see section 4.2
- c. Recreation club; see section 4.2
- d. School, private kindergarten, elementary, middle or high schools; see section 4.2
- e. Swimming pools, commercial; see section 4.2

## 3. Commercial

- a. Adult daycare facility, up to 6; see section 4.2
- b. Child day care facility, up to 6; see section 4.2

# 4. Communication – Utility

a. Amateur radio service or antenna; see section 4.2

### 5. Wireless Telecommunication

a. New support structure from 51 feet to 150 feet; see section 4.2

# D. Permitted Accessory

The following uses are permitted as accessory only to a principal use:

# 1. Residential

a. Accessory uses or structures

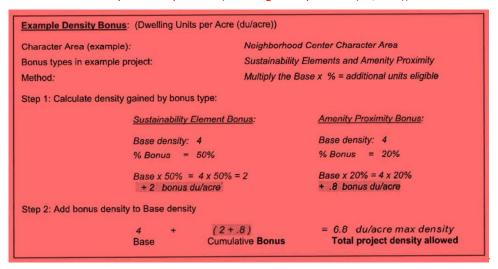
- b. Dwelling, single-family, accessory (guesthouse, in-law suite); see section 4.2
- 2. Institutional/Public
  - a. Educational use, private; see section 4.2
  - b. Tennis courts, swimming pools, play or recreation areas, community; see section 4.2
- 3. Commercial
  - a. Fitness center

## Sec. 2.12.5. Density and location criteria.

- A. The maximum allowed dwelling unit density in the RSM District before application of any bonus is 4 dwelling units per acre, and after application of any bonuses is 8 dwelling units per acre.B. Density determination of each RSM (Small Lot Residential Mix) property:
  - 1. Existing RSM properties: For existing properties converted to RSM (Small Lot Residential Mix) District classification at the effective date of the ordinance from which this chapter is derived:
    - a. Where conditions of zoning regulating density have been attached to the property, maximum density shall remain as established in such conditions.
    - b. Where no conditions of zoning regulating density have been attached to the property, maximum density shall be the Base Max described in Table 2.5 unless administratively reviewed and approved for bonus increases, according to the criteria set forth in subsection C. of this section.
  - New RSM properties: For property rezoned to the RSM (Small Lot Residential Mix) District classification
    after the effective date of the ordinance from which this chapter is derived, density shall be established
    by the City Council at the time of approval, based upon the criteria set forth in subsection C. of this
    section.
- C. Density bonus eligibility and calculations. Density bonuses are allowed only for subdivisions, as defined in this chapter, and are expressly not allowed for individual infill lots. The maximum allowed density on RSM (Small Lot Residential Mix) District zoned property may be increased above the Base Max by application of density bonuses as indicated by Table 2.6, and may be accumulated if eligible. An example of how allowable density bonuses are calculated is shown in the example at the end of Table 2.6. In no case shall density exceed the bonus maximum established by Table 2.5.

Table 2.6. Residential Density Bonus Eligibility and Percent, with Example Calculation

## Example Density Bonus: (Dwelling Units per Acre (du/acre))



(Ord. of 8-2-2017, § 1(2.12.5))

# DIVISION 13. MR-1 (MEDIUM DENSITY RESIDENTIAL-1) DISTRICT

# Sec. 2.13.2. Permitted and special land uses.

Permitted uses and uses requiring special land use permits shall be as provided in Table 4.1 below. In cases where a use is permitted but there are supplemental use regulations for that use specified in article 4 of this chapter, such regulations shall also apply.

(Ord. of 8-2-2017, § 1(2.13.2))

#### A. Permitted Uses

The following uses are permitted as of right under this code:

- 1. Agricultural Activities
  - a. Urban Community Garden, up to 5 acres; see section 4.2

# 2. Residential

- a. Dwelling, cottage home; see section 4.2
- b. Dwelling, multifamily
- c. Dwelling, single-family (attached)
- d. Dwelling, single-family (detached)
- e. Dwelling, three-family
- f. Dwelling, townhouse; see section 4.2
- g. Dwelling, two family
- h. Dwelling, urban single-family; see section 4.2
- i. Live/work unit; see section 4.2
- j. Nursing care facility or hospice

## 3. Institutional/Public

- a. Government facilities
- b. Library or museum
- c. Neighborhood or subdivision clubhouse or amenities; see section 4.2
- d. School, public kindergarten, elementary, middle or high schools

## 4. Commercial

- a. Adult daycare center, 7 or more; see section 4.2
- b. Child day care center, up to 6; see section 4.2
- c. Child day care facility, 7 or more; see section 4.2

# 5. Communications - Utility

- a. Essential services
- b. Satellite television antenna; see section 4.2

### 6. Wireless Telecommunications

- a. Attached wireless telecommunication facility; see section 4.2
- b. Carrier on Wheels (declared emergency); see section 4.2

# B. Special Administrative Uses

The following uses are permitted only with administrative approval:

- 1. Agricultural
  - a. Urban, community garden, over 5 acres

# 2. Residential

a. Home occupation, no customer contact; see section 4.2

#### Commercial

- a. Farmer's market, temporary/seasonal; see section 4.2
- b. Temporary outdoor retail sales; see section 4.2
- c. Temporary produce stand; see section 4.2
- d. Temporary trailer, as home sales office or construction trailer; see section 4.2

## 4. Wireless Telecommunications

- a. Carrier on wheels (non-emergency or event, no more than 120 days); see section 4.2
- Small cell installations (new support structures or collocation) on private property or ROW; see section 4.2

# C. Special Land Use Permit

The following uses are permitted only with a special land use permit:

- 1. Residential
  - a. Bed and breakfast establishment; see section 4.2
  - b. Boarding/rooming house
  - c. Fraternity house or sorority house

- d. Home occupation, with customer contact; see section 4.2
- e. Convents or monasteries; see section 4.2
- f. Personal care home, 6 or less; see section 4.2
- g. Personal care home, 7 or more; see section 4.2
- h. Senior housing; see section 4.2
- i. Shelter for homeless persons for no more than 6 persons; see section 4.2
- j. Short term vacation rental
- k. Traditional housing facilities, 7-20; see section 4.2

## 2. Institutional/Public

- a. Cemetery, columbarium, mausoleum; see section 4.2
- b. Cultural facilities
- c. Places of worship; see section 4.2
- d. Recreation club; see section 4.2
- e. School, private kindergarten, elementary, middle or high schools; see section 4.2
- f. School, vocational; see section 4.2
- g. Swimming pools, commercial; see section 4.2

# 3. Commercial

- a. Adult daycare facility, up to 6; see section 4.2
- b. Dog day care; see section 4.2

# D. Permitted Accessory

The following uses are permitted as accessory only to a principal use:

- 1. Residential
  - a. Accessory uses or structures
  - b. Dwelling, single-family, accessory (guesthouse, in-law suite); see section 4.2

## 2. Institutional/Public

- a. Educational use, private; see section 4.2
- b. Tennis courts, swimming pools, play or recreation areas, community; see section 4.2

- a. Art gallery
- b. Banks, credit unions or other similar financial institutions
- c. Barber shop/beauty salon or similar establishments
- d. Building or construction office
- e. Coin laundry
- f. Dog grooming; see section 4.2
- g. Dry cleaning agencies, pressing establishments, or laundry pick-up stations
- h. Fitness center
- i. Office, medical
- j. Office, professional
- k. Personal services establishment
- I. Restaurants (non drive-thru)
- m. Retail, 5,000 sf or less (with the exception of small box discount stores)

# DIVISION 14. MR-2 (MEDIUM DENSITY RESIDENTIAL-2) DISTRICT

# Sec. 2.14.2. Permitted and special land uses.

Permitted uses and uses requiring special land use permits shall be as provided in Table 4.1 below. In cases where a use is permitted but there exist supplemental use regulations for that use specified in article 4 of this chapter, such regulations shall also apply.

(Ord. of 8-2-2017, § 1(2.14.2))

## A. Permitted Uses

The following uses are permitted as of right under this code:

- 1. Agricultural Activities
  - a. Urban Community Garden, up to 5 acres; see section 4.2

## 2. Residential

- a. Boarding/rooming house
- b. Dwelling, cottage home; see section 4.2
- c. Dwelling, multifamily
- d. Dwelling, single-family (attached)
- e. Dwelling, single-family (detached)
- f. Dwelling, three-family
- g. Dwelling, townhouse; see section 4.2
- h. Dwelling, two family
- i. Dwelling, urban single-family; see section 4.2
- j. Fraternity house or sorority house
- k. Live/work unit; see section 4.2
- Nursing care facility or hospice

## 3. Institutional/Public

- a. Government facilities
- b. Library or museum
- c. Neighborhood or subdivision clubhouse or amenities; see section 4.2
- d. School, public kindergarten, elementary, middle or high schools

# 4. Commercial

- a. Adult daycare center, 7 or more; see section 4.2
- b. Child day care center, up to 6; see section 4.2
- c. Child day care facility, 7 or more; see section 4.2

### 5. Communications – Utility

a. Essential services

- b. Satellite television antenna; see section 4.2
- 6. Wireless Telecommunications
  - a. Attached wireless telecommunication facility; see section 4.2
  - b. Carrier on Wheels (declared emergency); see section 4.2

# B. Special Administrative Uses

The following uses are permitted only with administrative approval:

- 1. Agricultural
  - a. Urban, community garden, over 5 acres
- 2. Residential
  - a. Home occupation, no customer contact; see section 4.2
- 3. Commercial
  - a. Farmer's market, temporary/seasonal; see section 4.2
  - b. Temporary outdoor retail sales; see section 4.2
  - c. Temporary produce stand; see section 4.2
  - d. Temporary trailer, as home sales office or construction trailer; see section 4.2
- 4. Wireless Telecommunications
  - a. Carrier on wheels (non-emergency or event, no more than 120 days); see section 4.2
  - Small cell installations (new support structures or collocation) on private property or ROW; see section 4.2

# C. Special Land Use Permit

The following uses are permitted only with a special land use permit:

- 1. Residential
  - a. Bed and breakfast establishment; see section 4.2
  - b. Home occupation, with customer contact; see section 4.2
  - c. Convents or monasteries; see section 4.2
  - d. Personal care home, 6 or less; see section 4.2
  - e. Personal care home, 7 or more; see section 4.2
  - f. Senior housing; see section 4.2
  - g. Shelter for homeless persons for no more than 6 persons; see section 4.2
  - h. Shelter for homeless persons 7-20; see section 4.2
  - i. Traditional housing facilities, 7-20; see section 4.2
- 2. Institutional/Public
  - a. Cemetery, columbarium, mausoleum; see section 4.2
  - b. Cultural facilities
  - c. Places of worship; see section 4.2
  - d. Recreation club; see section 4.2
  - e. School, private kindergarten, elementary, middle or high schools; see section 4.2
  - f. School, vocational; see section 4.2
  - g. Swimming pools, commercial; see section 4.2

#### 3. Commercial

- a. Adult daycare facility, up to 6; see section 4.2
- b. Dog day care; see section 4.2

## D. Permitted Accessory

The following uses are permitted as accessory only to a principal use:

- 1. Residential
  - a. Accessory uses or structures
  - b. Dwelling, single-family, accessory (guesthouse, in-law suite); see section 4.2

# 2. Institutional/Public

- a. Educational use, private; see section 4.2
- b. Tennis courts, swimming pools, play or recreation areas, community; see section 4.2

### 3. Commercial

- a. Art gallery
- b. Banks, credit unions or other similar financial institutions
- c. Barber shop/beauty salon or similar establishments
- d. Building or construction office
- e. Coin laundry
- f. Dog grooming; see section 4.2
- g. Dry cleaning agencies, pressing establishments, or laundry pick-up stations
- h. Fitness center
- i. Office, medical
- j. Office, professional
- k. Personal services establishment
- I. Restaurants (non drive-thru)
- m. Retail, 5,000 sf or less (with the exception of small box discount stores)

# DIVISION 15. HR-1 (HIGH DENSITY RESIDENTIAL-1) DISTRICT

# Sec. 2.15.2. Permitted and special land uses.

Permitted uses and uses requiring special land use permits shall be as provided in Table 4.1 below. In cases where a use is permitted but there are supplemental use regulations for that use specified in article 4 of this chapter, such regulations shall also apply.

(Ord. of 8-2-2017, § 1(2.15.2))

## A. Permitted Uses

The following uses are permitted as of right under this code:

- 1. Agricultural Activities
  - a. Urban Community Garden, up to 5 acres; see section 4.2

## 2. Residential

- a. Boarding/rooming house
- b. Dwelling, apartment
- c. Dwelling, cottage home; see section 4.2
- d. Dwelling, multifamily
- e. Dwelling, single-family (attached)
- f. Dwelling, single-family (detached)
- g. Dwelling, three-family
- h. Dwelling, townhouse; see section 4.2
- i. Dwelling, two family
- j. Dwelling, urban single-family; see section 4.2
- k. Fraternity house or sorority house
- I. Live/work unit; see section 4.2

# 3. Institutional/Public

- a. Government facilities
- b. Library or museum
- c. Neighborhood or subdivision clubhouse or amenities; see section 4.2
- d. School, public kindergarten, elementary, middle or high schools

### 4. Commercial

- a. Adult daycare center, 7 or more; see section 4.2
- b. Child day care center, up to 6; see section 4.2
- c. Child day care facility, 7 or more; see section 4.2
- d. Personal services establishment

## 5. Communications – Utility

- a. Essential services
- b. Satellite television antenna; see section 4.2

# 6. Wireless Telecommunications

- a. Attached wireless telecommunication facility; see section 4.2
- b. Carrier on Wheels (declared emergency); see section 4.2

# B. Special Administrative Uses

The following uses are permitted only with administrative approval:

- 1. Agricultural
  - a. Urban, community garden, over 5 acres

## 2. Residential

a. Home occupation, no customer contact; see section 4.2

- a. Farmer's market, temporary/seasonal; see section 4.2
- b. Temporary outdoor retail sales; see section 4.2
- c. Temporary produce stand; see section 4.2
- d. Temporary trailer, as home sales office or construction trailer; see section 4.2

#### 4. Wireless Telecommunications

- a. Carrier on wheels (non-emergency or event, no more than 120 days); see section 4.2
- Small cell installations (new support structures or collocation) on private property or ROW; see section 4.2

# C. Special Land Use Permit

The following uses are permitted only with a special land use permit:

- 1. Residential
  - a. Bed and breakfast establishment; see section 4.2
  - b. Home occupation, with customer contact; see section 4.2
  - c. Personal care home, 6 or less; see section 4.2
  - d. Personal care home, 7 or more; see section 4.2
  - e. Senior housing; see section 4.2
  - f. Shelter for homeless persons for no more than 6 persons; see section 4.2
  - g. Shelter for homeless persons 7-20; see section 4.2
  - h. Traditional housing facilities, 7-20; see section 4.2

## 2. Institutional/Public

- a. Cemetery, columbarium, mausoleum; see section 4.2
- b. Cultural facilities
- c. Places of worship; see section 4.2
- d. Recreation club; see section 4.2
- e. School, private kindergarten, elementary, middle or high schools; see section 4.2
- f. School, vocational; see section 4.2
- g. Swimming pools, commercial; see section 4.2

# 3. Commercial

- a. Adult daycare facility, up to 6; see section 4.2
- b. Dog day care; see section 4.2

## D. Permitted Accessory

The following uses are permitted as accessory only to a principal use:

- 1. Residential
  - a. Accessory uses or structures

# 2. Institutional/Public

- a. Educational use, private; see section 4.2
- b. Tennis courts, swimming pools, play or recreation areas, community; see section 4.2

- a. Art gallery
- b. Banks, credit unions or other similar financial institutions
- c. Barber shop/beauty salon or similar establishments
- d. Building or construction office
- e. Coin laundry

- f. Dog grooming; see section 4.2
- g. Dry cleaning agencies, pressing establishments, or laundry pick-up stations
- h. Fitness center
- i. Office, medical
- j. Office, professional
- k. Restaurants (non drive-thru)
- I. Retail, 5.000 sf or less (with the exception of small box discount stores)

# DIVISION 16. HR-2 (HIGH DENSITY RESIDENTIAL-2) DISTRICT

# Sec. 2.16.2. Permitted and special land uses.

Permitted uses and uses requiring special land use permits shall be as provided in Table 4.1 below. In cases where a use is permitted but there are supplemental use regulations for that use specified in article 4 of this chapter, such regulations shall also apply.

(Ord. of 8-2-2017, § 1(2.16.2))

## A. Permitted Uses

The following uses are permitted as of right under this code:

- 1. Agricultural Activities
  - a. Urban Community Garden, up to 5 acres; see section 4.2

#### 2. Residential

- a. Boarding/rooming house
- b. Dwelling, apartment
- c. Dwelling, cottage home; see section 4.2
- d. Dwelling, multifamily
- e. Dwelling, single-family (attached)
- f. Dwelling, single-family (detached)
- g. Dwelling, three-family
- h. Dwelling, townhouse; see section 4.2
- i. Dwelling, two family
- j. Dwelling, urban single-family; see section 4.2
- k. Fraternity house or sorority house
- I. Live/work unit; see section 4.2

## 3. Institutional/Public

- a. Government facilities
- b. Library or museum
- c. Neighborhood or subdivision clubhouse or amenities; see section 4.2
- d. School, public kindergarten, elementary, middle or high schools

- a. Adult daycare center, 7 or more; see section 4.2
- b. Child day care center, up to 6; see section 4.2
- c. Child day care facility, 7 or more; see section 4.2

## d. Personal services establishment

## 5. Communications – Utility

- a. Essential services
- b. Satellite television antenna; see section 4.2

# 6. Wireless Telecommunications

- a. Attached wireless telecommunication facility; see section 4.2
- b. Carrier on Wheels (declared emergency); see section 4.2

# B. Special Administrative Uses

The following uses are permitted only with administrative approval:

- 1. Agricultural
  - a. Urban, community garden, over 5 acres

## 2. Residential

a. Home occupation, no customer contact; see section 4.2

#### 3. Commercial

- a. Farmer's market, temporary/seasonal; see section 4.2
- b. Temporary outdoor retail sales; see section 4.2
- c. Temporary produce stand; see section 4.2
- d. Temporary trailer, as home sales office or construction trailer; see section 4.2

## 4. Wireless Telecommunications

- a. Carrier on wheels (non-emergency or event, no more than 120 days); see section 4.2
- Small cell installations (new support structures or collocation) on private property or ROW; see section 4.2

# C. Special Land Use Permit

The following uses are permitted only with a special land use permit:

- 1. Residential
  - a. Bed and breakfast establishment; see section 4.2
  - b. Home occupation, with customer contact; see section 4.2
  - c. Personal care home, 6 or less; see section 4.2
  - d. Personal care home, 7 or more; see section 4.2
  - e. Senior housing; see section 4.2
  - f. Shelter for homeless persons for no more than 6 persons; see section 4.2
  - g. Shelter for homeless persons 7-20; see section 4.2
  - h. Traditional housing facilities, 7-20; see section 4.2

## 2. Institutional/Public

- a. Cemetery, columbarium, mausoleum; see section 4.2
- b. Cultural facilities
- c. Places of worship; see section 4.2
- d. Recreation club; see section 4.2
- e. School, private kindergarten, elementary, middle or high schools; see section 4.2

- f. School, vocational; see section 4.2
- g. Swimming pools, commercial; see section 4.2

#### 3. Commercial

- a. Adult daycare facility, up to 6; see section 4.2
- b. Dog day care; see section 4.2

## D. Permitted Accessory

The following uses are permitted as accessory only to a principal use:

- 1. Residential
  - a. Accessory uses or structures
- 2. Institutional/Public
  - a. Educational use, private; see section 4.2
  - b. Tennis courts, swimming pools, play or recreation areas, community; see section 4.2

## 3. Commercial

- a. Art gallery
- b. Banks, credit unions or other similar financial institutions
- c. Barber shop/beauty salon or similar establishments
- d. Building or construction office
- e. Coin laundry
- f. Dog grooming; see section 4.2
- g. Dry cleaning agencies, pressing establishments, or laundry pick-up stations
- h. Fitness center
- i. Office, medical
- i. Office, professional
- k. Restaurants (non drive-thru)
- I. Retail, 5.000 sf or less (with the exception of small box discount stores)

DIVISION 17. HR-3 (HIGH DENSITY RESIDENTIAL-3) DISTRICT

# Sec. 2.17.2. Permitted and special land uses.

Permitted uses and uses requiring special land use permits shall be as provided in Table 4.1 below. In cases where a use is permitted but there exist supplemental use regulations for that use specified in article 4 of this chapter, such regulations shall also apply.

(Ord. of 8-2-2017, § 1(2.17.2))

# A. Permitted Uses

The following uses are permitted as of right under this code:

- 1. Agricultural Activities
  - a. Urban Community Garden, up to 5 acres; see section 4.2
- 2. Residential
  - a. Boarding/rooming house
  - b. Dwelling, apartment

- c. Dwelling, cottage home; see section 4.2
- d. Dwelling, multifamily
- e. Dwelling, single-family (attached)
- f. Dwelling, single-family (detached)
- g. Dwelling, three-family
- h. Dwelling, townhouse; see section 4.2
- i. Dwelling, two family
- j. Dwelling, urban single-family; see section 4.2
- k. Fraternity house or sorority house
- I. Live/work unit; see section 4.2

# 3. Institutional/Public

- a. Government facilities
- b. Library or museum
- c. Neighborhood or subdivision clubhouse or amenities; see section 4.2
- d. School, public kindergarten, elementary, middle or high schools

## 4. Commercial

- a. Adult daycare center, 7 or more; see section 4.2
- b. Child day care center, up to 6; see section 4.2
- c. Child day care facility, 7 or more; see section 4.2
- d. Personal services establishment

# 5. Communications - Utility

- a. Essential services
- b. Satellite television antenna; see section 4.2

#### 6. Wireless Telecommunications

- a. Attached wireless telecommunication facility; see section 4.2
- b. Carrier on Wheels (declared emergency); see section 4.2

#### B. Special Administrative Uses

The following uses are permitted only with administrative approval:

- 1. Agricultural
  - a. Urban, community garden, over 5 acres

## 2. Residential

a. Home occupation, no customer contact; see section 4.2

#### 3. Commercial

- a. Farmer's market, temporary/seasonal; see section 4.2
- b. Temporary outdoor retail sales; see section 4.2
- c. Temporary produce stand; see section 4.2
- d. Temporary trailer, as home sales office or construction trailer; see section 4.2

### 4. Wireless Telecommunications

- a. Carrier on wheels (non-emergency or event, no more than 120 days); see section 4.2
- b. Small cell installations (new support structures or collocation) on private property or ROW; see section 4.2

# C. Special Land Use Permit

The following uses are permitted only with a special land use permit:

- 1. Residential
  - a. Bed and breakfast establishment; see section 4.2
  - b. Home occupation, with customer contact; see section 4.2
  - c. Personal care home, 6 or less; see section 4.2
  - d. Personal care home, 7 or more; see section 4.2
  - e. Senior housing; see section 4.2
  - f. Shelter for homeless persons for no more than 6 persons; see section 4.2
  - g. Shelter for homeless persons 7-20; see section 4.2
  - h. Traditional housing facilities, 7-20; see section 4.2
- 2. Institutional/Public
  - a. Cemetery, columbarium, mausoleum; see section 4.2
  - b. Cultural facilities
  - c. Places of worship; see section 4.2
  - d. Recreation club; see section 4.2
  - e. School, private kindergarten, elementary, middle or high schools; see section 4.2
  - f. School, vocational; see section 4.2
  - g. Swimming pools, commercial; see section 4.2

# 3. Commercial

- a. Adult daycare facility, up to 6; see section 4.2
- b. Dog day care; see section 4.2

# D. Permitted Accessory

The following uses are permitted as accessory only to a principal use:

- 1. Residential
  - a. Accessory uses or structures
- 2. Institutional/Public
  - a. Educational use, private; see section 4.2
  - b. Tennis courts, swimming pools, play or recreation areas, community; see section 4.2

- a. Art gallery
- b. Banks, credit unions or other similar financial institutions
- c. Barber shop/beauty salon or similar establishments
- d. Building or construction office
- e. Coin laundry
- f. Dog grooming; see section 4.2
- g. Dry cleaning agencies, pressing establishments, or laundry pick-up stations
- h. Fitness center

- i. Office, medical
- j. Office, professional
- k. Restaurants (non drive-thru)
- I. Retail, 5.000 sf or less (with the exception of small box discount stores)

# DIVISION 19. MU-1 (MIXED-USE LOW DENSITY) DISTRICT

## Sec. 2.19.3.

Permitted uses and uses requiring special land use permits shall be as provided below. In cases where a use is permitted but there exist supplemental use regulations for that use specified in article 4 of this chapter, such regulations shall also apply.

## A. Permitted Uses

The following uses are permitted as of right under this code:

- 1. Agricultural Activities
  - a. Urban Community Garden, up to 5 acres; see section 4.2

## 2. Residential

- a. Child day care center
- b. Dwelling, multifamily
- c. Dwelling, single-family (attached)
- d. Dwelling, single-family (detached)
- e. Dwelling, three-family
- f. Dwelling, townhouse; see section 4.2
- g. Dwelling, two family
- h. Dwelling, urban single-family; see section 4.2
- i. Live/work unit; see section 4.2
- j. Nursing care facility or hospice

## 3. Institutional/Public

- a. Club, order or lodge, fraternal, non-commercial
- b. Colleges, universities, research and training facilities
- c. Funeral home, mortuary
- d. Government facilities
- e. Library or museum
- f. Neighborhood or subdivision clubhouse or amenities; see section 4.2
- g. Places of worship; see section 4.2
- h. School, public kindergarten, elementary, middle or high schools
- i. School, specialty; see section 4.2
- j. School, vocational; see section 4.2

- a. Adult daycare facility, up to 6; see section 4.2
- b. Animal hospitals, veterinary clinic; see section 4.2
- c. Art gallery

- d. Banks, credit unions or other similar financial institutions
- e. Barber shop/beauty salon or similar establishments
- f. Brewpub/beer growler
- g. Catering establishment
- h. Check cashing establishment, accessory; see section 4.2
- i. Child day care center (kindergarten), 7 or more
- j. Child day care facility, 7 or more; see section 4.2
- k. Clinic, health services
- I. Commercial greenhouse or plant nursery; see section 4.2
- m. Dog day care
- n. Dog grooming
- o. Dry cleaning agencies, pressing establishments or laundry pick-up stations
- p. Farmer's market, permanent; see section 4.2
- q. Fitness center
- r. Kidney dialysis center
- s. Office, medical
- t. Office, professional
- u. Parking, commercial lot; see section 4.2
- v. Parking, commercial garage
- w. Personal services establishment
- x. Recreation, indoor
- y. Restaurants (non drive-thru)
- z. Retail, 5,000 sf or less (with the exception of small box discount stores)
- aa. Retail, over 5,000 sf (with the exception of small box discount stores, see also shopping center)
- bb. Retail warehouses/wholesalers providing sales of merchandise with no outdoor storage
- cc. Shopping center
- dd. Special events facility
- ee. Taxi stand

## 5. Communications – Utility

- a. Essential services
- b. Radio or television broadcasting studio
- c. Satellite television antenna; see section 4.2

#### 6. Wireless Telecommunications

- a. Attached wireless telecommunication facility; see section 4.2
- b. Carrier on Wheels (declared emergency); see section 4.2

#### B. Special Administrative Uses

The following uses are permitted only with administrative approval:

- 1. Agricultural
  - a. Urban, community garden, over 5 acres

### 2. Residential

a. Home occupation, no customer contact; see section 4.2

#### 3. Commercial

- a. Farmer's market, temporary/seasonal; see section 4.2
- b. Temporary outdoor retail sales; see section 4.2
- c. Temporary outdoor sales; seasonal; see section 4.2
- d. Temporary outdoor sales or events, seasonal; see section 4.2
- e. Temporary produce stand; see section 4.2
- f. Temporary trailer, as home sales office or construction trailer; see section 4.2

## 4. Wireless Telecommunications

- a. Carrier on wheels (non-emergency or event, no more than 120 days); see section 4.2
- Small cell installations (new support structures or collocation) on private property or ROW; see section 4.2

## C. Special Land Use Permit

The following uses are permitted only with a special land use permit:

- 1. Residential
  - a. Child care home, 5 or less; see section 4.2
  - b. Child care facility, 6 or more; see section 4.2
  - c. Home occupation, with customer contact; see section 4.2
  - d. Personal care home, 7 or more; see section 4.2
  - e. Senior housing; see section 4.2
  - f. Short Term vacation rental

# 2. Institutional/Public

a. Cultural facilities

### 3. Commercial

- a. Alcohol outlet-package store, primary; see section 4.2
- b. Alcohol outlet -beer and/or wine store, beer growler, primary; see section 4.2
- c. Bus or rail stations or terminals for passengers
- d. Drive-through facilities; see section 4.2
- e. Nightclub or late-night establishment; see section 4.2

# D. Permitted Accessory

The following uses are permitted as accessory only to a principal use:

- 1. Residential
  - a. Accessory uses or structures
  - b. Dormitory
  - c. Dwelling, single-family, accessory (guesthouse, in-law suite); see section 4.2

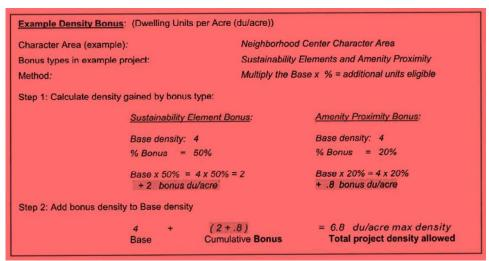
# 2. Institutional/Public

a. Educational use, private; see section 4.2

# Sec. 2.19.6. Density and location criteria (MU-1 District)

- A. The maximum allowed dwelling unit density before application of any bonus is 4 dwelling units per acre, and after application of any bonuses is 8 dwelling units per acre.
- B. Density determination of each MU-1 (Mixed-Use Low Density) property:
  - 1. Existing MU-1 properties: For properties converted to the MU-1 (Mixed-Use Low Density) District classification at the effective date of the ordinance from which this chapter is derived:
    - a. Where conditions of zoning regulate density on the property, the maximum density shall remain as established in any conditions of zoning attached to the property.
    - b. Where no conditions of zoning regulating density have been attached to the property, the maximum density shall be the Base Max described in Table 2.18 unless administratively reviewed and approved for bonus increases, according to the criteria set forth in subsection C. of this section.
  - 2. New MU-1 districts: For property rezoned to the MU-1 (Mixed-Use Low Density) District classification after the effective date of the ordinance from which this chapter is derived, density shall be established by the City Council at the time of approval of the MU-1 District, based upon the criteria set forth in subsection C. of this section.
- C. Density bonus eligibility and calculations. Density bonuses are intended for subdivisions, as defined in this chapter, not for individual infill lots. The maximum allowed density on MU-1 (Mixed-Use Low Density) zoned property may be increased above the base max by application of density bonuses as indicated by Table 2.19, and may be accumulated if eligible. An example of how allowable density bonuses are calculated is shown in the example at the end of Table 2.19. In no case shall density exceed the bonus maximum established by Table 2.18.

Table 2.19. Residential Density Bonus Eligibility and Percent, with Example Calculation



(Ord. of 8-2-2017, § 1(2.19.6))

DIVISION 20. MU-2 (MIXED-USE LOW-MEDIUM DENSITY) DISTRICT

### Sec. 2.20.1. District requirements, standards and criteria.

All-With the exception of the use list below, all provisions found in the MU-1 (Mixed Use Low Density) District shall apply to the MU-2 (Mixed-Use Low-Medium Density) District, except that the maximum allowed dwelling unit density before application of any bonus is 6 dwelling units per acre, and after application of any bonuses is 12 dwelling units per acre.

(Ord. of 8-2-2017, § 1(2.20.1))

## Sec. 2.20.2. Permitted and special land uses.

Permitted uses and uses requiring special land use permits shall be as provided in Table 4.1. In cases where a use is permitted but there exist supplemental use regulations for that use specified in article 4 of this chapter, such regulations shall also apply.

#### A. Permitted Uses

The following uses are permitted as of right under this code:

- 1. Agricultural Activities
  - a. Urban Community Garden, up to 5 acres; see section 4.2

#### 2. Residential

- a. Bed and breakfast establishment; see section 4.2
- b. Child day care center
- c. Convents or monasteries; see section 4.2
- d. Dwelling, multifamily
- e. Dwelling, single-family (attached)
- f. Dwelling, single-family (detached)
- g. Dwelling, three-family
- h. Dwelling, townhouse; see section 4.2
- i. Dwelling, two family
- j. Dwelling, urban single-family; see section 4.2
- k. Fraternity house or sorority house
- I. Live/work unit; see section 4.2
- m. Nursing care facility or hospice

## 3. Institutional/Public

- a. Club, order or lodge, fraternal, non-commercial
- b. Colleges, universities, research and training facilities
- c. Funeral home, mortuary
- d. Government facilities
- e. Library or museum
- f. Neighborhood or subdivision clubhouse or amenities; see section 4.2
- g. Places of worship; see section 4.2
- h. School, public kindergarten, elementary, middle or high schools
- i. School, specialty; see section 4.2
- j. School, vocational; see section 4.2

## 4. Commercial

- a. Adult daycare center, 7 or more; see section 4.2
- b. Adult daycare facility, up to 6; see section 4.2
- c. Animal hospitals, veterinary clinic; see section 4.2
- d. Art gallery
- e. Automobile or truck rental or leasing facilities; see section 4.2
- f. Banks, credit unions or other similar financial institutions
- g. Barber shop/beauty salon or similar establishments
- h. Brewpub/beer growler
- i. Catering establishment
- j. Check cashing establishment, accessory; see section 4.2
- k. Child day care facility, up to 6; see section 4.2
- I. Child day care center (kindergarten), 7 or more
- m. Child day care facility, 7 or more; see section 4.2
- n. Clinic, health services
- o. Coin laundry
- p. Dog day care
- q. Dog grooming
- r. Dry cleaning agencies, pressing establishments or laundry pick-up stations
- s. Farmer's market, permanent; see section 4.2
- t. Fitness center
- u. Kidney dialysis center
- v. Office, medical
- w. Office, professional
- x. Parking, commercial lot; see section 4.2
- y. Parking, commercial garage
- z. Personal services establishment
- aa. Recreation, indoor
- bb. Restaurants (accessory to hotel/motel)
- cc. Restaurants (non drive-thru)
- dd. Retail, 5,000 sf or less (with the exception of small box discount stores)
- ee. Retail, over 5,000 sf (with the exception of small box discount stores, see also shopping center)
- ff. Retail warehouses/wholesalers providing sales of merchandise with no outdoor storage
- gg. Shopping center
- hh. Special events facility
- ii. Taxi stand

#### 5. Industrial

a. Contractor, general (see also building or construction office)

#### 6. Communications – Utility

- a. Essential services
- b. Radio or television broadcasting studio
- c. Satellite television antenna; see section 4.2

### 7. Wireless Telecommunications

- a. Attached wireless telecommunication facility; see section 4.2
- b. Carrier on Wheels (declared emergency); see section 4.2

### B. Special Administrative Uses

The following uses are permitted only with administrative approval:

- 1. Agricultural
  - a. Urban, community garden, over 5 acres

## 2. Residential

- a. Home occupation, no customer contact; see section 4.2
- b. Hotel/motel

#### 3. Commercial

- a. Farmer's market, temporary/seasonal; see section 4.2
- b. Temporary outdoor retail sales; see section 4.2
- c. Temporary outdoor sales; seasonal; see section 4.2
- d. Temporary outdoor sales or events, seasonal; see section 4.2
- e. Temporary produce stand; see section 4.2
- f. Temporary trailer, as home sales office or construction trailer; see section 4.2

### 4. Wireless Telecommunications

- a. Carrier on wheels (non-emergency or event, no more than 120 days); see section 4.2
- b. Small cell installations (new support structures or collocation) on private property or ROW; see section 4.2

# C. Special Land Use Permit

The following uses are permitted only with a special land use permit:

- 1. Residential
  - a. Child care home, 5 or less; see section 4.2
  - b. Child care facility, 6 or more; see section 4.2
  - c. Home occupation, with customer contact; see section 4.2
  - d. Personal care home, 7 or more; see section 4.2
  - e. Senior housing; see section 4.2
  - f. Short Term vacation rental

# 2. Institutional/Public

- a. Cultural facilities
- b. School, private kindergarten, elementary, middle or high schools; see section 4.2

- a. Alcohol outlet-package store, primary; see section 4.2
- b. Alcohol outlet -beer and/or wine store, beer growler, primary; see section 4.2
- c. Bus or rail stations or terminals for passengers
- d. Drive-through facilities; see section 4.2
- e. Nightclub or late night establishment; see section 4.2

### D. Permitted Accessory

The following uses are permitted as accessory only to a principal use:

- 1. Residential
  - a. Accessory uses or structures
  - b. Dormitory
  - c. Dwelling, single-family, accessory (guesthouse, in-law suite); see section 4.2
- 2. Institutional/Public
  - a. Educational use, private; see section 4.2
  - b. Swimming pools, commercial; see section 4.2
  - c. Tennis courts, swimming pools, play or recreation areas, community; see section 4.2

# DIVISION 21. MU-3 (MIXED-USE MEDIUM DENSITY) DISTRICT

## Sec. 2.21.1. District requirements, standards and criteria.

All-With the exception of the use list below, all provisions found in the MU-2 (Mixed-Use Medium Density) District shall apply to the MU-3 (Mixed-Use Medium Density) District, except that:

- A. The maximum allowed dwelling unit density before application of any bonus is 12 dwelling units per acre, and after application of any bonuses is 24 dwelling units per acre.
- B. Section 2.19.8 regarding retail size restrictions shall not apply.
- C. Height restrictions apply to the MU-3 (Mixed-Use Low-Medium Density) District based on a relationship of density, as achieved through bonuses, in accordance with Table 2.9 or 2.11, as applicable.

(Ord. of 8-2-2017, § 1(2.21.1))

# Sec. 2.21.2. Permitted and special land uses.

Permitted uses and uses requiring special land use permits shall be as provided in Table 4.1. In cases where a use is permitted but there exist supplemental use regulations for that use specified in article 4 of this chapter, such regulations shall also apply.

54

## A. Permitted Uses

The following uses are permitted as of right under this code:

- 1. Agricultural Activities
  - a. Urban Community Garden, up to 5 acres; see section 4.2
- 2. Residential
  - a. Bed and breakfast establishment; see section 4.2
  - b. Child day care center
  - c. Convents or monasteries; see section 4.2

- d. Dwelling, multifamily
- e. Dwelling, single-family (attached)
- f. Dwelling, single-family (detached)
- g. Dwelling, three-family
- h. Dwelling, townhouse; see section 4.2
- i. Dwelling, two family
- j. Dwelling, urban single-family; see section 4.2
- k. Fraternity house or sorority house
- I. Live/work unit; see section 4.2
- m. Nursing care facility or hospice

# 3. Institutional/Public

- a. Club, order or lodge, fraternal, non-commercial
- b. Colleges, universities, research and training facilities
- c. Funeral home, mortuary
- d. Government facilities
- e. Hospital or accessory ambulance service
- f. Library or museum
- g. Neighborhood or subdivision clubhouse or amenities; see section 4.2
- h. Places of worship; see section 4.2
- i. School, public kindergarten, elementary, middle or high schools
- j. School, specialty; see section 4.2
- k. School, vocational; see section 4.2

- a. Adult daycare center, 7 or more; see section 4.2
- b. Adult daycare facility, up to 6; see section 4.2
- c. Art gallery
- d. Automobile or truck rental or leasing facilities; see section 4.2
- e. Banks, credit unions or other similar financial institutions
- f. Barber shop/beauty salon or similar establishments
- g. Brewpub/beer growler
- h. Catering establishment
- i. Check cashing establishment, accessory; see section 4.2
- j. Child day care facility, up to 6; see section 4.2
- k. Child day care center (kindergarten), 7 or more
- I. Child day care facility, 7 or more; see section 4.2
- m. Clinic, health services
- n. Coin laundry
- o. Dog day care
- p. Dog grooming
- q. Dry cleaning agencies, pressing establishments or laundry pick-up stations
- r. Farmer's market, permanent; see section 4.2
- s. Fitness center
- t. Kidney dialysis center
- u. Office, medical

- v. Office, professional
- w. Parking, commercial lot; see section 4.2
- x. Parking, commercial garage
- v. Personal services establishment
- z. Recreation, indoor
- aa. Restaurants (accessory to hotel/motel)
- bb. Restaurants (non drive-thru)
- cc. Retail, 5,000 sf or less (with the exception of small box discount stores)
- dd. Retail, over 5,000 sf (with the exception of small box discount stores, see also shopping center)
- ee. Retail warehouses/wholesalers providing sales of merchandise with no outdoor storage
- ff. Shopping center
- gg. Special events facility
- hh. Taxi stand
- ii. Theaters with live performance, assembly or concert halls, or similar entertainment within an enclose building

#### 5. Industrial

- a. Contractor, general (see also building or construction office)
- 6. Communications Utility
  - a. Essential services
  - b. Radio or television broadcasting studio
  - c. Satellite television antenna; see section 4.2
- 7. Wireless Telecommunications
  - a. Attached wireless telecommunication facility; see section 4.2
  - b. Carrier on Wheels (declared emergency); see section 4.2
- B. Special Administrative Uses

The following uses are permitted only with administrative approval:

- 1. Agricultural
  - a. Urban, community garden, over 5 acres
- 2. Residential
  - a. Home occupation, no customer contact; see section 4.2
  - b. Hotel/motel
- 3. Commercial
  - a. Farmer's market, temporary/seasonal; see section 4.2
  - b. Medical or dental laboratories
  - c. Temporary outdoor retail sales; see section 4.2
  - d. Temporary outdoor sales; seasonal; see section 4.2
  - e. Temporary outdoor sales or events, seasonal; see section 4.2
  - f. Temporary produce stand; see section 4.2
  - g. Temporary trailer, as home sales office or construction trailer; see section 4.2

#### 4. Wireless Telecommunications

- a. Carrier on wheels (non-emergency or event, no more than 120 days); see section 4.2
- b. Small cell installations (new support structures or collocation) on private property or ROW; see section 4.2

# C. Special Land Use Permit

The following uses are permitted only with a special land use permit:

- 1. Residential
  - a. Child care home, 5 or less; see section 4.2
  - b. Child care facility, 6 or more; see section 4.2
  - c. Home occupation, with customer contact; see section 4.2
  - d. Personal care home, 7 or more; see section 4.2
  - e. Senior housing; see section 4.2

## 2. Institutional/Public

- a. Coliseum or stadium, not associated with a church or school; see section 4.2
- b. Cultural facilities
- c. School, private kindergarten, elementary, middle or high schools; see section 4.2

#### 3. Commercial

- a. Alcohol outlet-package store, primary; see section 4.2
- b. Alcohol outlet -beer and/or wine store, beer growler, primary; see section 4.2
- c. Bus or rail stations or terminals for passengers
- d. Drive-through facilities; see section 4.2
- e. Heliport; see section 4.2
- f. Nightclub or late night establishment; see section 4.2

### D. Permitted Accessory

The following uses are permitted as accessory only to a principal use:

- 1. Residential
  - a. Accessory uses or structures
  - b. Dormitory
  - c. Dwelling, single-family, accessory (guesthouse, in-law suite); see section 4.2

## 2. Institutional/Public

- a. Swimming pools, commercial; see section 4.2
- b. Tennis courts, swimming pools, play or recreation areas, community; see section 4.2

# DIVISION 22. MU-4 (MIXED-USE HIGH DENSITY) DISTRICT

### Sec. 2.22.1. District requirements, standards and criteria.

All-With the exception of the use list below, all provisions found in the MU-3 (Mixed-Use Medium Density) District shall also apply to the MU-4 (Mixed-Use High Density) District, except that:

- A. The maximum allowed dwelling unit density before application of any bonus is 24 dwelling units per acre, and after application of any bonuses is 40 dwelling units per acre.
- B. Height restrictions apply to the MU-4 (Mixed-Use High Density) District in accordance with Table 2.9, 2.11, or 2.13, as applicable.

(Ord. of 8-2-2017, § 1(2.22.1))

# Sec. 2.22.2. Permitted and special land uses.

Permitted uses and uses requiring special land use permits shall be as provided in Table 4.1. In cases where a use is permitted but there exist supplemental use regulations for that use specified in article 4 of this chapter, such regulations shall also apply.

### A. Permitted Uses

The following uses are permitted as of right under this code:

- 1. Agricultural Activities
  - a. Urban Community Garden, up to 5 acres; see section 4.2

#### 2. Residential

- a. Bed and breakfast establishment; see section 4.2
- b. Child day care center
- c. Convents or monasteries; see section 4.2
- d. Dwelling, multifamily
- e. Dwelling, single-family (attached)
- f. Dwelling, three-family
- g. Dwelling, townhouse; see section 4.2
- h. Dwelling, two family
- i. Dwelling, urban single-family; see section 4.2
- j. Live/work unit; see section 4.2
- k. Nursing care facility or hospice

# 3. Institutional/Public

- a. Club, order or lodge, fraternal, non-commercial
- b. Colleges, universities, research and training facilities
- c. Coliseum or stadium, not associated with a church or school; see section 4.2
- d. Funeral home, mortuary
- e. Government facilities
- f. Hospital or accessory ambulance service
- g. Library or museum
- h. Neighborhood or subdivision clubhouse or amenities; see section 4.2
- i. Places of worship; see section 4.2
- j. School, public kindergarten, elementary, middle or high schools

- k. School, specialty; see section 4.2
- I. School, vocational; see section 4.2

#### 4. Commercial

- a. Adult daycare center, 7 or more; see section 4.2
- b. Adult daycare facility, up to 6; see section 4.2
- c. Art gallery
- d. Automobile or truck rental or leasing facilities; see section 4.2
- e. Banks, credit unions or other similar financial institutions
- f. Barber shop/beauty salon or similar establishments
- g. Brewpub/beer growler
- h. Catering establishment
- i. Check cashing establishment, accessory; see section 4.2
- j. Child day care facility, up to 6; see section 4.2
- k. Child day care center (kindergarten), 7 or more
- I. Child day care facility, 7 or more; see section 4.2
- m. Clinic, health services
- n. Coin laundry
- o. Dog day care
- p. Dog grooming
- q. Dry cleaning agencies, pressing establishments or laundry pick-up stations
- r. Farmer's market, permanent; see section 4.2
- s. Fitness center
- t. Kidney dialysis center
- u. Office, medical
- v. Office, professional
- w. Parking, commercial lot; see section 4.2
- x. Parking, commercial garage
- y. Personal services establishment
- z. Recreation, indoor
- aa. Restaurants (accessory to hotel/motel)
- bb. Restaurants (non drive-thru)
- cc. Retail, 5,000 sf or less (with the exception of small box discount stores)
- dd. Retail, over 5,000 sf (with the exception of small box discount stores, see also shopping center)
- ee. Retail warehouses/wholesalers providing sales of merchandise with no outdoor storage
- ff. Shopping center
- gg. Special events facility
- hh. Taxi stand
- ii. Theaters with live performance, assembly or concert halls, or similar entertainment within an enclose building

## 5. Communications – Utility

- a. Essential services
- b. Radio or television broadcasting studio
- c. Satellite television antenna; see section 4.2

#### 6. Wireless Telecommunications

- a. Attached wireless telecommunication facility; see section 4.2
- b. Carrier on Wheels (declared emergency); see section 4.2

### B. Special Administrative Uses

The following uses are permitted only with administrative approval:

- 1. Agricultural
  - a. Urban, community garden, over 5 acres

### 2. Residential

- a. Home occupation, no customer contact; see section 4.2
- b. Hotel/motel

## 3. Commercial

- a. Farmer's market, temporary/seasonal; see section 4.2
- b. Medical or dental laboratories
- c. Temporary outdoor retail sales; see section 4.2
- d. Temporary outdoor sales; seasonal; see section 4.2
- e. Temporary outdoor sales or events, seasonal; see section 4.2
- f. Temporary produce stand; see section 4.2
- g. Temporary trailer, as home sales office or construction trailer; see section 4.2

## 4. Wireless Telecommunications

- a. Carrier on wheels (non-emergency or event, no more than 120 days); see section 4.2
- Small cell installations (new support structures or collocation) on private property or ROW; see section 4.2

## C. Special Land Use Permit

The following uses are permitted only with a special land use permit:

- 1. Residential
  - a. Child care home, 5 or less; see section 4.2
  - b. Child care facility, 6 or more; see section 4.2
  - c. Home occupation, with customer contact; see section 4.2
  - d. Personal care home, 7 or more; see section 4.2
  - e. Senior housing; see section 4.2

### 2. Institutional/Public

- a. Cultural facilities
- b. Recreation club; see section 4.2
- c. School, private kindergarten, elementary, middle or high schools; see section 4.2

- a. Alcohol outlet-package store, primary; see section 4.2
- b. Alcohol outlet -beer and/or wine store, beer growler, primary; see section 4.2
- c. Bus or rail stations or terminals for passengers

- d. Drive-through facilities; see section 4.2
- e. Heliport; see section 4.2
- f. Nightclub or late night establishment; see section 4.2

### D. Permitted Accessory

The following uses are permitted as accessory only to a principal use:

- 1. Residential
  - a. Accessory uses or structures
  - b. Dormitory
  - c. Dwelling, single-family, accessory (guesthouse, in-law suite); see section 4.2
- 2. Institutional/Public
  - a. Swimming pools, commercial; see section 4.2
  - b. Tennis courts, swimming pools, play or recreation areas, community; see section 4.2

# DIVISION 23. MU-5 (MIXED-USE VERY HIGH DENSITY) DISTRICT

# Sec. 2.23.1. District requirements, standards and criteria.

All-With the exceptions of the use list below, all provisions found in the MU-3 (Mixed-Use Medium Density) District shall also apply to the MU-5 (Mixed-Use Very High Density) District, except as identified below:

- A. The maximum allowed dwelling unit density before application of any bonus is 40 dwelling units per acre, and after application of any bonuses is 120 dwelling units per acre.
- B. Height restrictions apply to MU-5 in accordance with Tables 2.13 and 2.15, as applicable.

(Ord. of 8-2-2017, § 1(2.23.1))

# Sec. 2.23.2. Permitted and special land uses.

Permitted uses and uses requiring special land use permits shall be as provided in Table 4.1. In cases where a use is permitted but there exist supplemental use regulations for that use specified in article 4 of this chapter, such regulations shall also apply.

#### A. Permitted Uses

The following uses are permitted as of right under this code:

- 1. Agricultural Activities
  - a. Urban Community Garden, up to 5 acres; see section 4.2
- 2. Residential
  - a. Bed and breakfast establishment; see section 4.2
  - b. Child day care center
  - c. Convents or monasteries; see section 4.2
  - d. Dwelling, multifamily
  - e. Dwelling, single-family (attached)

- f. Dwelling, three-family
- g. Dwelling, townhouse; see section 4.2
- h. Dwelling, two family
- i. Dwelling, urban single-family; see section 4.2
- j. Live/work unit; see section 4.2
- k. Nursing care facility or hospice

## 3. Institutional/Public

- a. Club, order or lodge, fraternal, non-commercial
- b. Colleges, universities, research and training facilities
- c. Coliseum or stadium, not associated with a church or school; see section 4.2
- d. Funeral home, mortuary
- e. Government facilities
- f. Hospital or accessory ambulance service
- g. Library or museum
- h. Neighborhood or subdivision clubhouse or amenities; see section 4.2
- i. Places of worship; see section 4.2
- j. School, public kindergarten, elementary, middle or high schools
- k. School, specialty; see section 4.2
- I. School, vocational; see section 4.2

- a. Adult daycare center, 7 or more; see section 4.2
- b. Adult daycare facility, up to 6; see section 4.2
- c. Art gallery
- d. Automobile or truck rental or leasing facilities; see section 4.2
- e. Banks, credit unions or other similar financial institutions
- f. Barber shop/beauty salon or similar establishments
- g. Brewpub/beer growler
- h. Catering establishment
- i. Check cashing establishment, accessory; see section 4.2
- j. Child day care facility, up to 6; see section 4.2
- k. Child day care center (kindergarten), 7 or more
- I. Child day care facility, 7 or more; see section 4.2
- m. Clinic, health services
- n. Coin laundry
- o. Dog day care
- p. Dog grooming
- q. Dry cleaning agencies, pressing establishments or laundry pick-up stations
- r. Farmer's market, permanent; see section 4.2
- s. Fitness center
- t. Kidney dialysis center
- u. Office, medical
- v. Office, professional
- w. Parking, commercial lot; see section 4.2
- x. Parking, commercial garage

- y. Personal services establishment
- z. Recreation, indoor
- aa. Restaurants (accessory to hotel/motel)
- bb. Restaurants (non drive-thru)
- cc. Retail, 5,000 sf or less (with the exception of small box discount stores)
- dd. Retail, over 5,000 sf (with the exception of small box discount stores, see also shopping center)
- ee. Retail warehouses/wholesalers providing sales of merchandise with no outdoor storage
- ff. Shopping center
- gg. Special events facility
- hh. Taxi stand
- ii. Theaters with live performance, assembly or concert halls, or similar entertainment within an enclose building

# 5. Communications - Utility

- a. Essential services
- b. Radio or television broadcasting studio
- c. Satellite television antenna; see section 4.2

#### 6. Wireless Telecommunications

- a. Attached wireless telecommunication facility; see section 4.2
- b. Carrier on Wheels (declared emergency); see section 4.2

# B. Special Administrative Uses

The following uses are permitted only with administrative approval:

- 1. Agricultural
  - a. Urban, community garden, over 5 acres

### 2. Residential

- a. Home occupation, no customer contact; see section 4.2
- b. Hotel/motel

# 3. Commercial

- a. Farmer's market, temporary/seasonal; see section 4.2
- b. Medical or dental laboratories
- c. Temporary outdoor retail sales; see section 4.2
- d. Temporary outdoor sales; seasonal; see section 4.2
- e. Temporary outdoor sales or events, seasonal; see section 4.2
- f. Temporary produce stand; see section 4.2
- g. Temporary trailer, as home sales office or construction trailer; see section 4.2

### 4. Wireless Telecommunications

- a. Carrier on wheels (non-emergency or event, no more than 120 days); see section 4.2
- b. Small cell installations (new support structures or collocation) on private property or ROW; see section 4.2

## C. Special Land Use Permit

The following uses are permitted only with a special land use permit:

- 1. Residential
  - a. Child care home, 5 or less; see section 4.2
  - b. Child care facility, 6 or more; see section 4.2
  - c. Home occupation, with customer contact; see section 4.2
  - d. Personal care home, 7 or more; see section 4.2
  - e. Senior housing; see section 4.2

## 2. Institutional/Public

- a. Cultural facilities
- b. Recreation club; see section 4.2
- c. School, private kindergarten, elementary, middle or high schools; see section 4.2

#### 3. Commercial

- a. Alcohol outlet-package store, primary; see section 4.2
- b. Alcohol outlet -beer and/or wine store, beer growler, primary; see section 4.2
- c. Bus or rail stations or terminals for passengers
- d. Drive-through facilities; see section 4.2
- e. Heliport; see section 4.2
- f. Nightclub or late night establishment; see section 4.2

# D. Permitted Accessory

The following uses are permitted as accessory only to a principal use:

- 1. Residential
  - a. Accessory uses or structures
  - b. Dormitory
  - c. Dwelling, single-family, accessory (guesthouse, in-law suite); see section 4.2

# 2. Institutional/Public

- a. Swimming pools, commercial; see section 4.2
- b. Tennis courts, swimming pools, play or recreation areas, community; see section 4.2 DIVISION 25. NS (NEIGHBORHOOD SHOPPING) DISTRICT

## Sec. 2.25.3. Permitted and special land uses.

Permitted uses and uses requiring special land use permits shall be as provided in Table 4.1 below. In cases where a use is permitted but there are supplemental use regulations for that use specified in article 4 of this chapter, such regulations shall also apply and must be complied with.

(Ord. of 8-2-2017, § 1(2.25.3))

## A. Permitted Uses

The following uses are permitted as of right under this code:

- 1. Agricultural Activities
  - a. Urban Community Garden, up to 5 acres; see section 4.2

### 2. Residential

- a. Child care home, 5 or less; see section 4.2
- b. Child day care center

#### 3. Institutional/Public

- a. Government facilities
- b. Library or museum
- c. Places of worship; see section 4.2
- d. School, vocational; see section 4.2

#### 4. Commercial

- a. Adult daycare center, 7 or more; see section 4.2
- b. Adult daycare facility, up to 6; see section 4.2
- c. Animal hospital, veterinary clinic; see section 4.2
- d. Art gallery
- e. Banks, credit unions or other similar financial institutions
- f. Barber shop/beauty salon or similar establishments
- g. Brewpub/beer growler
- h. Child day care facility, up to 6; see section 4.2
- i. Child day care center (kindergarten), 7 or more
- j. Clinic, health services
- k. Coin laundry
- I. Commercial greenhouse or plant nursery; see section 4.2
- m. Drive-through facilities; see section 4.2
- n. Dry cleaning agencies, pressing establishments or laundry pick-up stations
- o. Farmer's market, permanent; see section 4.2
- p. Fitness center
- q. Office, medical
- r. Office, professional
- s. Personal services establishment
- t. Recreation, indoor
- u. Restaurants (non drive-thru)
- v. Retail, 5,000 sf or less (with the exception of small box discount stores)
- w. Retail, over 5,000 sf (with the exception of small box discount stores, see also shopping center)
- x. Shopping center
- y. Taxi stand

## 5. Communications – Utility

- a. Essential services
- b. Satellite television antenna; see section 4.2

### 6. Wireless Telecommunications

- a. Attached wireless telecommunication facility; see section 4.2
- b. Carrier on Wheels (declared emergency); see section 4.2

# B. Special Administrative Uses

The following uses are permitted only with administrative approval:

- 1. Agricultural
  - a. Urban, community garden, over 5 acres
- 2. Institutional/Public
  - a. School, vocational; see section 4.2
- 3. Commercial
  - a. Farmer's market, temporary/seasonal; see section 4.2
  - b. Temporary outdoor retail sales; see section 4.2
  - c. Temporary outdoor sales; seasonal; see section 4.2
  - d. Temporary outdoor sales or events, seasonal; see section 4.2
  - e. Temporary produce stand; see section 4.2
  - f. Temporary trailer, as home sales office or construction trailer; see section 4.2

#### 4. Wireless Telecommunications

- a. Carrier on wheels (non-emergency or event, no more than 120 days); see section 4.2
- Small cell installations (new support structures or collocation) on private property or ROW; see section 4.2

### C. Special Land Use Permit

The following uses are permitted only with a special land use permit:

- 1. Residential
  - a. Child care facility, 6 or more; see section 4.2
  - b. Personal care home, 6 or less; see section 4.2
  - c. Personal care home, 7 or more; see section 4.2

# 2. Commercial

- a. Alcohol outlet -beer and/or wine store, beer growler, primary; see section 4.2
- b. Alcohol outlet-beer and wine, accessory to retail less than 12,000sf; see section 4.2
- c. Automobile service stations; see section 4.2
- d. Fuel pumps; see section 4.2
- e. Liquor store (see alcohol outlet); see section 4.2
- f. Nightclub or late night establishment; see section 4.2

## 3. Wireless Telecommunications

a. New support structure from 51 feet to 150 feet; see section 4.2

### D. Permitted Accessory

The following uses are permitted as accessory only to a principal use:

- 1. Residential
  - a. Accessory uses or structures
- 2. Commercial

- a. Kennel, breeding
- 3. Industrial
  - a. Recycling collection

# DIVISION 26. C-1 (LOCAL COMMERCIAL) DISTRICT

# Sec. 2.26.2. Permitted and special land uses.

Permitted uses and uses requiring special land use permits shall be as provided in Table 4.1 below. In cases where a use is permitted, but there are supplemental use regulations for that use specified in article 4 of this chapter, such regulations shall also apply and must be complied with.

(Ord. of 8-2-2017, § 1(2.26.2))

#### A. Permitted Uses

The following uses are permitted as of right under this code:

- 1. Agricultural Activities
  - a. Urban Community Garden, up to 5 acres; see section 4.2

#### 2. Residential

- a. Bed and breakfast establishment; see section 4.2
- b. Child care facility, 6 or more
- c. Child care home, 5 or less; see section 4.2
- d. Child day care center
- e. Hotel/motel
- f. Live/work unit; see section 4.2
- g. Nursing care facility or hospice
- h. Personal care home, 6 or less; see section 4.2
- i. Personal care home, 7 or more; see section 4.2
- j. Shelter for homeless persons, 7-20; see section 4.2
- k. Transitional housing facilities, 7-20 persons; see section 4.2

# 3. Institutional/Public

- a. Club, order or lodge, fraternal, non-commercial
- b. Coliseum or stadium/not associated with church or school; see section 4.2
- c. Colleges, universities, research and training facilities
- d. Funeral home, mortuary
- e. Government facilities
- f. Library or museum
- g. Places of worship; see section 4.2
- h. School, private kindergarten, elementary, middle or high schools; see section 4.2
- i. School, public kindergarten, elementary, middle or high schools
- j. School, specialty; see section 4.2
- k. School, vocational; see section 4.2

- I. Swimming pools, commercial; see section 4.2
- m. Tennis courts, swimming pools, play or recreation areas, community; see section 4.2

- a. Adult daycare center, 7 or more; see section 4.2
- b. Adult daycare facility, up to 6; see section 4.2
- c. Ambulance service or emergency medical services, private
- d. Animal hospital, veterinary clinic; see section 4.2
- e. Art gallery
- f. Automobile brokerage; see section 4.2
- g. Automobile or truck rental or leasing facilities; see section 4.2
- h. Automobile or truck sales; see section 4.2
- i. Automobile wash/was service; see section 4.2
- j. Automobile repair, minor; see section 4.2
- k. Banks, credit unions or other similar financial institutions
- I. Barber shop/beauty salon or similar establishments
- m. Brewpub/beer growler
- n. Building or construction office; see section 4.2
- o. Catering establishments
- p. Check cashing establishment, accessory; see section 4.2
- q. Child day care facility, up to 6; see section 4.2
- r. Child day care center (kindergarten), 7 or more
- s. Clinic, health services
- t. Coin laundry
- u. Commercial greenhouse or plant nursery; see section 4.2
- v. Dog day care; see section 4.2
- w. Dog grooming; see section 4.2
- x. Drive-through facilities; see section 4.2
- y. Dry cleaning agencies, pressing establishments or laundry pick-up stations
- z. Farmer's market, permanent; see section 4.2
- aa. Fitness center
- bb. Kennel, commercial
- cc. Kidney dialysis center
- dd. Medical or dental laboratories
- ee. Landscape business
- ff. Mini-warehouse; see section 4.2
- gg. Office, medical
- hh. Office, professional
- ii. Parking, commercial lot; see section 4.2
- ij. Parking, commercial garage
- kk. Personal services establishment
- II. Recreation, indoor
- mm. Recreational vehicle, boat and trailer sales and service
- nn. Restaurants (accessory to hotel/motel)
- oo. Restaurants (non drive-thru)
- pp. Retail, 5,000 sf or less (with the exception of small box discount stores)

- qq. Retail, over 5,000 sf (with the exception of small box discount stores, see also shopping center)
- rr. Retail warehouses/wholesales providing sales of merchandise with no outdoor storage
- ss. Shopping center
- tt. Special events facility
- uu. Taxi stand
- vv. Theaters with live performance, assembly or concert halls, or similar entertainment within enclosed building
- ww. Trade shops
- 5. Communications Utility
  - a. Essential services
  - b. Satellite television antenna; see section 4.2
- 6. Wireless Telecommunications
  - a. Attached wireless telecommunication facility; see section 4.2
  - b. Carrier on Wheels (declared emergency); see section 4.2
- B. Special Administrative Uses

The following uses are permitted only with administrative approval:

- 1. Agricultural
  - a. Urban, community garden, over 5 acres
- 2. Institutional/Public
  - a. School, vocational; see section 4.2
- 3. Commercial
  - a. Farmer's market, temporary/seasonal; see section 4.2
  - b. Temporary outdoor retail sales; see section 4.2
  - c. Temporary outdoor sales; seasonal; see section 4.2
  - d. Temporary outdoor sales or events, seasonal; see section 4.2
  - e. Temporary produce stand; see section 4.2
  - f. Temporary trailer, as home sales office or construction trailer; see section 4.2
- 4. Wireless Telecommunications
  - a. Carrier on wheels (non-emergency or event, no more than 120 days); see section 4.2
  - b. New support structure from 50 feet up to 199 feet; see section 4.2
  - Small cell installations (new support structures or collocation) on private property or ROW; see section 4.2
- C. Special Land Use Permit

The following uses are permitted only with a special land use permit:

- 1. Residential
  - a. Hotel/motel, extended stay; see section 4.2
  - b. Shelter for homeless persons for no more than 6 persons; see section 4.2

## 2. Institutional/Public

a. Cultural facilities

#### 3. Commercial

- a. Alcohol outlet -beer and/or wine store, beer growler, primary; see section 4.2
- b. Alcohol outlet-beer and wine, accessory to retail less than 12,000sf; see section 4.2
- c. Alcohol outlet-package store, primary; see section 4.2
- d. Automobile service stations; see section 4.2
- e. Bus or rail stations or terminals for passengers
- f. Crematoriums; see section 4.2
- g. Fuel pumps; see section 4.2
- h. Heliport; see section 4.2
- i. Liquor store (see alcohol outlet); see section 4.2
- j. Nightclub or late night establishment; see section 4.2
- k. Restaurants with a drive-thru configuration; see section 4.2

# D. Permitted Accessory

The following uses are permitted as accessory only to a principal use:

- 1. Residential
  - a. Accessory uses or structures
  - b. Dormitory

#### 2. Commercial

- a. Fuel pumps, accessory to large scale retail within 1,000 feet of interstate highway interchange measured from ROW to property line; see section 4.2
- b. Kennel, breeding

# 3. Industrial

a. Recycling collection

# DIVISION 27. C-2 (GENERAL COMMERCIAL) DISTRICT

## Sec. 2.27.2. Permitted and special land uses.

Permitted uses and uses requiring special land use permits shall be as provided in Table 4.1 below. In cases where a use is permitted but there are supplemental use regulations for that use specified in article 4 of this chapter, such regulations shall also apply and must be complied with.

(Ord. of 8-2-2017, § 1(2.27.2))

### A. Permitted Uses

The following uses are permitted as of right under this code:

- 1. Agricultural Activities
  - a. Urban Community Garden, up to 5 acres; see section 4.2

### 2. Residential

- a. Bed and breakfast establishment; see section 4.2
- b. Child care facility, 6 or more
- c. Child care home, 5 or less; see section 4.2
- d. Child day care center
- e. Hotel/motel
- f. Live/work unit; see section 4.2
- g. Nursing care facility or hospice
- h. Personal care home, 6 or less; see section 4.2
- i. Personal care home, 7 or more; see section 4.2
- j. Shelter for homeless persons, no more than 6 persons; see section 4.2
- k. Transitional housing facilities, 7-20 persons; see section 4.2

### 3. Institutional/Public

- a. Club, order or lodge, fraternal, non-commercial
- b. Coliseum or stadium/not associated with church or school; see section 4.2
- c. Colleges, universities, research and training facilities
- d. Funeral home, mortuary
- e. Golf course or clubhouse, public or private; see section 4.2
- f. Government facilities
- g. Library or museum
- h. Places of worship; see section 4.2
- i. Recreation, outdoor; see section 4.2
- j. School, private kindergarten, elementary, middle or high schools; see section 4.2
- k. School, public kindergarten, elementary, middle or high schools
- I. School, specialty; see section 4.2
- m. School, vocational; see section 4.2
- n. Swimming pools, commercial; see section 4.2
- o. Tennis courts, swimming pools, play or recreation areas, community; see section 4.2

- a. Adult daycare center, 7 or more; see section 4.2
- b. Adult daycare facility, up to 6; see section 4.2
- c. Ambulance service or emergency medical services, private
- d. Animal hospital, veterinary clinic; see section 4.2
- e. Animal shelter/rescue center; see section 4.2
- f. Art gallery
- g. Automobile brokerage; see section 4.2
- h. Automobile or truck rental or leasing facilities; see section 4.2
- i. Automobile or truck sales; see section 4.2
- j. Automobile upholstery shop
- k. Automobile wash/was service; see section 4.2
- I. Automobile repair, major; see section 4.2
- m. Automobile repair, minor; see section 4.2
- n. Banks, credit unions or other similar financial institutions
- o. Barber shop/beauty salon or similar establishments
- p. Brewpub/beer growler

- q. Building or construction office; see section 4.2
- r. Catering establishments
- s. Check cashing establishment, accessory; see section 4.2
- t. Check cashing establishment, primary; see section 4.2
- u. Child day care facility, up to 6; see section 4.2
- v. Child day care center (kindergarten), 7 or more
- w. Clinic, health services
- x. Coin laundry
- y. Commercial greenhouse or plant nursery; see section 4.2
- z. Contractor office, heavy construction; see section 4.2
- aa. Contractor office, landscape; see section 4.2
- bb. Dog day care; see section 4.2
- cc. Dog grooming; see section 4.2
- dd. Drive-in theater; see section 4.2
- ee. Drive-through facilities; see section 4.2
- ff. Dry cleaning agencies, pressing establishments or laundry pick-up stations
- gg. Fairground or amusement park; see section 4.2
- hh. Farmer's market, permanent; see section 4.2
- ii. Fitness center
- ii. Fuel dealers or wholesalers
- kk. Kennel, breeding
- II. Kennel, commercial
- mm. Kidney dialysis center
- nn. Medical or dental laboratories
- oo. Landscape business
- pp. Mini-warehouse; see section 4.2
- qq. Office, medical
- rr. Office, professional
- ss. Outdoor storage, commercial; see section 4.2
- tt. Parking, commercial lot; see section 4.2
- uu. Parking, commercial garage
- vv. Pawn shop, title loan; see section 4.2
- ww. Personal services establishment
- xx. Printing or publishing establishments
- yy. Recreation, indoor
- zz. Recreation, outdoor; see section 4.2
- aaa. Recreational vehicle, boat and trailer sales and service
- bbb. Restaurants (accessory to hotel/motel)
- ccc. Restaurants (non drive-thru)
- ddd. Retail, 5,000 sf or less (with the exception of small box discount stores)
- eee. Retail, over 5,000 sf (with the exception of small box discount stores, see also shopping center)
- fff. Retail warehouses/wholesales providing sales of merchandise with no outdoor storage
- ggg. Shopping center
- hhh. Special events facility
- iii. Taxi, ambulance or limousine service, dispatching or storage; see section 4.2

## jjj. Taxi stand

kkk. Theaters with live performance, assembly or concert halls, or similar entertainment within enclosed building

III. Trade shops

#### 5. Industrial

- a. Building materials or lumber supply establishment
- b. Contractor, general
- c. Contractor heavy construction, outside storage
- d. Contractor, special trade
- e. Heavy equipment repair service or trade

### 6. Communications – Utility

- a. Essential services
- b. Radio or television broadcasting studio
- c. Radio or television or broadcasting transmission facility
- d. Satellite television antenna; see section 4.2

#### 7. Wireless Telecommunications

- a. Attached wireless telecommunication facility; see section 4.2
- b. Carrier on Wheels (declared emergency); see section 4.2

## B. Special Administrative Uses

The following uses are permitted only with administrative approval:

- 1. Agricultural
  - a. Urban, community garden, over 5 acres
- 2. Institutional/Public
  - a. School, vocational; see section 4.2

# 3. Commercial

- a. Farmer's market, temporary/seasonal; see section 4.2
- b. Temporary outdoor retail sales; see section 4.2
- c. Temporary outdoor sales; seasonal; see section 4.2
- d. Temporary outdoor sales or events, seasonal; see section 4.2
- e. Temporary produce stand; see section 4.2
- f. Temporary trailer, as home sales office or construction trailer; see section 4.2

## 4. Wireless Telecommunications

- a. Carrier on wheels (non-emergency or event, no more than 120 days); see section 4.2
- b. New support structure from 50 feet up to 199 feet; see section 4.2
- c. Small cell installations (new support structures or collocation) on private property or ROW; see section 4.2

### C. Special Land Use Permit

The following uses are permitted only with a special land use permit:

1. Residential

- a. Hotel/motel, extended stay; see section 4.2
- 2. Institutional/Public
  - a. Cultural facilities
- 3. Commercial
  - a. Alcohol outlet -beer and/or wine store, beer growler, primary; see section 4.2
  - b. Alcohol outlet-beer and wine, accessory to retail less than 12,000sf; see section 4.2
  - c. Alcohol outlet-package store, primary; see section 4.2
  - d. Automobile service stations; see section 4.2
  - e. Bus or rail stations or terminals for passengers
  - f. Crematoriums; see section 4.2
  - g. Fuel pumps; see section 4.2
  - h. Heliport; see section 4.2
  - i. Liquor store (see alcohol outlet); see section 4.2
  - j. Nightclub or late night establishment; see section 4.2
  - k. Restaurants with a drive-thru configuration; see section 4.2

## D. Permitted Accessory

The following uses are permitted as accessory only to a principal use:

- 1. Residential
  - a. Accessory uses or structures
  - b. Dormitory
- 2. Commercial
  - a. Fuel pumps, accessory to large scale retail within 1,000 feet of interstate highway interchange measured from ROW to property line; see section 4.2
  - b. Service area, outdoor; see section 4.2
- 3. Industrial
  - a. Recycling collection

# DIVISION 28. OD (OFFICE-DISTRIBUTION) DISTRICT

### Sec. 2.28.2. Permitted and special land uses.

Permitted uses and uses requiring special land use permits shall be as provided in Table 4.1 below. In cases where a use is permitted but there exist supplemental use regulations for that use specified in article 4 of this chapter, such regulations shall also apply and must be complied with.

(Ord. of 8-2-2017, § 1(2.28.2))

## A. Permitted Uses

The following uses are permitted as of right under this code:

- 1. Agricultural Activities
  - a. Urban Community Garden, up to 5 acres; see section 4.2

#### 2. Residential

a. Hotel/motel

### 3. Institutional/Public

- a. Cemetery, columbarium, mausoleum; see section 4.2
- b. Club, order or lodge, fraternal, non-commercial
- c. Coliseum or stadium/not associated with church or school; see section 4.2
- d. Colleges, universities, research and training facilities
- e. Educational use, private; see section 4.2
- f. Golf course or clubhouse, public or private; see section 4.2
- g. Government facilities
- h. Library or museum
- i. Places of worship; see section 4.2
- j. Recreation club; see section 4.2
- k. Recreation, outdoor; see section 4.2
- I. School, private kindergarten, elementary, middle or high schools; see section 4.2
- m. School, public kindergarten, elementary, middle or high schools
- n. School, specialty; see section 4.2
- o. School, vocational; see section 4.2
- p. Swimming pools, commercial; see section 4.2
- q. Tennis courts, swimming pools, play or recreation areas, community; see section 4.2

- a. Adult daycare center, 7 or more; see section 4.2
- b. Adult daycare facility, up to 6; see section 4.2
- c. Alcohol outlet -beer and/or wine store, beer growler, primary; see section 4.2
- d. Alcohol outlet-beer and wine, accessory to retail less than 12,000sf; see section 4.2
- e. Alcohol outlet-package store, primary; see section 4.2
- f. Animal hospital, veterinary clinic; see section 4.2
- g. Animal shelter/rescue center; see section 4.2
- h. Art gallery
- i. Barber shop/beauty salon or similar establishments
- j. Building or construction office; see section 4.2
- k. Child day care facility, up to 6; see section 4.2
- I. Child day care center (kindergarten), 7 or more
- m. Clinic, health services
- n. Contractor office, heavy construction; see section 4.2
- o. Contractor office, landscape; see section 4.2
- p. Drive-through facilities; see section 4.2
- q. Farmer's market, permanent; see section 4.2
- r. Liquor store (see alcohol outlet); see section 4.2
- s. Mini-warehouse; see section 4.2
- t. Office, medical
- u. Office, professional
- v. Parking, commercial lot; see section 4.2

- w. Parking, commercial garage
- x. Pawn shop, title loan; see section 4.2
- y. Recreation, indoor
- z. Recreation, outdoor; see section 4.2
- aa. Restaurants (accessory to hotel/motel)
- bb. Retail, 5,000 sf or less (with the exception of small box discount stores)
- cc. Retail, over 5,000 sf (with the exception of small box discount stores, see also shopping center)
- dd. Retail warehouses/wholesales providing sales of merchandise with no outdoor storage
- ee. Shopping center
- ff. Special events facility
- gg. Taxi, ambulance or limousine service, dispatching or storage; see section 4.2
- hh. Taxi stand
- ii. Trade shops

## 5. Industrial

- a. Warehousing or storage
- 6. Communications Utility
  - a. Essential services
- 7. Wireless Telecommunications
  - a. Attached wireless telecommunication facility; see section 4.2
  - b. Carrier on Wheels (declared emergency); see section 4.2
- B. Special Administrative Uses

The following uses are permitted only with administrative approval:

- 1. Agricultural
  - a. Urban, community garden, over 5 acres
- 2. Institutional/Public
  - a. School, vocational; see section 4.2
- 3. Commercial
  - a. Farmer's market, temporary/seasonal; see section 4.2
  - b. Temporary outdoor retail sales; see section 4.2
  - c. Temporary outdoor sales; seasonal; see section 4.2
  - d. Temporary outdoor sales or events, seasonal; see section 4.2
  - e. Temporary produce stand; see section 4.2
  - f. Temporary trailer, as home sales office or construction trailer; see section 4.2
- 4. Wireless Telecommunications
  - a. Carrier on wheels (non-emergency or event, no more than 120 days); see section 4.2
  - b. New support structure from 50 feet up to 199 feet; see section 4.2
  - Small cell installations (new support structures or collocation) on private property or ROW; see section 4.2

## C. Special Land Use Permit

The following uses are permitted only with a special land use permit:

### 1. Institutional/Public

a. Cultural facilities

#### 2. Commercial

- a. Alternative energy production
- b. Fuel pumps; see section 4.2
- c. Heliport; see section 4.2
- d. Nightclub or late night establishment; see section 4.2

## D. Permitted Accessory

The following uses are permitted as accessory only to a principal use:

- 1. Residential
  - a. Accessory uses or structures
  - b. Dormitory

#### 2. Commercial

a. Fuel pumps, accessory to large scale retail within 1,000 feet of interstate highway interchange measured from ROW to property line; see section 4.2

# DIVISION 29. OI (OFFICE-INSTITUTIONAL) DISTRICT

# Sec. 2.29.2. Permitted and special land uses.

Permitted uses and uses requiring special land use permits shall be as provided in Table 4.1 below. In cases where a use is permitted but there are supplemental use regulations for that use specified in article 4 of this chapter, such regulations shall also apply and must be complied with.

(Ord. of 8-2-2017, § 1(2.29.2))

#### A. Permitted Uses

The following uses are permitted as of right under this code:

- 1. Agricultural Activities
  - a. Urban Community Garden, up to 5 acres; see section 4.2

# 2. Residential

- a. Bed and breakfast establishment
- b. Child care home, 5 or less; see section 4.2
- c. Child care facility, 6 or more; see section 4.2
- d. Child day care center
- e. Convents or monasteries; see section 4.2
- f. Dwelling, multifamily
- g. Hotel/motel

- h. Live/work unit
- i. Nursing care facility or hospice
- j. Personal care home, 6 or less; see section 4.2
- k. Personal care home, 7 or more; see section 4.2

#### 3. Institutional/Public

- a. Cemetery, columbarium, mausoleum; see section 4.2
- b. Club, order or lodge, fraternal, non-commercial
- c. Colleges, universities, research and training facilities
- d. Funeral home, mortuary
- e. Golf course or clubhouse, public or private; see section 4.2
- f. Government facilities
- g. Hospital or accessory ambulance service
- h. Library or museum
- i. Neighborhood or subdivision clubhouse or amenities; see section 4.2
- j. Places of worship; see section 4.2
- k. School, private kindergarten, elementary, middle or high schools; see section 4.2
- I. School, public kindergarten, elementary, middle or high schools
- m. School, specialty; see section 4.2
- n. School, vocational; see section 4.2
- o. Swimming pools, commercial; see section 4.2
- p. Tennis courts, swimming pools, play or recreation areas, community; see section 4.2

- a. Adult daycare center, 7 or more; see section 4.2
- b. Automobile or truck rental or leasing facilities; see section 4.2
- c. Banks, credit unions or other similar financial institutions
- d. Building or construction office; see section 4.2
- e. Catering establishments
- f. Child day care facility, up to 6; see section 4.2
- g. Child day care center (kindergarten), 7 or more
- h. Clinic, health services
- i. Drive-through facilities; see section 4.2
- j. Dry cleaning agencies, pressing establishments, or laundry pick-up stations
- k. Farmer's market, permanent; see section 4.2
- I. Fitness center
- m. Kidney dialysis center
- n. Medical or dental laboratories
- o. Office, medical
- p. Office, professional
- q. Printing or publishing establishments
- r. Restaurants (accessory to hotel/motel)
- s. Restaurant with a drive-thru configuration
- t. Special events facility
- u. Taxi stand

- v. Theaters with live performance, assembly or concert halls, or similar entertainment within an enclosed building
- w. Trade shops

## 5. Communications – Utility

- a. Essential services
- b. Radio or television broadcasting studio
- c. Satellite television antenna; see section 4.2

### 6. Wireless Telecommunications

- a. Attached wireless telecommunication facility; see section 4.2
- b. Carrier on Wheels (declared emergency); see section 4.2

# B. Special Administrative Uses

The following uses are permitted only with administrative approval:

- 1. Agricultural
  - a. Urban, community garden, over 5 acres

#### 2. Commercial

- a. Farmer's market, temporary/seasonal; see section 4.2
- b. Temporary outdoor retail sales; see section 4.2
- c. Temporary outdoor sales; seasonal; see section 4.2
- d. Temporary outdoor sales or events, seasonal; see section 4.2
- e. Temporary produce stand; see section 4.2
- f. Temporary trailer, as home sales office or construction trailer; see section 4.2

## 3. Wireless Telecommunications

- a. Carrier on wheels (non-emergency or event, no more than 120 days); see section 4.2
- b. New support structure from 50 feet up to 199 feet; see section 4.2
- c. Small cell installations (new support structures or collocation) on private property or ROW; see section 4.2

#### C. Special Land Use Permit

The following uses are permitted only with a special land use permit:

## 1. Residential

- a. Dwelling, apartment
- b. Fraternity or sorority house
- c. Hotel/motel, extended stay
- d. Senior housing; see section 4.2
- e. Shelter for homeless persons, 7—20; see section 4.2
- f. Shelter for homeless persons for no more than 6 persons; see section 4.2
- g. Transitional housing facilities, 7-20 persons; see section 4.2

### 2. Institutional/Public

a. Cultural facilities

#### 3. Commercial

- a. Barber shop/beauty salon or similar establishment
- b. Fuel pumps; see section 4.2
- c. Heliport; see section 4.2

### 4. Industrial

a. Crematoriums; see section 4.2

## D. Permitted Accessory

The following uses are permitted as accessory only to a principal use:

- 1. Residential
  - a. Accessory uses or structures
  - b. Dormitory

#### 2. Commercial

- a. Barber shop/beauty salon or similar establishments
- b. Liquor store (see alcohol outlet); see section 4.2
- c. Nightclub or late night establishments; see section 4.2
- d. Parking, commercial garage
- e. Parking, commercia lot; see section 4.2
- f. Personal services establishment
- g. Restaurants (non drive-thru)
- h. Retail 5,000 sf or less (with the exception of small box discount stores)

### 3. Industrial

- a. Recycling collection
- 4. Communication-Utility
  - a. Radio or television broadcasting transmission facility

# DIVISION 30. OIT (OFFICE-INSTITUTIONAL-TRANSITIONAL) DISTRICT

### Sec. 2.30.2. Permitted and special land uses.

Permitted uses and uses requiring special land use permits shall be as provided in Table 4.1 below. In cases where a use is permitted, but there are supplemental use regulations for that use specified in article 4 of this chapter, such regulations shall also apply and must be complied with.

(Ord. of 8-2-2017, § 1(2.30.2))

#### A. Permitted Uses

The following uses are permitted as of right under this code:

- 1. Agricultural Activities
  - a. Urban Community Garden, up to 5 acres; see section 4.2

#### 2. Residential

- a. Bed and breakfast establishment
- b. Child care home, 5 or less; see section 4.2
- c. Child day care center
- d. Convents or monasteries; see section 4.2
- e. Dwelling, single-family attached; see section 4.2
- f. Dwelling, townhouse; see section 4.2
- g. Dwelling, urban single-family; see section 4.2
- h. Live/work unit
- i. Nursing care facility or hospice
- j. Personal care home, 6 or less; see section 4.2
- k. Personal care home, 7 or more; see section 4.2

### 3. Institutional/Public

- a. Cemetery, columbarium, mausoleum; see section 4.2
- b. Club, order or lodge, fraternal, non-commercial
- c. Colleges, universities, research and training facilities
- d. Funeral home, mortuary
- e. Golf course or clubhouse, public or private; see section 4.2
- f. Government facilities
- g. Hospital or accessory ambulance service
- h. Library or museum
- i. Neighborhood or subdivision clubhouse or amenities; see section 4.2
- j. Places of worship; see section 4.2
- k. School, private kindergarten, elementary, middle or high schools; see section 4.2
- I. School, public kindergarten, elementary, middle or high schools
- m. School, specialty; see section 4.2
- n. School, vocational; see section 4.2
- o. Swimming pools, commercial; see section 4.2
- p. Tennis courts, swimming pools, play or recreation areas, community; see section 4.2

#### 4. Commercial

- a. Adult daycare center, 7 or more; see section 4.2
- b. Automobile or truck rental or leasing facilities; see section 4.2
- c. Banks, credit unions or other similar financial institutions
- d. Barber shop/beauty salon or similar establishments
- e. Building or construction office; see section 4.2
- f. Catering establishments
- g. Child day care facility, up to 6; see section 4.2
- h. Child day care center (kindergarten), 7 or more
- i. Clinic, health services
- j. Dry cleaning agencies, pressing establishments, or laundry pick-up stations
- k. Farmer's market, permanent; see section 4.2

Created: 2021-09-13 12:05:39 [EST]

- I. Fitness center
- m. Kidney dialysis center
- n. Medical or dental laboratories
- o. Office, medical
- p. Office, professional
- q. Printing or publishing establishments
- r. Restaurant with a drive-thru configuration
- s. Special events facility
- t. Taxi stand
- u. Theaters with live performance, assembly or concert halls, or similar entertainment within an enclosed building
- v. Trade shops

### 5. Communications – Utility

- a. Essential services
- b. Satellite television antenna; see section 4.2

#### 6. Wireless Telecommunications

- a. Attached wireless telecommunication facility; see section 4.2
- b. Carrier on Wheels (declared emergency); see section 4.2

## B. Special Administrative Uses

The following uses are permitted only with administrative approval:

- 1. Agricultural
  - a. Urban, community garden, over 5 acres

### 2. Commercial

- a. Farmer's market, temporary/seasonal; see section 4.2
- b. Temporary outdoor retail sales; see section 4.2
- c. Temporary outdoor sales; seasonal; see section 4.2
- d. Temporary outdoor sales or events, seasonal; see section 4.2
- e. Temporary produce stand; see section 4.2
- f. Temporary trailer, as home sales office or construction trailer; see section 4.2

### 3. Wireless Telecommunications

- a. Carrier on wheels (non-emergency or event, no more than 120 days); see section 4.2
- Small cell installations (new support structures or collocation) on private property or ROW; see section 4.2

### C. Special Land Use Permit

The following uses are permitted only with a special land use permit:

### 1. Residential

a. Child care facility, 6 or more; see section 4.2

Created: 2021-09-13 12:05:39 [EST]

- b. Dwelling, apartment
- c. Senior housing; see section 4.2
- d. Shelter for homeless persons, 7—20; see section 4.2
- e. Shelter for homeless persons for no more than 6 persons; see section 4.2
- f. Transitional housing facilities, 7-20 persons; see section 4.2

### 2. Institutional/Public

a. Cultural facilities

#### 3. Commercial

- a. Barber shop/beauty salon or similar establishment
- b. Fuel pumps; see section 4.2
- c. Mini-warehouse; see section 4.2

### 4. Wireless Telecommunications

a. New support structure from 51 feet to 150 feet; see section 4.2

## D. Permitted Accessory

The following uses are permitted as accessory only to a principal use:

- 1. Residential
  - a. Accessory uses or structures
  - b. Dormitory

## 2. Commercial

- a. Personal services establishment
- b. Restaurants (non drive-thru)
- c. Retail 5,000 sf or less (with the exception of small box discount stores)

DIVISION 31. M (LIGHT INDUSTRIAL) DISTRICT

## Sec. 2.31.2. Permitted and special land uses.

Permitted uses and uses requiring special land use permits shall be as provided in Table 4.1 below. In cases where a use is permitted but there are supplemental use regulations for that use specified in article 4 of this chapter, such regulations shall also apply and must be complied with.

(Ord. of 8-2-2017, § 1(2.31.2))

### A. Permitted Uses

The following uses are permitted as of right under this code:

- 1. Agricultural Activities
  - a. Dairy
  - b. Keeping of livestock
  - c. Keeping of poultry/pigeons
  - d. Sawmill; temporary or portable
  - e. Urban Community Garden, up to 5 acres; see section 4.2

Created: 2021-09-13 12:05:39 [EST]

## 2. Institutional/Public

- a. Colleges, universities, research and training facilities
- b. Golf course or clubhouse, public or private; see section 4.2
- c. Government facilities
- d. Hospital or accessory ambulance service
- e. Places of worship; see section 4.2
- f. Swimming pools, commercial; see section 4.2
- g. Tennis courts, swimming pools, play or recreation areas, community; see section 4.2

- a. Adult daycare center, 7 or more; see section 4.2
- b. Alcohol outlet-package store, primary; see section 4.2
- c. Alcohol outlet- beer and/or wine store, beer growler, primary; see section 4.2
- d. Alcohol outlet-beer and wine, accessory to retail less than 12,000 sf (see also 4.1.3 (F)); see section 4.2
- e. Ambulance service or emergency medical services, private
- f. Animal hospital, veterinary clinic; see section 4.2
- g. Animal shelter/rescue center; see section 4.2
- h. Automobile brokerage; see section 4.2
- i. Automobile recovery and storage
- j. Automobile service station; see section 4.2
- k. Automobile or truck rental or leasing facilities; see section 4.2
- I. Automobile or truck sales; see section 4.2
- m. Automobile upholstery shop
- n. Automobile wash/was service; see section 4.2
- o. Automobile repair, major; see section 4.2
- p. Automobile repair, minor; see section 4.2
- q. Banks, credit unions or other similar financial institutions
- r. Barber shop/beauty salon or similar establishments
- s. Brewery, craft (micro-brewery)
- t. Brewpub/beer growler
- u. Building or construction office; see section 4.2
- v. Catering establishments
- w. Check cashing establishment, accessory; see section 4.2
- x. Check cashing establishment, primary; see section 4.2
- y. Child day care center (kindergarten), 7 or more
- z. Clinic, health services
- aa. Club, order or lodge, fraternal, non-commercial
- bb. Commercial greenhouse or plant nursery; see section 4.2
- cc. Contractor office, landscape; see section 4.2
- dd. Distillery (micro-distillery)
- ee. Dog day care; see section 4.2
- ff. Dog grooming; see section 4.2
- gg. Drive-in theater; see section 4.2
- hh. Drive-through facilities; see section 4.2
- ii. Dry cleaning agencies, pressing establishments or laundry pick-up stations
- jj. Fairground or amusement park; see section 4.2

- kk. Farmer's market, permanent; see section 4.2
- II. Fitness center
- mm. Fuel dealers or wholesalers
- nn. Heliport; see section 4.2
- oo. Kennel, breeding
- pp. Kennel, commercial
- qq. Kidney dialysis center
- rr. Medical or dental laboratories
- ss. Landscape business
- tt. Liquor store (see alcohol outlet); see section 4.2
- uu. Mini-warehouse; see section 4.2
- vv. Outdoor storage, commercial; see section 4.2
- ww. Parking, commercial lot; see section 4.2
- xx. Parking, commercial garage
- yy. Pawn shop, title loan; see section 4.2
- zz. Personal services establishment
- aaa. Printing or publishing establishments
- bbb. Recreational vehicle, boat and trailers sales and service
- ccc. Restaurants (non drive-thru)
- ddd. Retail, 5,000 sf or less (with the exception of small box discount stores)
- eee. Retail warehouses/wholesales providing sales of merchandise with no outdoor storage
- fff. Special events facility
- ggg. Taxi, ambulance or limousine service, dispatching or storage; see section 4.2
- hhh. Taxi stand
- iii. Trade shops

# 4. Industrial

- a. Alternative energy production
- b. Building materials or lumber supply establishment
- c. Contractor, general
- d. Contractor heavy construction, outside storage
- e. Contractor, special trade
- f. Crematorium; see section 4.2
- g. Fabricated metal manufacture without EPD permit required (Light manufacturing)
- h. General aviation airport; see section 4.2
- i. Heavy equipment repair service or trade
- j. Industrial, light
- k. Manufacturing, light
- I. Outdoor storage, industrial; see section 4.2
- m. Railroad car classification yards or team truck yards; see section 4.2
- n. Recovered materials facility wholly within a building; see section 4.2
- o. Recovered materials processing wholly within a building
- p. Recycling collection
- q. Recycling plant
- r. Research and testing facilities
- s. Towing or wreckage service
- t. Transportation equipment storage or maintenance (vehicle); see section 4.2
- u. Truck stop

- v. Truck terminal
- w. Vehicle storage yard
- x. Warehousing or storage

## 5. Communications – Utility

- a. Essential services
- b. Radio or television broadcasting studio
- c. Radio or television or broadcasting transmission facility
- d. Satellite television antenna; see section 4.2

### 6. Wireless Telecommunications

- a. Attached wireless telecommunication facility; see section 4.2
- b. Carrier on Wheels (declared emergency); see section 4.2

## B. Special Administrative Uses

The following uses are permitted only with administrative approval:

- 1. Agricultural
  - a. Urban, community garden, over 5 acres

#### 2. Commercial

- a. Farmer's market, temporary/seasonal; see section 4.2
- b. Temporary outdoor retail sales; see section 4.2
- c. Temporary outdoor sales; seasonal; see section 4.2
- d. Temporary outdoor sales or events, seasonal; see section 4.2
- e. Temporary produce stand; see section 4.2
- f. Temporary trailer, as home sales office or construction trailer; see section 4.2

## 3. Wireless Telecommunications

- a. Carrier on wheels (non-emergency or event, no more than 120 days); see section 4.2
- b. New support structure from 50 feet up to 199 feet; see section 4.2
- Small cell installations (new support structures or collocation) on private property or ROW; see section 4.2

### C. Special Land Use Permit

The following uses are permitted only with a special land use permit:

- 1. Institutional/Public
  - a. Cultural facilities
  - b. School, specialty; see section 4.2
  - c. School, vocational; see section 4.2

#### 2. Commercial

- a. Bus or rail stations or terminals for passengers
- b. Fuel pumps; see section 4.2
- c. Nightclub or late night establishment; see section 4.2
- d. Recreation, outdoor; see section 4.2
- e. Restaurants with a drive-thru configuration; see section 4.2

## D. Permitted Accessory

The following uses are permitted as accessory only to a principal use:

### 1. Commercial

- a. Fuel pumps, accessory to large scale retail within 1,000 feet of interstate highway interchange measured from ROW to property line; see section 4.2
- b. Service area, outdoor; see section 4.2

#### 2. Industrial

a. Incidental retail sales of goods produced or processed on the premises

## DIVISION 32. M-2 (HEAVY INDUSTRIAL) DISTRICT

## Sec. 2.32.2. Permitted and special land uses.

Permitted uses and uses requiring special land use permits shall be as provided in Table 4.1 below. In cases where a use is permitted but there are supplemental use regulations for that use specified in article 4 of this chapter, such regulations shall also apply and must be complied with.

(Ord. of 8-2-2017, § 1(2.32.2))

#### A. Permitted Uses

The following uses are permitted as of right under this code:

- 1. Agricultural Activities
  - a. Dairy
  - b. Livestock sales pavilion; see section 4.2
  - c. Sawmill; temporary or portable
  - d. Urban Community Garden, up to 5 acres; see section 4.2
- 2. Institutional/Public
  - a. Government facilities
  - b. Places of worship; see section 4.2

#### 3. Commercial

- a. Animal hospital, veterinary clinic; see section 4.2
- b. Animal shelter/rescue center; see section 4.2
- c. Automobile brokerage; see section 4.2
- d. Automobile recovery and storage
- e. Automobile service station; see section 4.2
- f. Automobile or truck sales; see section 4.2
- g. Automobile upholstery shop
- h. Automobile repair, major; see section 4.2
- i. Automobile repair, minor; see section 4.2
- j. Building or construction office; see section 4.2
- k. Check cashing establishment, accessory; see section 4.2
- I. Contractor office, landscape; see section 4.2
- m. Dog day care; see section 4.2
- n. Dog grooming; see section 4.2

- o. Drive-in theater; see section 4.2
- p. Dry cleaning agencies, pressing establishments or laundry pick-up stations
- q. Fairground or amusement park; see section 4.2
- r. Farmer's market, permanent; see section 4.2
- s. Fitness center
- t. Fuel dealers or wholesalers
- u. Heliport; see section 4.2
- v. Kennel, breeding
- w. Kennel, commercial
- x. Medical or dental laboratories
- y. Landscape business
- z. Mini-warehouse; see section 4.2
- aa. Outdoor storage, commercial; see section 4.2
- bb. Printing or publishing establishments
- cc. Retail, 5,000 sf or less (with the exception of small box discount stores)
- dd. Service area, outdoor; see section 4.2
- ee. Sexually oriented businesses; see section 4.2
- ff. Taxi, ambulance or limousine service, dispatching or storage; see section 4.2
- gg. Taxi stand
- hh. Trade shops

#### 4. Industrial

- a. Alternative energy production
- b. Brewery, Large scale
- c. Contractor, general
- d. Contractor heavy construction, outside storage
- e. Contractor, special trade
- f. Crematorium; see section 4.2
- g. Distillery, Large scale
- h. Fabricated metal manufacturing without EPD Permit Required (Light Manfacturing)
- i. General aviation airport; see section 4.2
- j. Heavy equipment repair service or trade
- k. Industrial, heavy
- I. Industrial, light
- m. Intermodal freight terminal, bus or rail freight or passenger terminal, or truck terminal
- n. Manufacturing, heavy; see section 4.2
- o. Manufacturing, light
- p. Manufacturing operations not housed within a building; see section 4.2
- q. Mines or mining operations, quarries, asphalt plants, gravel pits or soil pits; see section 4.2
- r. Outdoor storage, industrial; see section 4.2
- s. Railroad car classification yards or team truck yards; see section 4.2
- t. Recovered materials facility wholly within a building; see section 4.2
- u. Recovered materials processing wholly within a building
- v. Recycling collection
- w. Recycling plant

- x. Research and testing facilities
- y. Salvage yard (junkyard); see section 4.2
- z. Storage yard, except vehicle; see section 4.2
- aa. Storage yard for vehicles; see section 4.2
- bb. Towing or wreckage service; see section 4.2
- cc. Transportation equipment storage or maintenance (vehicle); see section 4.2
- dd. Truck stop
- ee. Truck terminal
- ff. Vehicle storage yard
- gg. Warehousing or storage

## 5. Communications – Utility

- a. Essential services
- b. Radio or television broadcasting studio
- c. Radio or television or broadcasting transmission facility
- d. Satellite television antenna; see section 4.2

### 6. Wireless Telecommunications

- a. Attached wireless telecommunication facility; see section 4.2
- b. Carrier on Wheels (declared emergency); see section 4.2

## B. Special Administrative Uses

The following uses are permitted only with administrative approval:

- 1. Agricultural
  - a. Urban, community garden, over 5 acres

## 2. Commercial

- a. Farmer's market, temporary/seasonal; see section 4.2
- b. Temporary outdoor retail sales; see section 4.2
- c. Temporary outdoor sales; seasonal; see section 4.2
- d. Temporary outdoor sales or events, seasonal; see section 4.2
- e. Temporary produce stand; see section 4.2
- f. Temporary trailer, as home sales office or construction trailer; see section 4.2

### 3. Wireless Telecommunications

- a. Carrier on wheels (non-emergency or event, no more than 120 days); see section 4.2
- b. New support structure from 50 feet up to 199 feet; see section 4.2
- Small cell installations (new support structures or collocation) on private property or ROW; see section 4.2

## C. Special Land Use Permit

The following uses are permitted only with a special land use permit:

- 1. Institutional/Public
  - a. School, specialty; see section 4.2
  - b. School, vocational; see section 4.2

### 2. Commercial

- a. Bus or rail stations or terminals for passengers
- b. Fuel pumps; see section 4.2
- c. Nightclub or late night establishment; see section 4.2

#### 3 Industria

a. Fabricated metal manufacturing with EPD Permit Required (Heavy Manufacturing)

## D. Permitted Accessory

The following uses are permitted as accessory only to a principal use:

#### 1. Industrial

a. Incidental retail sales of goods produced or processed on the premises

## Sec. 2.32.5. Solid waste facility/landfill use provisions. [RESERVED]

Any solid waste facility, solid waste handling facility, or landfill must obtain a special land use permit from the City Council and a modification or addition of zoning conditions that specifically authorizes and identifies all necessary zoning requirements for each such facility. If granted, the zoning district classification for such property shall be identified as M-2 (Conditional Landfill). [TMOD-22-001]

### **CHAPTER 27: ZONING ORDINANCE**

## ARTICLE 3 – OVERLAY DISTRICT REGULATIONS

**DIVISION 1. OVERLAY DISTRICT** 

**DIVISION 1. OVERLAY DISTRICTS** 

Sec. 3.1.1. Overlay districts generally.

Overlay districts are supplemental to the zoning district classifications established in article 2 of this chapter. This section shall supersede the applicability statements in each overlay district except as provided in subsection (F) of this section, and are applicable as follows:

- A. All development and building permits for lots located, in whole or in part, within any overlay district shall meet all of the regulations of the underlying zoning district in which they are located as well as all of the regulations of the applicable overlay district.
- B. For new development after the effective date of the ordinance from which this chapter is derived, when no complete application for a land disturbance or building permit has been filed with respect to a property located within an overlay district and the property has conditions of zoning that were approved prior to, and in conflict with the overlay district regulations contained in this article, the overlay district regulations shall prevail. If a condition of zoning does not conflict with the overlay district regulations, the condition of zoning shall remain applicable to the property.
- C. For existing development, if overlay district regulations conflict with the conditions of zoning applicable to property within in an overlay district, the existing zoning conditions remain applicable to the property.
- D. If overlay district regulations conflict with other regulations contained in this chapter, the overlay district regulations shall prevail.
- E. The use of property may be permitted without rezoning if listed as allowed by the overlay. Uses allowed by the underlying zoning in article 4 of this chapter, shall also be permitted in the overlay district, unless they are listed as prohibited within the overlay district.
- F. Each application for a business license, land disturbance permit, building permit or sign permit, which involves the development, use, exterior alteration, exterior modification or addition of any structure, must demonstrate compliance with all overlay district regulations, subject to article 8 of this chapter, nonconforming uses, structures and buildings.

Stonecrest, Georgia, Code of Ordinances Created: 2021-09-13 12:05:39 [EST]

(Supp. No. 1)

- G. The zoning district designations contained in article 3 of this chapter, titled Overlay District Regulations, were not revised to reflect the new zoning district designations utilized in the updated zoning ordinance. Any discontinued zoning district references contained in this article 3 of this chapter shall therefore be construed using the conversion chart contained in Table 1.1 of article 1 of the zoning ordinance, and applied as appropriate to the updated provision of the zoning ordinance.
- H. When a plan package for a proposed development is submitted for conceptual plan review or a final design package approval for a land disturbance or building permit application, the governing district by related to design or dimensional standards by which the development will be reviewed under must be clearly stated. That governing district standards must be associated with either the underlying zoning district, or an authorized district as permitted by the applicable Overlay Tier at the time of application submittal.
- I. If the governing underlying district does not match the existing underlying district, the city may initiate a rezoning of the underlying property to the governing district, with property owner approval, at any point after final plat approval or the issuance of a Certification of Occupancy.

(Ord. of 8-2-2017, § 1(3.1.1))

Sec. 3.1.2. Purpose and intent.

Each Subarea Overlay has its own purpose and intent based on original overlay requirements.

(Ord. of 8-2-2017, § 1(3.1.2))

Sec. 3.1.3. Plan submittal, review and approval.

- A. Pre-submittal conference. Prior to the submittal for review of a land disturbance or building permit application for property located within an overlay district, the applicant and the staff shall have a preliminary meeting to discuss the submittal requirements.
- B. Conceptual plan submittal requirements. As part of any land-disturbance permit, building permit, or sign permit application, the applicant shall submit to the director of planning a conceptual plan package and a final design package. Each package must include full architectural and landscape plans and specifications. The submitted plans must include a site plan, architectural elevations and sections; renderings depicting the building design including elevations and architectural details of proposed buildings, exterior materials and colors, and plans and elevations of all hardscape, landscape and signs, all of which shall demonstrate that the proposed design is in compliance with all the requirements of the applicable overlay district and the underlying zoning classification. The plans must clearly state the governing district requirements by which the plans will be reviewed. If the proposed development is also located in an historic district as designated in the Code, the development shall also comply with the regulations established for the historic district in chapter 13.5 of the DeKalb County Code.
- C. Review by staff. Staff will review the conceptual plans for compliance with specifications and design guidelines contained in this zoning ordinance for the governing district requested by the

applicant. If the application fails to comply with any section in this zoning ordinance, the application shall be marked "failed compliance," shall be returned to the applicant with any comments and/or redlines for revisions, and may be re-submitted with corrections addressing the staffs comments and/or redlines for further consideration. Once the application is found to be in compliance, the final design shall be forwarded to the director of planning for approval.

- 1. Where the director of planning determines that said plans comply with the requirements of the overlay district, the director of planning shall approve the plans for compliance as part of the application for land disturbance, building or signs permits.
- 2. Where the director of planning determines that submitted conceptual plans do not comply with the requirements of this chapter, then the director of planning shall notify the applicant in writing of the manner in which the conceptual plans fail to comply with such requirements. All applications shall be considered and decided by the director of planning within 30 days of receipt of a complete application.
- 3. Any appeal to vary overlay district development standards shall be to the zoning board of appeals pursuant to article 7 of this chapter.
- D. Fees. Plans shall be accompanied by an application and payment of a fee in an amount determined by the city council.

(Ord. of 8-2-2017, § 1(3.1.3))

Sec. 3.1.4. Conceptual plan package review.

- A. The conceptual plan package shall include the following:
- 1. A narrative addressing the proposed development explaining how it meets the purpose, intent, and standards of this article. The narrative shall include a statement of what governing district review standards will be applied. The narrative shall include a tabulation of the approximate number of acres for each different land use type within the project, the approximate number of dwelling units by type, the approximate gross residential density, the approximate commercial density as well as square feet, the common open space acreage, the approximate open space acreage, the anticipated number, type and size of recreational facilities and other public amenities, and the legal mechanism for protecting and maintaining common/public open, as required in article 5 of this chapter;
- 2. A site location map showing the proposed development, abutting properties, the access connections of the proposed development to surrounding and existing development, and transitional buffer zones, if required;
- 3. A multi-modal access plan, prepared at a scale not greater than one inch equals 100 feet, to demonstrate a unified plan of continuous access to and between all structures in the proposed development and adjacent properties where connections are appropriate. The multi-modal access plan shall cover the entire proposed development along with public right-of-way of adjoining streets and any other property lying between the subject property and any primary or secondary streets. Safe and convenient pathways shall be provided from sidewalks along streets to each structure entrance,

including pedestrian access routes across parking lots and between adjacent buildings within the same development. Connections to available transportation nodes, such as driveways, sidewalks, and bike paths shall be shown along adjacent streets and those entering adjoining properties. Where an existing or planned public transportation station or stop is within 1,250 feet from the nearest boundary of the subject property, the access plan shall show how pedestrians may safely travel from such station or stop to the subject property. Where an existing or planned bike path is located within 1,500 feet from the nearest boundary of the subject property, the access plan shall show how safe, continuous and convenient bicycle access shall be provided to the subject property.

- 4. Two copies of a plan drawn to a designated scale of not less than one inch equals 100 feet, certified by a professional engineer or land surveyor licensed by the state, presented on a sheet having a maximum size of 24 inches by 36 inches, and one 8½ inches by 11 inches reduction of the plan. A .jpg copy of the plan shall be e-mailed to the director of planning. If presented on more than one sheet, match lines shall clearly indicate where the several sheets join. Such plan shall contain the following information:
- a. Boundaries of the entire property proposed to be included in the development, with bearings and distances of the perimeter property lines;
- b. Scale and north arrow, with north, to the extent feasible, oriented to the top of the plat and on all supporting graphics;
- c. Location and approximate dimensions in length and width, for landscape strips and required transitional buffers, if any;
- d. Existing topography with a maximum contour interval of five feet and a statement indicating whether it is an air survey or field run;
- e. Delineation of any floodplain designated by the Federal Emergency Management Agency, United States Geological Survey, or City of Stonecrest;
- f. Delineation of any jurisdictional wetlands, as defined by section 404 of the Federal Clean Water Act;
- g. Approximate delineation of any significant historic or archaeological feature, grave, object or structure marking a place of burial if known, and a statement indicating how the proposed development will impact it;
- h. Delineation of all existing structures and whether they will be retained or demolished;
- i. General location, in conceptual form, of proposed uses, lots, buildings, building types and building entrances;
- j. Height and setback of all existing and proposed buildings and structures;
- k. Location, size and number of all on-street and off-street parking spaces, including a shared parking analysis, if shared parking is proposed;

- I. Identification of site access points and layout, width of right-of-way and paved sections of all internal streets;
- m. Conceptual plans for drainage with approximate location and estimated size of all proposed stormwater management facilities and a statement as to the type of facility proposed;
- n. Development density and lot sizes for each type of use;
- o. Areas to be held in joint ownership, common ownership or control;
- p. Identification of site access points and layout, width of right-of-way and paved sections of all internal streets;
- q. Location of proposed sidewalks and bicycle facilities, trails, recreation areas, parks, and other public or community uses, facilities, or structures on the site;
- r. Conceptual layout of utilities and location of all existing and proposed utility easements having a width of ten feet or more;
- s. Standard details of signs, sidewalks, streetlights, driveways, medians, curbs and gutters, landscaped areas, fencing, street furniture, bicycle lanes, streets, alleys, and other public improvements demonstrating compliance with the design guidelines for the overlay district; and
- t. Seal and signature of the professional preparing the plan.
- 5. Two copies of the conceptual building designs including elevation drawings drawn to a scale of not less than one-sixteenth-inch equals one foot showing architectural details of proposed building, exterior materials, all of which demonstrate that the proposed design is in compliance with the Subarea Overlay District in which it is located. Drawings shall be presented on a sheet having a maximum size of 24 inches by 36 inches, along with one 8½ inches by 11 inches reduction of each sheet. A .pdf copy of the drawings shall be e-mailed to the director of planning. If the drawings are presented on more than one sheet, match lines shall clearly indicate where the several sheets join.
- 6. Lighting plan. See article 5 of this chapter.
- 7. Traffic study. See article 5 of this chapter.

(Ord. of 8-2-2017, § 1(3.1.4))

Sec. 3.1.5. Final design package.

Upon receiving and addressing the city's comments with respect to the conceptual design package, the applicant must submit the final design package, including color .pdf copies, for review and approval. The final design package must contain a statement of which governing district standards are being applied, full architectural and landscape plans, site plan, elevations, section renderings depicting the building design containing elevations and architectural detailing of proposed buildings, exterior materials and color, and plans and elevations of hardscape landscape and signs all of which must demonstrate compliance with overlay district regulations. All items and specifications necessary for obtaining land

disturbance and building permits must be submitted with the final design package. The applicant may submit the final design package simultaneously with the land disturbance or building permit application, as applicable.

(Ord. of 8-2-2017, § 1(3.1.5))

Sec. 3.1.6. – Overlay Use table.

Table 3.1 indicates the permitted uses within the overlay zoning districts. Even though a use is listed as an allowable use within a particular base zoning district, additional use restrictions may apply based on the applicable overlay zoning district requirements specified in this article.

- A. The uses listed in Table 3.1 shall be permitted only within the zoning overlay districts identified, and no use shall be established and no structure associated with such use shall be erected, structurally altered or enlarged unless the use is permitted as:
- 1. A permitted use (P);
- 2. A special use (SP) subject to the special land use permit application procedures specified in article 7 of this chapter;
- 3. An administratively approved use (SA) subject to the special administrative permit procedures specified in article 7 of this chapter;
- 4. An accessory use (PA) as regulated by article 4 of this chapter. Table 3.1 does not list all accessory uses but clarifies uses acceptable as accessory, though not typically considered principal uses for the zoning classification.
- 5. Uses lawfully established prior to the effective date of this zoning ordinance.
- B. Any use not listed in Table 3.1, below, or interpreted to be allowed by the director of planning pursuant to section 4.1.2 is prohibited. Any applicant denied a permit to allow a use of property in a zoning district other than as provided in this section may file an appeal before the zoning board of appeals as provided in article 7 of this chapter.
- C. If there is a conflict between Table 3.1 and the text of this chapter, the text shall prevail.

The Code of the City of Stonecrest, Georgia, Chapter 27 ZONING ORDINANCE ARTICLE 3. OVERLAY DISTRICT REGULATIONS

Table 3.1 Overlay Use Table

Land Use	Stonecrest Area Overlay	st A	геа Оvе		Interstate Corridor Overlay*	nterstate 20 Corridor Overlay*	50	Arabia Mountain Conservation Overlay*	noitɔəʔ əəʔ
"Key: P - Permitted use					Т1	T2	T3		
Pa - Permitted as an accessory Use			-						-
SA - Special administrative permit required SP - Special Land Use Permit (SLUP) required X - Prohibited Use						E	ē		
* Note: Uses permitted in Tiers 5 and 6 of the Stonecrest Area Overlay and the Arabia Mountain Conservation Overlay are determined by the underlying zoning district, though the Overlay takes precedence.	T1 T2	T3	T4 T5*	*91	sU bəxiM	<del>aamaolava</del> svU bəxiM aamaolava	sU bəxiM n <del>əmqoləv</del> ə		
AGRICULTURAL ACTIVITIES						uĮ	Ц		
Agriculture and Forestry									
Sawmill, Temporary or portable <del>sawmill</del>		q.							_
Animal Oriented Agriculture									
RESIDENTIAL									
Dwellings									
Dwelling, apartment	SP SP		SP						
High rise apartment	<del>dS</del> <del>dS</del>		<del>ds</del>						
	•								ĺ

The Code of the City of Stonecrest, Georgia, Chapter 27 ZONING ORDINANCE ARTICLE 3. OVERLAY DISTRICT REGULATIONS

Land Use	Stone	crest	Area	Stonecrest Area Overlay		ersta	Interstate 20	Arabia Mountain	uoi
					<u>86</u>	Corridor Overlay*	<u>*</u>	Conservation Overlay*	toec sect
"Key: P - Permitted use					T1	Т2	. T3		
Pa - Permitted as an accessory Use		10			11				10
SA - Special administrative permit required SP - Special Land Use Permit (SLUP) required X - Prohibited Use					ıəwaojə/				
	T1 T2		3 74	T5*	se De <i>i</i>				
* Note : Uses permitted in Tiers 5 and 6 of the Stonecrest Area Overlay and the Arabia Mountain Conservation Overlay are determined by the underlying zoning district, though the Overlay takes precedence.					U bəxiM	U bəxiM	U bəxiM		
Housing and Lodging		$\dashv$	-		<u> </u>				
Bed and Breakfast homes								<b>a</b> t	
Bed and breakfast establishments	<u>а</u>	SP	۵	۵				٩	
Bed and breakfast, home stay	a.	24			-				7
Child <del>caring</del> care home, up to 5	<u>ط</u>	۵	_						
Child <del>caring</del> care facility, 6 or more	<u>а</u>	_	۵						
Extended stay hotel/motel, Motel, Extended Stay	SP SP	SP	SP		×	×	×	×	
		1	1		1		_	-	Ī

The Code of the City of Stonecrest, Georgia, Chapter 27 ZONING ORDINANCE ARTICLE 3. OVERLAY DISTRICT REGULATIONS

Land Use	Stone	ecresi	t Are	Stonecrest Area Overlay		Interstat Corridor Overlay*	Interstate 20 Corridor Overlay*	Arabia Mountain Conservation Overlay*	
"Key: P - Permitted use						T1	T2 T3		
Pa - Permitted as an accessory Use		10							
SA - Special administrative permit required SP - Special Land Use Permit (SLUP) required X - Prohibited Use									
	T1 T	T2 T3	3 74	T5*	*91				4.2
* Note: Uses permitted in Tiers 5 and 6 of the Stonecrest Area Overlay and the Arabia Mountain Conservation Overlay are determined by the underlying zoning district, though the Overlay takes precedence.						sU bəxiM n	eU bəxiM n eU bəxiM n		ee Section
INSTITUTIONAL/PUBLIC									3
Community Facilities									
Utility structure necessary for the transmission or distribution of services						a.	a a		
Education		-	1					-	
Private educational services, home occupation Educational use, private	Ь	_							>
School, Private kindergarten, elementary, middle or high <del>schools</del>	<u>а</u>	_	۵			۵	<u>а</u>		>
School, Public kindergarten, elementary, middle or high	Ь	۵	۵			۵	<u>a</u>		>
School, Vocational <del>schools</del>	<u>а</u>	<u> </u>	<u>α</u>				<u>а</u>		>
School, Specialized <del>schools</del>	Ь	۵.	۵			4	<u>a</u>		>
	_		$\frac{1}{2}$	1	1	1	1		4

The Code of the City of Stonecrest, Georgia, Chapter 27 ZONING ORDINANCE ARTICLE 3. OVERLAY DISTRICT REGULATIONS

Land Use	Stone	ecres	t Are	Stonecrest Area Overlay		Interstat	Interstate 20		Arabia Mountain	
						Overlay*	- * - *	<u>,                                    </u>	Overlay*	
"Key: P - Permitted use						T1	T2	T3		
Pa - Permitted as an accessory Use						μ		μ		
SA - Special administrative permit required SP - Special Land Use Permit (SLUP) required X - Prohibited Use						nelopmer		nelopmer		
			<u> </u>	T4 T5*	*9L	e De		e De		2.4
* Note: Uses permitted in Tiers 5 and 6 of the Stonecrest Area Overlay and the Arabia Mountain Conservation Overlay are determined by the underlying zoning district, though the Overlay takes precedence.						esU bəxiM r	esU bəxiM r	esU bəxiM r		ee Section
COMMERCIAL				-		۱۱ _		ار -		<u>S</u>
Automobile, boat and trailer sales and service										
Automobile recovery and, storage									×	
Automobile repair or <del>maintenance,</del> minor	<u>×</u>	×	Δ_			_			×	
Boat sales Recreational vehicle boat and trailer sales and service	<u>a</u>	0	_						×	>
Trailer or RV salesroom and lot	a. a.	d-	<b>a</b>						ж	<b>&gt;</b>
Office		1	1	-						
Accounting office	a.	d-	<u>a</u> .			a.	a.	a.		
Building, landscape, heavy construction contractor office (material, equipment, storage)	d.	d-	<u>a</u>				]			<b>\</b>
100										

The Code of the City of Stonecrest, Georgia, Chapter 27 ZONING ORDINANCE ARTICLE 3. OVERLAY DISTRICT REGULATIONS

Engineering or architecture office	<b>a</b>	ᅀ	a.	a.		գ	а	<b>a</b>		
Finance office or banking	<b>a</b>	d.	a.	a.		<b>a</b>	a.	<b>a</b>		
General Business Office	<b>a</b>	d.	a.	<u>а</u> .						
Insurance Office	а	ф	a.	ar ar		ф	a.	a.		
Legal Office	đ	<del>d</del>	d.	a.		<b>a</b>	<b>a</b>	<del>a</del>		
Medical Office	<b>a</b>	d.	a.	<u>а</u> .		a.	а	<b>a</b>		
Real Estate Office	<b>a</b>	ф	d.	a.		<b>a</b>	d.	<b>a</b>		
Office, Heavy Construction contractor	۵	Ь	Ь	۵		<u> </u>				>
Office, Landscape Contractor	Ь	Ь	Ь	۵						>
Office, Professional	Ь	Ь	Ь	Ь		۵	۵	۵		
Land Use	Stor	Jecre	st A	Stonecrest Area Overlay	erlay		Interstate 20 Corridor Overlay*	e 20	Arabia Mountain Conservation Overlay*	
"Key: P - Permitted use						<u> 1</u>	172	<u>T3</u>		
Pa - Permitted as an accessory Use					_					
SA - Special administrative permit required SP - Special Land Use Permit (SLUP) required X - Prohibited Use						9sU I		əsN I	tuəm	2.4 noi
	<b>T</b> 1	Т2	Т3	4T	T5* T6*	* oexiM nl	<del>noleve</del> O o9xiM nl	noleyeD DexiM nl	аојаласј	гее геср

The Code of the City of Stonecrest, Georgia, Chapter 27 ZONING ORDINANCE ARTICLE 3. OVERLAY DISTRICT REGULATIONS

* Note : Uses permitted in Tiers 5 and 6 of the Stonecrest Area Overlay and the Arabia Mountain Conservation Overlay are determined by the underlying zoning district, though the Overlay takes precedence.											
Recreation and Entertainment											
Recreation, Indoor recreation (bowling alleys, movies, and other activities conducted wholly indoors	<u>a</u>	ط		_		ط	ط	<u>a</u>			
Recreation Outdoor <del>recreation (miniature golf, batting cages, tennis, Go-cart and other outdoor activity)</del>	۵	Ь	_	۵	_	×	×	×		>	
Retail					1		$\dagger$	$\frac{1}{2}$			
Apparel or accessories store	<b>a</b>	<b>a</b>	<b>a</b>	a.		at-	<u>a</u> t	at-			
Art supply store						a.	CIL.	QL.			
				1							

Land Use	Stonecrest Area Overlay Interstate 20 Corridor Overlay*	Interstate 20 Corridor Overlay*	Arabia Mountain Conservation Overlay*	Z.₽ noitɔ
"Key: P - Permitted use		T1 T2 T3		ες εες

The Code of the City of Stonecrest, Georgia, Chapter 27 ZONING ORDINANCE ARTICLE 3. OVERLAY DISTRICT REGULATIONS

Pa - Permitted as an accessory Use SA - Special administrative permit required SP - Special Land Use Permit (SLUP) required X - Prohibited Use						velopment	rnəmqoləv	velopment		
* Note : Uses permitted in Tiers 5 and 6 of the Stonecrest Area Overlay and the Arabia Mountain Conservation Overlay are determined by the underlying zoning district, though the Overlay takes precedence.				<del>_</del>	*91 *51	r∍O əs∪ bəxiM nl	v∍O əsU bəxiM nl	r∍O əsU bəxiM nI		
Book, greeting card, or stationery store	4	a.	a.	ar ar		a.	а.	գ		
Camera or photography	a.	a.	a.	a.		a.	a.	<b>a</b>		
Computer or computer software store	d.	a.	a.	a a		a.	ф.	ф.		
Electrical supply store						a.	ф.	a.		
Farm or garden supply store	*	×				a.	a.	<b>a</b>		
Florist	4	ar a	ar ar	ar ar		a.	ф.	գ		
Specialty food stores (e.g., coffee, ice cream) (see alcohol outlet)	d.	ar ar	ar ar	ar ar		a.	a.	q.		
Fuel dealers, manufacturers or wholesalers	a.	a.	a.	a.					*	
Fuel pumps	×	×	×	×					×	>
Furniture, home furnishings and equipment store						a.	գ	գ		
General merchandise store						a.	ф.	գ		
Gift, novelty, or souvenir store	d.	d.	7	ar ar		a.	at.	at		
Gold buying, precious metals	d.	ar ar	d.	a.						
103										

The Code of the City of Stonecrest, Georgia, Chapter 27 ZONING ORDINANCE ARTICLE 3. OVERLAY DISTRICT REGULATIONS

Grocery stores (see alcohol outlet)	ф	ਰ	ф	a.	a.				
Hardware store or other building materials store	<del>d</del>	ਰ			<del>d</del>	at	<b>a</b>	գ	
Hobby, toy or game store	ф	ਰ			at.				
Jeweiry store	d.	đ	<b>a</b> .	t et	a.	<b>a</b>	a <u>t</u>	գ	
Music or music equipment store (retail)	<del>d</del>	ਰ	đ	a.	ф.	a.	<b>d</b>	<b>a</b>	
News dealer or news store	<del>d</del>	ਰ	đ	a.	a.	<b>라</b>	<b>a</b>	<b>a</b>	
Office supplies and equipment store	đ	ਰ	ф	t t	ਰ	аĻ	<del>d</del>	由	
Paint, glass and wallpaper store						<b>a</b> t	а	գ	
	l	l	ľ	l					I

The Code of the City of Stonecrest, Georgia, Chapter 27 ZONING ORDINANCE ARTICLE 3. OVERLAY DISTRICT REGULATIONS

Land Use	Ston	ecre	st Are	Stonecrest Area Overlay		Interstate 20	te 20	Arabia Mountain	
						Corridor Overlay*	<u> </u>	Conservation Overlay*	
"Key: P - Permitted use					11	1	T3		
Pa - Permitted as an accessory Use					*`				
SA - Special administrative permit required SP - Special Land Use Permit (SLUP) required X - Prohibited Use									
* Note : Uses permitted in Tiers 5 and 6 of the Stonecrest Area Overlay and the Arabia Mountain Conservation Overlay are determined by the underlying zoning district, though the Overlay takes precedence.	Т1 .	Т2 -		T4 T5* 1	*97	vəO əsU bəxiM nl vəO əsU bəxiM nl	vəO əsU bəxiM nl		See Section 4.2
Pet supply store	ф	a.	<del>d</del>	ф	<b>a</b>		_		
Pharmacy or drug store (see alcohol outlet)	a.	a.	ar ar	ф	<u>a</u>	<b>a</b>	ф		
Radio, television or consumer electronics store	d.	d.	a a	ф	<del>d</del>	<u>a</u>	<b>a</b>		
Retail, 5,000 sf or less (with the exception of small box discount stores)	۵		Ь	۵					
Retail, over 5,000 sf (see also shopping center, with the exception of small box discount stores	۵	<u> </u>	<u>a</u>	۵					
<del>Specialty store</del>	a.	a.	a.	ф	a.	<u>a</u>	ф		
Sporting goods or bicycle sale	ф	<u>а</u> .	ar ar	a.	a.	a.	at-		
Thrift, secondhand, antique store	q.	d.	d.	<b>4</b>					
		1	1		1	1	_	<u> </u>	

The Code of the City of Stonecrest, Georgia, Chapter 27 ZONING ORDINANCE ARTICLE 3. OVERLAY DISTRICT REGULATIONS

Trade shops: electrical, plumbing, heating/cooling, roofing/siding, with no outside	Ь	Ь	Ь	۵				
storage								
Variety store	ar ar	<u>a</u>	<b>a</b>	at.	a.	a.	a	
Videotape sales and rental store					a.	a.	a	
Temporary Commercial Uses								
Temporary outdoor sales or events	<u>а</u>	Ь	Ь					>
Restaurant/Food establishments								
Transportation and Storage								

The Code of the City of Stonecrest, Georgia, Chapter 27 ZONING ORDINANCE ARTICLE 3. OVERLAY DISTRICT REGULATIONS

Land Use	Stonec	rest /	Stonecrest Area Overlay Interstate 20 Corridor Overlay*	erlay	Interstate Corridor Overlay*	state 2 dor lay*		Arabia Mountain Conservation Overlay*	
"Key: P - Permitted use		_		_	T1	T2	T3		
Pa - Permitted as an accessory Use					μ	μ	μ		
SA - Special administrative permit required SP - Special Land Use Permit (SLUP)					uəwdo	uəwdo	uəwdo		
					evelo	oleve	oleve		
* Note : Uses permitted in Tiers 5 and 6 of the Stonecrest Area Overlay and the Arabia Mountain Conservation Overlay are determined by the underlying zoning district, though the Overlay takes precedence.	T1 T2	<u>T</u> 3	T4 T5	*91 *51	□ əsU bəxiM nl	□ əsU bəxiM nl	O əsU bəxiM nl		See Section 4.2
Services									
Animal grooming									
Business service establishment					<b>a</b>	d.	q.		
Kennel, breeding <del>or boarding</del>	×	×	×		×	×	×		
Linen and diaper service, garment pressing, alterations and repair					q.	a.	a.		

The Code of the City of Stonecrest, Georgia, Chapter 27 ZONING ORDINANCE ARTICLE 3. OVERLAY DISTRICT REGULATIONS

Land Use	Ston	ecres	t Are	Stonecrest Area Overlay		Interstate 20	20	Arabia Mountain	
						Corridor Overlay*		Conservation Overlay*	
"Key: P - Permitted use					T1	T2	T3		
Pa - Permitted as an accessory Use									
SA - Special administrative permit required SP - Special Land Use Permit (SLUP) required X - Prohibited Use									ζ.
* Note : Uses permitted in Tiers 5 and 6 of the Stonecrest Area Overlay and the Arabia Mountain Conservation Overlay are determined by the underlying zoning district, though the Overlay takes precedence.	T1 .		<u></u> 23	T4 T5* T6*	* esU bəxiM nl	<del>traemoolava</del> asU baxiM nl	<del>InemnoleveD</del> esU bexiM nl	tnamaolavaCl	4 noitɔəʔ əəʔ
Photoengraving, typesetting, electrotyping	at -	a.	<b>a</b>						
Photographic studios	a.	ar ar	<b>a</b> .		<b>a</b> .	a.	<b>a</b>		
Plumbing, HV/AC equipment establishments with no outdoor storage	d.	a a	<b>a</b> -		-				
Publishing or printing establishments	d.	a a	<b>a</b> .						
Quick copy printing store	at T	a.	<b>a</b> .		<b>a</b> t	a.	<b>a</b>		
Services, Medical and Health			1		-	-			
Health services clinic	d.	d.	<u>a</u> .	at .	<del>a</del>	<del>a</del>	<b>a</b>		
Home healthcare service	a.	a.	<b>a</b> .						
Medical or dental laboratories	ם	ar ar	<b>a</b> .		<b>a</b>	а	<b>a</b>		
Services, Repair									
									Ī

The Code of the City of Stonecrest, Georgia, Chapter 27 ZONING ORDINANCE ARTICLE 3. OVERLAY DISTRICT REGULATIONS

Furniture upholstery or repair; home appliance repair or service	*	ж	<b>y</b>	<b>*</b>				
Radio, television and similar home appliance repair service					a.	а	<b>a</b>	
Personal service, repair (watch, shoes, jewelry)	a.	d.	4		<b>a</b>	ᅀ	<b>a</b>	
INDUSTRIAL								
Alcohol or alcoholic beverage manufacturing								
Automobile/truck manufacturing								
Brick, clay, tile, or concrete products terra cotta manufacturing								

The Code of the City of Stonecrest, Georgia, Chapter 27 ZONING ORDINANCE ARTICLE 3. OVERLAY DISTRICT REGULATIONS

Land Use	Stonecrest Area Overlay	rest	۸rea (	) Verla		Interstate 20	5 20	Arabia Mountain	
					<u>5</u> 8	Corridor Overlay*		Conservation Overlay*	
"Key: P - Permitted use					T1	T2	Т3		
Pa - Permitted as an accessory Use					μ	μ	μ		
SA - Special administrative permit required SP - Special Land Use Permit (SLUP) required X - Prohibited Use					ielopmen	uəwdojə <i>i</i>	uəwdojə,		
* Note : Uses permitted in Tiers 5 and 6 of the Stonecrest Area Overlay and the Arabia Mountain Conservation Overlay are determined by the underlying zoning district, though the Overlay takes precedence	T1 T2	Т3	T4 .	T5* T6*	*- vəQ əsU bəxiM nl	vəQ əsU bəxiM nl	v∍O əsU bəxiM nl		See Section 4.2
Cement, lime, gypsum, or plaster of Paris manufacturing									
Compressed gas fuel station	3t 3t	31	ф		<u> </u>				
Chemical manufacture, organic or inorganie									
Distillation of bones or glue manufacture		+							
Dry cleaning plant		<b>a</b> .							
Dye works									
Explosive manufacture or storage		-							
Fabricated metal manufacture									
Fat rendering or fertilizer manufacture									
		ļ							

The Code of the City of Stonecrest, Georgia, Chapter 27 ZONING ORDINANCE ARTICLE 3. OVERLAY DISTRICT REGULATIONS

General aviation airport  Lee manufacturing plant Incineration of garbage or refuse when conducted within an enclosed plant Industrial, light  Leather manufacturing or processing  Leather manufacturing or processing	
sn conducted within an enclosed plant	
en conducted within an enclosed plant	
Leather manufacturing or processing	
<u>Light malt beverage manufacturer (See also Brewpub)</u>	8
Light m Manufacturing, light	

The Code of the City of Stonecrest, Georgia, Chapter 27 ZONING ORDINANCE ARTICLE 3. OVERLAY DISTRICT REGULATIONS

					L				
Land Use	stonec	rest	Area (	Stonecrest Area Overlay		Interstate 20 Corridor Overlay*	20	Arabia Mountain Conservation Overlay*	
"Key: P - Permitted use					T1	T2	T3		
Pa - Permitted as an accessory Use					11	ונ	μ		
SA - Special administrative permit required SP - Special Land Use Permit (SLUP) required X - Prohibited Use					uəwdojə	uəwdojə	uəmdolə		
	T1 T2	T3	<u> 7</u>	T5* T6	- Dev	vəQ e	vəQ e		2.4
* Note : Uses permitted in Tiers 5 and 6 of the Stonecrest Area Overlay and the Arabia Mountain Conservation Overlay are determined by the underlying zoning		'				sO be	ed Use		oction •
district, though the Overlay takes precedence.					kiM n	κiΜ n	kiM n		es əəs
Paper or pulp manufacture						I	I		<b>&gt;</b>
Petroleum or inflammable liquids production, refining		-							>
Radioactive materials: utilization, manufacture, processing or emission						<u> </u>			>
Railroad car classification yards or team truck yards		4							>
Recovered materials facility wholly within a building		<b>d</b>							>
Recovered materials processing wholly within a building		<b>a</b>							>
Recycling plant		<b>a</b>							
Repair/manufacture of clocks, watches, toys, electrical appliances, electronic, light sheet	<del> </del>	d.			├──				
(,									

The Code of the City of Stonecrest, Georgia, Chapter 27 ZONING ORDINANCE ARTICLE 3. OVERLAY DISTRICT REGULATIONS

Research <del>, experimental or testing laboratories</del> and training facilities		<b>a</b>					
Rubber or plastics manufacture		a.					
Smelting: copper, iron, zinc, or ore							
Storage yard for <del>damaged or confiscated</del> vehicles	×			×	×		
Towing or wreckage service		<del>a</del>					
Truck stop <del>or terminal</del>						×	
Truck Terminal						×	
Warehousing or Storage	Ь	<b>a</b>				×	

The Code of the City of Stonecrest, Georgia, Chapter 27 ZONING ORDINANCE ARTICLE 3. OVERLAY DISTRICT REGULATIONS

Land Use	Stonecrest Area Overlay		Interstate 20 Corridor Overlay*	e 20	Arabia Mountain Conservation Overlay*	
"Key: P - Permitted use			T1 T2	<u>T3</u>		-
Pa - Permitted as an accessory Use SA - Special administrative permit required SP - Special Land Use Permit (SLUP) required X - Prohibited Use						
* Note : Uses permitted in Tiers 5 and 6 of the Stonecrest Area Overlay and the Arabia Mountain Conservation Overlay are determined by the underlying zoning district, though the Overlay takes precedence.	72 73 74 75	. T6*	ed esU bexiM n ed esU bexiM n	əQ əsU bəxiM n		See Section 4.2
COMMUNICATION — UTILITY	-	-			-	
Electric transformer station, gas regulator station or telephone exchange						
WIRELESS TELECOMMUNICATION (cell tower)				-		

## **CHAPTER 27: ZONING ORDINANCE**

## ARTICLE 3 – OVERLAY DISTRICT REGULATIONS

## DIVISION 4. ARABIA MOUNTAIN CONSERVATION OVERLAY DISTRICT

## Sec. 3.4.5. Principal uses and principal structures.

- A. The principal uses of land and structures which are allowed in the AMCOD are as is provided by the applicable underlying zoning district, except for those listed in B below, subject to the limitations and standards contained within this district. Additional permitted uses are as follows:
  - 1. Recreation, passive and Nature preserve.
  - 2. Dog Parks.
  - 3. Bed and Breakfast homes.
  - 4. Outdoor Concert halls.
  - 5. Urban Gardens.
- B. Prohibited uses. The following principal uses of land and structures shall be prohibited within the AMCOD:
  - Sexually-oriented businesses.
  - 2. Drive-in Theater.
  - 3. Fairground or Amusement Park.
  - 4. Swimming pools as part of a commercial Recreation, Outdoor use or Recreation club; but not including swimming pools incidental to Open space, clubhouse or pool amenity.
  - 5. Coliseum or stadium, except for outdoor Concert Halls.
  - 6. Nightclub or late night establishment.
  - 7. Outdoor storage, mini-warehouses, and storage buildings.
  - 8. Pawn shops.
  - 9. Mortuary or Crematorium.
  - 10. Alcohol Outlets.
  - 11. Salvage yards and junk yards.
  - 12. Motel or Extended Stay Motel.
  - 13. Shelter for homeless persons.
  - 14. Transitional housing facility.
  - 15. Fuel Dealers, Fuel Pumps and Accessory Fuel Pumps.
  - 16. Automobile and truck rental and leasing, Automobile brokerage, Automobile mall, Automobile recovery and storage, Automobile rental and leasing, Automobile repair and maintenance, major, Automobile repair and maintenance, minor, Automobile sales, Automobile service station, Automobile upholstery shop, Automobile wash/wax service, Recreational vehicle, +boat and trailer sales and

Created: 2021-09-13 12:05:39 [EST]

service, Freight service, Transportation equipment and storage or maintenance (vehicle), and Vehicle storage yard. [TMOD-22-001]

- 17. Commercial parking garage/structure; Commercial parking lots.
- 18. Convenience store.
- 19. Drive-through facilities.
- 20. Personal service establishments.
- 21. Check cashing facility.
- 22. Heavy equipment storage.
- 23. Truck stops.
- 24. Warehouses.
- 25. Solid waste disposal, Private industry solid waste disposal facility.
- 26. Bus station or terminal.
- 27. Ambulance service facility, Private ambulance service, Dispatch office.

(Ord. No. 2019-02-001, § 1, 2-11-2019)

## Sec. 3.4.7. Lot coverage.

Except as provided in Sub-Section 3.4.9.A., Conservation communities, lot coverage within the AMCOD shall not exceed 25 percent of net lot area. Net lot area refers to the total area intended to be subdivided as shown on a city approved site plan submitted for a land disturbance permit or preliminary plat, exclusive of the area intended to be dedicated for street or utility rights of way or easements, see definition of net lot area (lot area, net) in Article 9, Definitions.

(Ord. No. 2019-02-001, § 1, 2-11-2019)

## Sec. 3.4.8. Clearing and grading of lots.

No lot as shown on a city approved site plan submitted for a land disturbance permit or preliminary subdivision plat shall be cleared and graded to an extent exceeding 35 percent of the net lot area before subdivision. This does not apply to individual single-family lots as shown on a city approved final subdivision plat, see Sub-Section. 3.4.9.A, Conservation communities. Said limitation is intended to permit 25 percent lot coverage as allowed in section 3.4.7 above, and to permit appropriate slopes from the remaining natural land contours to the finished site grades.

(Ord. No. 2019-02-001, § 1, 2-11-2019)

## Sec. 3.4.9. Development standards.

There shall be no impervious surfaces with in the 75 foot stream buffer. All dwelling units shall be provided convenient access to all green space throughout the development via pedestrian paths or trails.



## A. Conservation Communities (residential \( \frac{1}{2} \) subdivisions).

Maximum density: Eight dwelling units to the acre of total land area excluding undevelopable areas listed below:

- 1. Streams and stream buffers.
- 2. Wetlands.
- 3. Rock outcroppings.
- 4. Slopes steeper than 1:2 slope.
- 5. Sites of archaeological significance.
- 6. Floodplains.
- 7. Areas intended to be dedication for right of way.

Minimum lot width: 70 feet as measured from the front building setback line; except for a lot on a culde-sac, which shall have a measurement of 35 feet

*Minimum lot area:* 7,500 square feet, except that each lot on the periphery of the development is at least 10,000 square feet.

Minimum side-yard setback: Ten feet.

Maximum single-family dwelling lot coverage: 50 percent of each individual single family residential lot in a conservation community as shown on an approved subdivision plat.

*Greenspace:* A minimum of 30 percent of the total land area shown on an approved preliminary subdivision plat must be designated greenspace. A minimum of 65 percent of the greenspace should be in a contiguous tract.

Green space may consist of:

- 1. Natural undisturbed areas.
- 2. Passive recreational areas.
- 3. Trails and Green ways.
- 4. Bikeways and paths.
- Mature wooded areas.

Greenspaces shall be preserve and maintained by one of the following:

- 1. Establishment of a mandatory home owner's association (HOA) to own and maintain the common green space.
- 2. Dedication of legally described and platted "greenspace" to a land trust.

Minimum building setback adjacent to public or private street(s):

- From thoroughfares, arterials and collectors: 30 feet.
- Local streets: 20 feet.
- 3. Road Specifications. All roads shall be built in accordance with Chapter 14. In the event of a conflict, the provisions of this section shall control. The design of the streets must be designed as noted below with the approval of the City Engineer:
  - 1. Minimal amount of cul-de-sac streets by providing more than one entrance to the to the development and interconnect streets as much as possible.
  - 2. Cul-de-sac streets must minimize the amount of impervious surface by limiting the internal radius to 35 feet and the width of the paved lane to 16 feet. Use grass and vegetation for the inner circle of turn-arounds, rather than paving the whole area. Declare the HOA responsible for the maintenance of the grassy area in the neighborhood bylaws.
  - 3. Omit curbs where possible.
  - 4. As an alternative to curbs and gutters, allow run off from roofs and pavements to pass immediately through grass swales or infiltration basins. Use plant materials that will absorb rainwater and act as a natural filter to oil and pollution.
  - 5. Provide marked, paved paths for non-vehicular traffic within the development and connecting neighboring residential and commercial areas.
- C. Buffer Requirements. An exterior boundary buffer is required (per community/subdivision). The land area designated to the exterior buffer may be used as part of the required greenspace. The buffer area shall not be included as part of any platted residential lot within the community/subdivision.

Lots less than 10,000 sq. ft.	25 ft.
Lots between 10,000—15,000 sq. ft.	30 ft.
Lots greater than 15,000 sq. ft.	50 ft.

D. *Trails.* Trails maybe constructed with in the buffer. The maximum width is eight feet and must be located within the first 25 percent of the buffer furthest from the exterior boundary line.

(Ord. No. 2019-02-001, § 1, 2-11-2019)

## Sec. 3.4.13. Recording of conservation easements.

The director of planning shall record, after approval by the city attorney and the city council, conservation easements within the Arabia Mountain Natural Resource Protection Conservation Overlay District which are made in favor of City of Stonecrest, Georgia.

(Ord. No. 2019-02-001, § 1, 2-11-2019) [TMOD-22-001]

#### **CHAPTER 27: ZONING ORDINANCE**

## ARTICLE 3 – OVERLAY DISTRICT REGULATIONS

## DIVISION 5. STONECREST AREA OVERLAY DISTRICT

## Sec. 3.5.15.2. Cluster village mixed-use zone (Tier V).

- A. Statement of purpose and intent. The primary intent of Tier V is to encourage single-family detached residential developments with associated neighborhood commercial and office uses to serve the convenience needs of the local community in a village or cluster concept. This tier provides for the preservation of open space while allowing compatible development that complements the other Stonecrest Overlay District development categories. Tier V also seeks to preserve the rural and scenic beauty of Arabia Mountain Preserve while providing flexibility to allow for creativity in site design and development. The goal of Tier V is to minimize the environmental and visual impacts of new development on natural resources and historically and culturally significant sites and structures while encouraging residential and neighborhood commercial development in a well planned community.
- B. Permitted principal uses and structures. All properties in Tier V shall be governed by all of the underlying zoning district regulations and the requirements of this section. In addition, all properties in Tier V may be used for the following principal uses of land and structures:
  - Adult day care facility.
  - 2. Bed and breakfast.
  - 3. Child day care facility.
  - 4. Assembly hall.
  - 5. Cultural facility.
  - 6. Detached single-family dwelling.
  - 7. Office uses.
  - 8. Personal care facility.
  - 9. Place of worship.
  - 10. Retail, excluding drive-through facilities, automobile service stations, commercial amusements, convenience store, liquor stores, package store, and video arcades, pool halls, and Small Box Discount Stores.
  - 11. Office/medical.
  - 12. Personal services establishment.
- C. Accessory uses and structures. The following accessory uses of land and structures shall be authorized in Tier V: Cluster Village Mixed-Use Zone
  - 1. Uses and structures which are customarily incidental and subordinate to the permitted principal uses and structures in this district.
  - 2. Open space, clubhouse or pool amenity area.
- Prohibited uses. The following principal uses of land and structures are prohibited in Tier V: Cluster Village Mixed-Use Zone:
  - 1. Kennels.

- 2. Junkyard.
- 3. Tire retreading and recapping.
- 4. Sexually oriented businesses.
- 5. Go-cart concession.
- 6. Outdoor storage.
- 7. Automobile repair, major.
- 8. Hotel/motel.
- 9. Automobile sales.
- 10. Temporary outdoor sales.
- 11. Pawn shops.
- 12. Liquor stores.
- 13. Nightclubs.
- 14. Late-night establishments.
- 15. Car Automobile wash, self service.
- 16. Self-storage.
- 17. Funeral home.
- 18. Mortuary.
- 19. Crematorium.
- 20. Farm equipment and supplies sales establishment.
- 21. Multifamily dwelling unit.
- E. Lot width, lot area and setbacks.
  - 1. All single-family detached residential dwellings located on Klondike Road, Plunkett Road or Rockland Road must have a minimum of 100 feet of frontage as measured along the public street frontage.
    - a. Minimum lot area. 15,000 square feet.
    - b. Minimum setback requirements.
      - i. Front yard. 35 feet.
      - ii. Side yard. 35 feet.
      - iii. Rear yard. 40 feet.
      - iv. Interior side yard. Ten feet.
  - 2. All single-family detached residential lots which are located on new roadways must have a minimum of 50 feet of frontage as measured along the public street frontage.
    - a. Minimum lot area. 5,000 square feet.
    - b. Minimum setback requirements.
      - i. Front yard. Minimum of ten feet and a maximum of 25 feet.
      - ii. Side yard. 15 feet.

- iii. Rear yard. 20 feet.
- iv. Interior side yard. Five feet.
- Reserved.
- 4. Office and commercial uses may not be located along Klondike or Rockland Road. Any uses otherwise authorized in Tier V shall be clustered together in a "village" or "hamlet" setting and must include convenient access to neighboring residential communities in a manner that preserves the open space on the lot. Such uses must be developed in a manner that also preserves the rural and scenic nature of Tier V and is compatible with the natural design and forestation of the Arabia Mountain Preserve. Such uses must be developed in a manner that minimizes the environmental and visual impact of new development on the existing natural landscape and the historically and culturally significant sites and structures. To the extent possible, developments must be constructed in a manner that preserves the bucolic nature and farming community appearance of Tier V.
  - a. Office and commercial uses must be a maximum of 2,500 square feet per tenant space.
  - b. Single-use structures must be a maximum of 10,000 square feet.
  - c. Lot width and lot area. Office and commercial lots must be a minimum of 20,000 square feet.
- F. *Height of buildings and structures.* No building or structure may exceed 35 feet in height or two stories whichever is less.
- G. Required parking. The minimum number of required parking spaces must be as provided in the underlying zoning district regulations except as follows:
  - 1. Residential, single-family detached: Minimum of two spaces.
  - 2. Retail uses, personal service uses, and other commercial and general business uses, including food stores: Minimum of four spaces per 1,000 square feet of gross floor area.
  - 3. Office and clinic uses: Minimum of three spaces per 1,000 square feet of gross floor area.
  - 4. Parking space area requirements must comply with the provisions of section 6.1.3.
- H. Sidewalks. A landscape strip must be provided between the curb and the pedestrian travel lane in compliance with land development standards. Sidewalks must be provided along the right-of-way of all public streets.

(Ord. of 8-2-2017, § 1(3.5.15.2); Ord. No. 2019-11-001, § 1, 11-25-2019) [TMOD-19-006]

#### **CHAPTER 27: ZONING ORDINANCE**

#### ARTICLE 3 – OVERLAY DISTRICT REGULATIONS

#### DIVISION 33. INTERSTATE 20 CORRIDOR COMPATIBLE USE OVERLAY DISTRICT

#### Sec. 3.33.5. Principal uses and structures.

The principal uses of land and structures which are allowed in the I-20 Corridor Overlay District are as provided by the applicable zoning district, subject to the limitations and standards contained within this division. All properties zoned C-1 (Local Commercial) District, C-2 (General Commercial) District, O-I (Office-Institutional) District, O-D (Office-Distribution) District, M (Industrial) and any RM (Multifamily Residential) District shall be used in accordance with the underlying zoning district and/or for the following principal uses of land and structures in mixed use developments subject to the standards and limitations contained within this division.

- A. Animal hospital, veterinary clinic, pet supply store, animal grooming shop, and boarding and breeding kennel as an interior accessory use.
- B. Art gallery and art supply store.
- C. Automobile services as follows:
  - 1. Minor automobile repair and maintenance, subject to the requirements of section 4.2.14.
  - 2. Retail a Automobile parts and tire stores.
- D. Bank, credit union and other similar financial institution.
- E. Business service establishment.
- F. Child daycare center and kindergarten.
- G. Communications uses as follows:
  - 1. Radio and television broadcasting station.
  - 2. Telephone business office.
- H. Community facilities as follows:
  - 1. Cultural facilities.
  - Noncommercial club or lodge.
  - 3. Utility structure necessary for the transmission or distribution of service. [TMOD-22-001]
- Dwellings including apartments, condominiums, and multifamily units. Mixed-use developments may include any combination above plus retail or office uses, subject to the requirements of the I-20 Overlay District regulations.
- J. Educational uses as follows:
  - 1. Vocational schools.
  - 2. Private schools, elementary, middle or high school.
  - 3. Public school, elementary, middle or high
  - 3.4. Specialized non-degree schools to include ballet, music, martial arts, etc.

- K. Movie theater, bowling alley, and other recreational facilities where such activities are wholly enclosed within a building. Nightclubs are permitted only in Tier 1 (maximum 10,000 square feet in floor area), subject to approval of the planning and development director and business license requirements.
- L. Office uses, including the following and similar service, business and professional office uses as follows:
- 1. Accounting, auditing and bookkeeping office.
- 2. Engineering and architectural office.
- 3. Building and construction contractor.
- 4. Financial services office.
- 5. Insurance office.
- 6. Legal office.
- 7. Medical office.
- 8. Real estate office.
- 9. Wholesale sales office.
- M. Place of worship.
- N. Restaurants.
- O. Retail sales as follows:
- 1. Apparel and accessories store.
- 2. Book, greeting card, and stationery store.
- 3. Camera and photographic supply store.
- 4. Computer and computer software store.
- 5. Convenience store.
- 6. Farm and garden supply store.
- 7. Florist.
- 8. Food stores including bakeries.
- 9. Furniture, home furnishings and equipment store.
- 10. General merchandise store.
- 11. Gift, novelty, and souvenir store.
- 12. Hardware store.
- 13. Hobby, toy and game store.
- 14. Jewelry store.
- 15. Music and musical equipment store.
- 16. News dealers and newsstand.
- 17. Office supplies and equipment store.
- 18. Quick copy printing store.

- 19. Radio, television and consumer electronics store.
- 20. Specialty store.
- 21. Sporting goods and bicycle store.
- 22. Variety store.
- 23. Videotape sales and rental store.
- P. Retail building supplies as follows:
  - 1. Electrical supply store.
  - 2. Hardware and other building materials establishments.
  - 3. Paint, glass and wallpaper store.
- Q. Services, medical and health as follows:
  - 1. Health service clinic.
  - 2. Medical and dental laboratories.
  - 3. Offices of health service practitioners.
  - 4. Pharmacy and drugstore.
  - 5. Private ambulance and emergency medical services.
- R. Services, personal, as follows:
  - 1. Barber shop, beauty shop, and similar personal service establishments.
  - 2. Laundry and dry-cleaning store.
  - 3. Funeral home.
  - 4. Linen and diaper service, garment pressing, alteration and repair.
  - 5. Photographic studios.
- S. Services, repair, as follows:
- 1. Home appliance repair and service.
- 2. Jewelry repair service.
- 3. Radio, television and similar home appliance repair service.
- 4. Furniture upholstery and repair shop.
- 5. Shoe repair store.
- T. Shopping center.
- U. Taxi stand and taxi dispatching office.
- V. Tennis center, club and facilities.
- W. Fitness center and health center.
- X. Hotel.

(Ord. of 8-2-2017, § 1(3.33.5))

#### Sec. 3.33.6. Prohibited uses.

- A. The following principal uses of land and structures shall be prohibited within the I-20 Corridor Compatible Use Overlay District:
  - 1. Boarding and breeding kennels as a primary use.
  - 2. Storage yard for damaged automobiles or confiscated automobiles.
  - Tire retreading and recapping.
  - 4. Sexually oriented businesses.
  - 5. Reserved.
  - 6. Go-cart concession.
  - 7. Outdoor equipment and materials storage.
  - 8. Heavy repair shop and trade shop.
  - 9. Extended stay motels.
  - 10. Used cars sales as a primary use.
  - 11. Temporary and/or seasonal outdoor sales.
  - 12. Title and pawn shops.
  - 13. Liquor stores.
  - 14. Night clubs excluded in Tiers 2 and 3.
  - 15. Salvage yards/junkyards.
  - Automobile, wash/Wax Self-service car wash and detailing.
  - 17. Self-storage.
  - 18. Small Box Discount Stores

(Ord. of 8-2-2017, § 1(3.33.6)), [TMOD-19-005]

**CHAPTER 27: ZONING ORDINANCE** 

ARTICLE 4 – USE REGULATIONS

DIVISION 1. OVERVIEW OF USE CATEGORIES AND USE TABLE

Sec. 4.1.3. Use table.

Table 4.1 indicates the permitted uses within the base zoning districts. Even though a use is listed as an allowable use within a particular base zoning district, additional use restrictions may apply based on the applicable overlay zoning district requirements specified in article 3 of this chapter, overlay districts.

A. The uses listed in Table 4.1 shall be permitted only within the zoning districts identified, and no use shall be established and no structure associated with such use shall be erected, structurally altered or enlarged unless the use is permitted as:

- 1. A permitted use (P);
- 2. A special use (SP) subject to the special land use permit application procedures specified in article 7 of this chapter;
- 3. An administratively approved use (SA) subject to the special administrative permit procedures specified in article 7 of this chapter;
- 4. An accessory use (PA) as regulated by this article 4 of this chapter. Table 4.1 does not list all accessory uses but clarifies uses acceptable as accessory, though not typically considered principal uses for the zoning classification.
- 5. Uses lawfully established prior to the effective date of this zoning ordinance.
- B. Any use not listed in Table 4.1, below, or interpreted to be allowed by the director of planning pursuant to section 4.1.2 is prohibited. Any applicant denied a permit to allow a use of property in a zoning district other than as provided in this section may file an appeal before the zoning board of appeals as provided in article 7 of this chapter.
- C. If there is a conflict between Table 4.1 and the text of this chapter, the text shall prevail.
- D. Prohibited Uses. The following uses are considered contrary to the vision and intent of the City's Comprehensive Plan, and would be detrimental to the city's continuing effort to adhere to that vision, and are prohibited city wide.

Distillation of bones or glue manufacture

**Dry Cleaning Plant** 

Dye Works

**Explosive Manufacture or storage** 

Fat rendering or fertilizer manufacture

Fuel Manufacture

Incineration of garbage or refuse

Landfills

Paper or Pulp Manufacture

Petroleum or inflammable liquids production/refining

Radioactive materials storage and processing

Rubber or plastics manufacture

Disposal or storage of Solid waste disposal of hazardous/toxic materials solid waste, including the application of thermal treatment technology

#### Item VIII. e.

# The Code of the City of Stonecrest, Georgia, Chapter 27 ZONING ORDINANCE ARTICLE 4. USE REGULATIONS

Smelting copper, iron, zinc or ore

Sugar refineries

Tire retreading or recapping

.

Table 4.1. Use Table

							l use				SA -	•						tive	e p	err	nit f	rom	Con	nmur	nity
	Pa	- P(	erm	ш	ea	as	an a	cces	sory	use	SP -							erm	nit	(SL	UP)				
Use		ı	10	8	7					HR- 1,2, 3		RN C					C- 2			M -2	MU -1			-4,5	See Sectio n 4.2
AGRICULTUR	AL				<u> </u>				<u> </u>	<u> </u>	<u> </u>		_									<u> </u>	<u> </u>	<u> </u>	
Agriculture a	nd	For	estr	у																					
Commercial greenhouse or plant nursery	₽														₽	P	무		4	<u> </u>	<u>ф</u>				<del>√</del>
Sawmill, Temporary or portable sawmill	Р																		Р	Р					<b>\</b>
Animal Orien	teo	gA b	ricu	ltu	re																				
RESIDENTIAL																									
Dwellings																									
Dwelling, High-rise apartment										P			S P										Р	Р	
Accessory uses or structures	P a	Pa	Pa		l	P a	Pa	Pa	Pa	Pa	Pa	Pa	P a	Pa			P a	Pa	<del>ф</del>	<del>Pa</del>	Pa	Ра	Pa	Pa	<b>√</b>
Housing and	Lo	dgin	g											•											
Bed and breakfast establishme nt	S P	SP	SP				SP	SP	SP	SP			Р	Р		P	Р					Р	Р	Р	✓

	S P	<del>SP</del>	<del>SP</del>			S D	<del>SP</del>	<del>SP</del>	<del>SP</del>	<del>SP</del>		<del>SP</del>													<b>√</b>	
Child <del>caring</del> care home, 5 or less		SP	SP			S P	SP					SP	P	Р	Р	Р	P			9	SP	SP	SP	SP	<b>√</b>	
Child <del>caring</del> care facility, 6 or more													P	SP	SP	Р	P			9	SP	SP	SP	SP	<b>√</b>	
Hotel/motel, Extended stay hotel/motel													S P			- 1	S P					SP	SP	SP	<b>√</b>	
INSTITUTION	L AL,	/PUI	L BLIC	<u></u>														_					<u>                                     </u>			
Community F	ac	ilitie	S																							
Place of worship	S P	SP	SP			S P	SP	SP	SP	SP		SP	Р	Р	P	P	Р	Р	₽	<del>P</del>	Р	Р	Р	Р	ŀ	/
Recreation, Outdoor																	Р	Р	P	₽					\ \	/
Swimming Pools, commercial	S P	SP	SP	S P	S P	S P	SP	SP	SP	SP	SP	SP	P	Р		Р	Р	Р	₽			Pa	Pa	Pa	,	/
Tennis courts, swimming pools, play or recreation areas, community	а	Pa	Pa			P a	Pa	Pa	Pa	Pa	Pa	Pa	P	Р		Р	Р	Р	₽			Pa	Pa	Pa		/
Education																										
Colleges, universities, research and												Р	Р		Р	Р	Р	Р	P		Pa	Pa			`	/

	1		1		1	1		1	_	1		_	_	1	_	_	_	_		_	_				т п
training facilities																									
Educational use, private Private educational services, home occupation		Pa	Ра	1	ı	P a	Pa	Pa	Pa	Pa		Pa						Р			Pa	Pa			<b>√</b>
Private kindergarten , elementary, middle or	Р	SP	SP	S P		S P	SP	SP	SP	SP	SP	SP	Р	Р		Р	Р	Р				SP	SP	SP	√
high <del>schools</del>																	_								
School, Public kindergarten , elementary, middle or		P	P	P	P	P	P	P	Р	P	P	P	Р	P		P	P	P			P	P	P	P	
high																									
School, Specialized schools													Р	Р		P	Р		S P	SP	Р	Р	Р	Р	√ 
School, Vocational <del>schools</del>								SP	SP	SP			Р	Р	Р	Р	Р		S P	SP	Р	Р	Р	Р	✓
COMMERCIA	L		_		,				•	•							•		•			•	•		
Automobile,	bo	at a	nd t	rai	ler	Sa	iles a	nd s	servi	ce															
Automobile	Π	_	Π	Τ	Γ	Τ	ı	ı	ı	ı			Ь	l <sub>D</sub>	1	Ь	Ь		ь			ı	ı	I	
Automobile brokerage													P	Р		Р	Р		+						<b> </b>
Boat sale- Recreational																Р	Р		Р						√

vehicle, boat																						
and trailer																						
sales and																						
service																						
Service																						
Automobile			П										Р	Р		P	Р					<b>√</b>
repair <del>or</del>																						,
maintenance																						
, minor																						
, minor																						
Automobile		+	П	Н						Н				Р		P	P					<b>√</b>
repair or														ľ			.					`
maintenance																						
, major																						
Automobile	$\vdash$	+	H	H	$\dashv$			<del>                                     </del>		H			H	P	$\vdash$	P	P					
upholstery														ľ		[	<b>'</b>					
shop																						
Retail	$\vdash$	$\dagger$	H	H	$\dashv$					H			Ω.	₽	$\vdash$	P	Н					✓
automobile																						<b> </b>
parts or tire																						
ľ																						
<del>store</del>																						
Service area,			Н	$\dashv$										Р		P	Pa					✓ <b>·</b>
outdoor														ΙI								`
outdoor														a		<del>a</del>						
Trailer or			П										4	₽		P						<b>√</b>
<del>RV</del>																						•
salesroom																						
and lots																						
<del>ana iots</del>																						
Office			ш					<u> </u>	<u> </u>										<u> </u>			
011100																						
Accounting						Pa	<del>Pa</del>	<del>Pa</del>		4	₽	4	4	乜	<del>1</del>			P	<del>P</del>	4	<del>1</del>	
<del>office</del>																						
	$oxed{oxed}$		Ц	Ц	Ц					Щ				Ш			Щ					
Building,														Р	Р	Р	Р					<b>✓</b>
<del>landscape,</del>																						
<del>heavy</del>																						
construction																						
contractor																						
office																						
<del>(material,</del> · .																						
<del>equipment,</del>																						
<del>storage)</del>																						

Contractor			Τ	Τ	Τ			Ι						Π			Π	Π							
office, heavy																									
construction																									
Contractor																	Р	Р	Р	Р					✓
office,																									
landscape																									
Engineering								<del>Pa</del>	<del>Pa</del>	<del>Pa</del>			₽	₽	₽	₽	₽	₽	₽	₽	<del>P</del>	₽	P	P	
<del>or</del>																									
architecture office																									
				$\downarrow$																					
Finance								<del>Pa</del>	<del>Pa</del>	<del>Pa</del>			₽	P	₽	P	₽	₽			P	P	P	P	
<del>office or</del>																									
<del>banking</del>																									
Office,								Pa	Pa	Pa			Р	Р	Р	Р	Р	Р			Р	Р	Р	Р	
Professional																									
<del>General</del>																									
<del>business</del>																									
<del>office</del>																									
-Insurance								Pa	Pa	Pa			₽	P	P	₽	₽	P			P	₽	₽	P	
<del>office</del>																									
Legal office								<del>Pa</del>	<del>Pa</del>	<del>Pa</del>			₽	₽	₽	₽	₽	₽			P	P	P	P	
Office,			T	T	T	T		Pa	Pa	Pa	1		Р	Р	Р	Р	Р	Р			Р	Р	Р	Р	
Medical																									
<del>office</del>																									
Real estate			T	T	T	l		Pa	Pa	Pa			₽	₽	₽	₽	₽	₽			P	₽	P	P	
<del>office</del>																									
Recreation ar	nd	Ent	ert	ain	me	nt	<u> </u>	<u> </u>			1	<u> </u>							<u> </u>			<u> </u>	<u> </u>	<u> </u>	L

Use		10	8	7			HR- 1,2, 3	MH P	RN C	OI T	S	- 1	2	D		-2	-1		-3	-4,5	See Sectio n 4.2
Recreation, Indoor recreation (bowling alleys, movie theatres and other activities conducted wholly indoors)											P	P	P	P	P	P	P	P	P	P	
Recreation, Outdoor recreation (miniature golf, batting cages, tennis, Go- cart and other outdoor activities)	S P													P	유						<b>√</b>
Special events facility										<del>P</del> SP	<del>P</del> SP			<del>P</del> SP	<del>P</del>	4					
Retail						<u> </u>	•				· ·										
Apparel or accessories store											<del>P</del>	Þ	<del>P</del>				<del>P</del>	P	<del>L</del>	₽	
Book, greeting											P	₽	<del>P</del>	P			₽	₽	₽	₽	

j <del>u.</del>							 													
<del>card, or</del>																				
stationery																				
<del>store</del>																				
Camera or										₽	₽	₽	P			P	₽	P	P	
<del>photograph</del>																				
<del>y</del>																				
Computer				$\dashv$						Р	P	₽	₽			P	₽	P	P	
<del>or</del>																				
computer																				
software																				
<del>store</del>																				
				$\dashv$				-		₽	P	P	P	4	P	P	<del>P</del>	P	P	<del></del>
<del>Convenienc</del>																				ľ
<del>e store (see</del>																				
<del>alcohol</del>																				
<del>outlet or</del>																				
<del>fuel pumps</del>																				
<del>accessory)</del>																				
Farm or	P									₽	₽	₽	₽	P		₽	₽			
<del>garden</del>																				
<del>supply</del>																				
<del>store</del>																				
Florist								₽		₽	₽	₽	P			P	P	P	P	
								a												
News								P	P	P	P	P	P	<del>-</del>	P	P	P	P	P	
dealer or								ľ			ľ	ľ			•	•	<u>'</u>		•	
news store																				
Office			_					_		P	Г	P	<u></u>	4		P	P	P	P	
Office											۲	۲	۲	4						
supplies and																				
equipment																				
store																				
Pawn shop,		_		$\dashv$			_				H	P	P	<del>-</del>			_	_	_	/
title loan												<u>ا</u>		۳						✓
Pet supply										Р	Р	Р	Р	<del>P</del>		Р	Р			
store																				
<b>-</b>																				

Item VIII. e.

Specialty							₽	Þ	P	P	P		P	Þ	Þ	P	
food stores							a										
<del>(e.g.,</del>																	
<del>coffee, ice</del>																	
<del>cream) (see</del>																	
<del>alcohol</del>																	
<del>outlet)</del>																	

Use	RL G	R- 10 0	;  7	·  e	5 <b> </b> 1	RS M			HR- 1,2, 3	MH P	RN C				C- 1		O D		M -2			MU -3	-4,5	See Sectio n 4.2
Gift, novelty, or souvenir store												ф Ф		₽	<del>P</del>	₽	4			<del>P</del>	4	4	<del>P</del>	
Gold buying, precious metals															<del>P</del>	₽	₽							
-Grocery stores (with the exception of Small Box Discount Stores, see alcohol outlet)							<del>Pa</del>	<del>Pa</del>	<del>Pa</del>					₽	₽	₽	₽			Þ	₽	₽	₽	
Hardware store or other building materials store														₽	P	₽	<del>P</del>	₽	<b>P</b>	₽	₽	₽	₽	
Hobby, toy or game store														₽	P	P	P			P	₽	₽	₽	
-Jewelry store														P	₽	P	₽			P	P	P	₽	
Music or music equipment store (retail)														₽	₽	₽	₽			₽	₽	₽	₽	
News dealer or news store												<del>P</del>	Þ	P	₽	₽	₽	P	₽	₽	₽	₽	₽	
Office supplies and equipment store														₽	₽	₽	₽	₽		₽	₽	₽	₽	
Pet supply store														<del>P</del>	₽	₽	P	₽		<del>P</del>	P			

Pharmacy or				Т	Pa	Pa	Pa	Pa	P	Pa	P	P	₽	P			P	P	P	P	
<del>drug store</del>		$  \  $	-						a												
<del>(see alcohol</del>		$  \  $	-																		
<del>outlet)</del>																					
Radio,		П		T								₽	₽	P			P	P	P	₽	
<del>television or</del>			-																		
<del>consumer</del>			-																		
<del>electronics</del>			-																		
<del>store</del>																					
Specialty		H	$\dashv$	$\top$					T		P	P	₽	P			P	₽	₽	₽	
<del>store</del>																					
Sporting		H	7	Ť					T		P	₽	₽	P			P	P	P	P	
<del>goods or</del>			-																		
<del>bicycle sale</del>																					
Thrift,		П		T								₽	<del>1</del>		<del>1</del>						
<del>secondhand,</del>		$  \  $	-																		
<del>antique store</del>																					
Trade shops:									Р	Р		Р	Р	Р	Р	Р					
<del>electrical,</del>																					
<del>plumbing,</del>																					
<del>heating/coolin</del>																					
<del>g,</del>																					
roofing/siding,																					
<del>with no</del>																					
<del>outside</del>									1												
<del>storage</del>																					

Use	RE	RL	R-	R-	R-	R-	RS	MR	MR	HR-	МН	RN	ΟI	01	N	С	С	0	MI	M	MU	MU	MU	MU	See
		G	10	8	7	6	М	-1	-2	1,2,	Р	c		Т	s	-	-	D	╽┟	-2	-1	-2	-3	-4,5	Sectio
			0	5	5	0				3						1	2								n 4.2
- <del>Variety</del>													₽		₽	₽	₽		H	2	P	P	P		
store (with													a												
<del>the</del>																									
<del>exception</del>																									
<del>of Small</del>																									
<del>Box</del>																									

			_	_					_															<u> </u>
<del>Discount</del> <del>Stores)</del>																								
Temporary Co	mr	nerc	ial	Use	es				•	•	•					•						•		
Eating and Dri	nki	ng e	sta	blis	hm	nents	6																	
Brewery, Craft (micro- brewery)													F	P F	0		F		S	iU	SU	SU	SU	<b>√</b>
Distillery, Craft (micro- distillery) Transportation	n aı	nd S	tor	age									F	P F	0		F	)	S	U	SU	SU	SU	<b>✓</b>
Taxi, ambulance or limousine service, dispatch; office only (novehicle parking)												P			P		P	₽		P	P	P	P	
Taxi Stand/Lift, Uber Parking/EV Parking Services												P	P	Р	Р	P	Р	<del>P</del>	<del>P</del>	Р	P	P	P	
Animal hospitals, veterinary clinic														Р	Р	Р	Р	<del>P</del>	₽	Р	Р			✓
Animal shelter/rescu e center	SP															Р	Р	₽	₽					✓
Banks, credit unions, or							Pa	Pa	a	Pa		Р	Р	Р	Р	Р		P		Р	Р	Р	Р	

other similar financial institutions																							
Barber shop/beauty salon or similar establishment s							Pa	Pa	Pa		P a	P	Р	P	P	P	4		P	Р	Р	Р	
Check cashing establishment , accessory														Р	Р		₽	<del>다</del>	Р	Р	Р	Р	√
Check cashing establishment , primary	ı														Р		₽						√
Child day care center (kindergarten) -7 or more							Р	Р	Р	Р	Р	P	Р	Р	Р	P	4		Р	Р	Р	Р	<b>√</b>
Fitness Center	P a	Pa	Pa		P a	Pa	Pa	Pa	Pa	Pa	Р	Р	Р	Р	Р		P	<del>P</del>	Р	Р	Р	Р	

	I.	L :	L	le.	I_	<u> </u>		I	L	L	L	L · ·	I.	I	L.	-	-	I_				L	Д.	1		_
Use	R E	RL G	R- 10					MR -1		HR- 1,2,	MH P					Ι. Ι		O D		-2			۷ N €-			See Sectio
			o	5	5	0				3							2									n 4.2
Kennel,	S		T	t	l										Pa	Р	Р		Р	Р			Ť			<b>√</b>
breeding <del>or</del>	Р															a										
<del>boarding</del>																										
Mini-			T											SP		Р	Р	P	P	₽			Ť			<b>√</b>
<del>warehouse</del>																										
climate																										
control/storage																										
building																										
																	<del>1</del>		P	P	P	P	T			
Photoengraving Photoengraving Photoengraph Photoengraph Photoengraph Photoengraving Photoengraph																										
<del>, typesetting,</del>																										
<del>electrotyping</del>																										
- Photographic													₽	P	₽	₽	P		P		₽	P	₽		다	
<del>studios</del>																										
-Plumbing,																₽	₽		₽	P			Ť			
HV/AC																										
<del>equipment</del>																										
establishments																										
<del>with no</del>																										
<del>outdoor</del>																										
<del>storage</del>																										
Printing or													Р	Р			Р		₽	₽						
Publishing <del>or</del>																										
<del>printing</del>																										
establishments																										
Quick copy			T	t	l								P	P	₽	₽	<del>1</del>		₽	P	P	P	P		P	
<del>printing store</del>																										
	Se	rvic	es,	Me	edi	cal	and	Hea	alth		•				<u> </u>						•	•				
Clinic, Health	f			Τ									Р	Р	Р	Р	Р	Р	Р		Р	Р	Р		Р	
services <del>clinic</del>																										
Home	T			t									P	P		P	4		P		P	P	P		<del>P</del>	
<del>healthcare</del>																										
<del>service</del>																										

	S	erv	ice	es, I	Re	pa	ir																				
Furniture	T					Τ												₽	₽		₽	P					
<del>upholstery or</del>			-																								
repair; home			1																								
<del>appliance</del>			1																								
<del>repair or</del>			1																								
<del>service</del>																											
Personal			T						Pa	. <b>Р</b> ;	<del>3</del>	Ра			₽	₽	₽	₽	₽		S		₽	₽	₽	₽	
<del>service, repair</del>			1																		Д						
(watch, shoes,			1																								
<del>jewelry)</del>																											
<del>Service area,</del>						Γ																					
<del>outdoor</del>																											
	11	NDI	US <sup>-</sup>	TRI	ΑL	-																					
Alcohol or	Γ		T			Γ	Ī										Π				₽	P					
<del>alcoholic</del>			1																								
<del>beverage</del>			1																								
manufacturing																											
Automobile/tru ck manufacturing	•																					₽					
Prowery Large	+	╁	$\dashv$		┝	╁	+	╁	+	+			+	╁	+	╁	╁	╁	╁			D			+	<u> </u>	
Brewery, Large Scale																						P					
Brick, clay,	t	T	7			T				$\dagger$					$\dagger$	T	T	T	T			P					
tile, or concrete																											
products terra	1																										
<del>cotta</del>	l																										
manufacturing																											
								<u> </u>															<u> </u>				
Use R		RL	R-	R	- R	{- F	₹-	RS	MR	MF	≀ I⊢	IR-	MH	RN	О	OI	N	c-l	C-	0	М	мΙ	MU	MU	ΜU	MU	See
E	- 1			8		- 1						.,2,		С				1									Sectio
		-	0	5		- 1				-	3			=									_				n 4.2
-Cement,	1		Ħ	T	T	T	1				T							П			П	P					
<del>lime, gypsum,</del>																											
<del>or plaster of</del>																											

<del>Paris</del>																				
manufacturin																				
<del>g</del>																				
Compressed												<u>Ş</u>		Ρ	₽					
<del>gas fuel</del>												P								
<del>station</del>																				
-Chemical									SP							Р				
manufacture,																				
<del>organic or</del>																				
inorganic																				
Crematorium									<del>SP</del>			S	SP		Р	Р				
s												P								
Distillery,			П								H				Р					
Large-scale																				
Fuel dealers,														P	₽					
<del>or</del>																				
<del>wholesalers</del>																				
<del>lce</del>														₽	₽					
<del>manufacturin</del>																				
<del>g plant</del>																				
-Leather															₽					
<del>manufacturin</del>																				
<del>g or</del>																				
<del>processing</del>																				
Light malt										Pa	₽	P		₽	₽	Pa	Pa	<del>Pa</del>	<del>Pa</del>	
<del>beverage</del>											a	a								
manufacturer																				
<del>(See also</del>																				
<del>Brewpub)</del>														L						
Light														Р	Р					
<del>manufacturin</del>																				
<del>g</del>																				
Manufacturin																				
g, light																				
J	1	 1	1	_																

Use	R	RL	R-	R-	R-	R-	RS	MR	MR	HR-	МН	RN	റ	ΟI	N	C	C	O	М	М	МΠ	МΠ	МΠ	МΠ	See
										1,2,					ı			D							Sectio
		l				0				3							2								n 4.2
						Ĺ							Ц		L				L						
																			₽	₽					
Repair/manufact																									
<del>ure of clocks,</del>																									
<del>watches, toys,</del>																									
<del>electrical</del>																									
<del>appliances,</del>																									
<del>electronic</del>																									
Research,				H												H			P	P					
experimental or																									
testing																									
<del>laboratories</del> and																									
testing facilities																									
Salvage yard																				Р					$\checkmark$
(Junkyard)																									
Solid waste:													П						H	₽					<b>√</b>
general disposal,																									
private industry																									
disposal, handling																									
facility ,																									
Storage yard for													Н						$\vdash$	P					<b>√</b>
<del>damaged or</del>																									ľ
confiscated																									
vehicles																									
<b>Transportation</b>																				₽					
<del>equipment</del>																									
<del>manufacture</del>																									
Truck stop <del>or</del>																			P	Р					
<del>terminal</del>																									

	ı		10		7					HR- 1,2, 3	MH P	RN C						O D	ı				ı		See Sectio n 4.2
SOLAR ENERGY S	SYS	TEN	ЛS																						
Integrat ed SES	P a	Pa	Pa	ı		P a	Pa	Pa	Pa	Pa	Pa	Pa	P a	Pa			P a	l	P a	Pa	Pa	Pa	Pa	Pa	✓
Rooftop SES	P a	SA	SA	S A			SA	SA	SA	SA	SA	Pa	S A	SA	S A		ı	l	P a	Pa	SA	SA	SA	SA	<b>√</b>
Ground Mounted SES, Small Scale	P a	SP	SP	ı	S P	S P	SP	SP	SP	SP	SP	SP	P a				P a	Pa	P	Р	SP	SP	SP	SP	✓
Ground Mounted SES, Intermediate Scale	S P	SP	SP									SP							P	Р					<b>✓</b>
Ground Mounted SES, Large Scale	S P	SP										SP							S P	SP					✓
COMMUNICATIO	N	—u	TILI	ΤY																					
Electric transformer station, gas regulator station or telephone exchange Essential Services	P	P	P	P	P	P	P	Р	Р	P	Р	Р	P	P	P	P	P	P	P	P	Р	Р	P	Р	
WIRELESS TELEC	O۱	ИM	UNI	CA	TIC	NC	(cel	l tov	ver)																
	S P	SP	SP			S P	SP							<del>SP</del>	SP										√

residential districts														
New support structure from 50 51 feet up to 199 feet in non-residential districts							S A	SP	S A	SA	S A			<b>√</b>

(Ord. of 8-2-2017, § 1(4.1.3); Ord. No. 2018-09-01, § 00, 9-17-2018; Ord. No. 2019-06-01, § (Exh. A), 6-10-2019) [TMOD-19-004, TMOD-19-005, TMOD-19-006, TMOD-21-001, TMDO-21-002, TMOD-21-003, TMOD-21-010, TMOD-21-011,

**CHAPTER 27: ZONING ORDINANCE** 

ARTICLE 4 – USE REGULATIONS

DIVISION 2. SUPPLEMENTAL USE REGULATIONS

#### Sec. 4.2.29. Heavy industrial uses.

In addition to the submission requirements of article 7 of this chapter, any application for a special land use permit (SLUP) or a rezoning related to a heavy industrial use shall provide the following information as applicable:

- A. Submit within the letter of application the following details:
  - 1. Specific operations to be performed.
  - 2. Hours of operation.
  - 3. Whether operations will be indoors or outdoors.
  - 4. How long materials will be stored on the property.
  - 5. Whether any hazardous wastes will be involved in the operation, including an explanation of how safety measures will ensure that there is no air or water contamination and how the operators will safely dispose of such hazardous materials.
  - 6. A description of any solid wastes handled, produced, or disposed of, including whether the operations will require a solid waste handling permit.
  - 7. How many employees there will be.
  - 8. Whether the operation will be open to the public.
  - 9. What types of vehicles will be delivering materials to the property; and how many and how often, what thoroughfares or major route plan the trucks will take to get to and from the site to minimize any impact on residential area, and whether trucks will be covered to minimize dust/odor impacts on adjacent roadways used to get to the site.
  - 10. Whether the proposed use requires the submittal of a development of regional impact (DRI).

- B. Copies of any required state and/or federal agency applications, requirements, environmental assessment reports, or related data; or, if none have been submitted, an indication as to whether such documentation is required.
- C. Data from reputable industry sources on current industry standards regarding the proposed land use and how the proposed operation will comply with industry standards to ensure that surrounding properties are not adversely impacted.
- D. For any of the following uses, certification by an environmental professional that the proposed operation will not have any adverse air or water quality impacts on surrounding properties:
  - 1. Any use requiring a solid waste handling permit.
  - 2. Any use which utilizes burning, melting, or degasification.
  - 3. Any use which involves the emissions of particulate matter.
  - 4. Any use which processes or stores hazardous materials.
  - 5. Any landfill.
- E. Detailed information on proposed methods to minimize any adverse air/water quality impacts based on current industry standards.
- F. Detailed information on proposed methods to minimize any noise, odor, dust, and vibration on surrounding properties in light of current industry standards.
- G. Detailed information regarding how traffic impacts will be accommodated on the surrounding road network.
- H. Any data regarding any monthly, quarterly, or yearly required inspections by any state or federal agency to ensure compliance with any state or federal permits once use has been approved by City of Stonecrest.

(Ord. of 8-2-2017, § 1(4.2.29))

#### Sec. 4.2.49. Solid waste facility regulations.

- A. The city council shall not approve any amendment to the zoning maps, the comprehensive land use map or any application for a special land use permit, or any development or building permit related to a landfill if such landfill is not in compliance with the applicable requirements of Georgia's Comprehensive Solid Waste Management Act, O.C.G.A. § 12-8-20 et seq., and as may hereafter be amended.
- B. The city council shall not approve any amendment to the zoning maps, the comprehensive land use map or any application for a special land use permit related to a landfill unless the applicant obtains written verification from the Georgia Environmental Protection division of the Georgia Department of Natural Resources that the landfill complies with or is not yet required to comply with all the applicable requirements set forth in the Comprehensive Solid Waste Management Act.
- C. As used in this section, the term "landfill" means a disposal facility, a materials recovery facility, a solid waste handling facility, a solid waste landfill, a private industry solid waste disposal facility, a solid waste handling facility, a solid waste thermal treatment technology facility, and a disposal facility for biomedical waste, hazardous and/or toxic materials including radioactive materials as all such terms are defined in O.C.G.A. § 12-8-22 and as may hereafter be amended.

(Ord. of 8-2-2017, § 1(4.2.49))

**CHAPTER 27: ZONING ORDINANCE** 

ARTICLE 4 – USE REGULATIONS

#### DIVISION 3. TEMPORARY USE REGULATIONS

#### Sec. 4.3.5. Temporary outdoor sales or events.

Temporary outdoor sales or events may include temporary art shows, carnival rides, special outdoor social or religious event, entertainment, athletic events, rodeos, horseshows, and other events of community interest.

- A. Use regulations. Temporary outdoor sales or events shall be governed by the following regulations:
  - 1. Site conditions.
    - a. Employees shall be uniformed and identified.
    - b. Security or off-duty police officers shall be on-site during operating hours.
    - c. Portable toilets or access to bathrooms shall be provided.
    - d. Approval from the property owner.
    - e. Traffic Control Plan must be approved by the fire marshal's office.
  - 2. If the temporary outdoor event involves structures that require issuance of a building permit, a site plan of the event shall be included with the building permit application. The site plan submittal required by article 7 of this chapter shall indicate compliance with all zoning ordinance requirements.
- B. Lot and parcel restrictions. Temporary outdoor event activities shall be set back at least 100 feet from any residential district or use.
- C. *Temporary sites for worship*. The establishment of sites and tents for temporary worship conducted on a site not designated as a place of worship requires the grant of a special administrative permit by the director of planning.

(Ord. of 8-2-2017, § 1(4.3.5))

#### **CHAPTER 27: ZONING ORDINANCE**

ARTICLE 6 - PARKING

#### **DIVISION 3. TEMPORARY USE REGULATIONS**

**Table 6.2. Off-street Parking Ratios** 

Minimum and Maximum Parking Spa	ices	
Use	Minimum Parking Spaces	Maximum Parking Spaces Allowed
	Required	
	Residential	
Child caring care institution, group	Two spaces.	Four spaces.
Child caring care institution,	One-half space for each employee	Three-quarters space for each
community	and resident.	employee and resident.
	Institutional	
	Recreational	
	Commercial	
Bed and breakfast <del>inn</del>	One space for the owner-operator	Two spaces for the owner-operator
establishment	plus one per guest bedroom.	plus one per guest bedroom.
	Industrial	

147

242

Item VIII. e.

# The Code of the City of Stonecrest, Georgia, Chapter 27 ZONING ORDINANCE ARTICLE 6. PARKING

(Ord. of 8-2-2017, § 1(6.1.4)) [TMOD-22-001]

- 1 CHAPTER 27: ZONING ORDINANCE
- 2 ARTICLE 7 ADMINISTRATION
- 3 DIVISION 3. ZONING AND COMPREHENSIVE PLAN AMENDMENTS AND
- 4 PROCEDURES

6

7

8

9

10

11

12

13

14

15

16

17

18

19

20

21

23

28

29

30

31

32

33

34

35

36

37

#### 5 Sec. 7.3.7. Action by the planning commission.

The secretary of the planning commission shall provide the members of the planning commission complete information on each proposed application requiring a public hearing by the planning commission, including a copy of the application and all supporting materials. The planning commission, after conducting a public hearing with prior public notice as required by this article, shall consider the proposal and vote on its recommendation to the city council. Any recommendation Deferral of an application by the planning commission shall not be binding on the city council. The planning commission may recommend approval of the application, recommend approval to a less intense zoning district or land use category than that requested by the applicant, recommend approval of the application with conditions, recommend denial of the application, recommend deferral of the application, or, upon request of the applicant, recommend withdrawal of the application without prejudice. In its recommendation of any application, the planning commission may recommend the imposition of conditions in accordance with section 7.3.9. All findings and recommendations of the planning commission relating to amendments to the official zoning map shall be made based on each of the standards and factors contained in section 7.3.5. All recommendations of the planning commission relating to amendments to the comprehensive plan maps shall be made based on each of the standards and factors contained in section 7.3.4. The secretary of the planning commission shall make and maintain a written record of the planning commission's consideration and recommendations, which shall be public record.

- 22 (Ord. of 8-2-2017, § 1(7.3.7)) [
- 24 CHAPTER 27: ZONING ORDINANCE
- 25 ARTICLE 7 ADMINISTRATION
- 26 DIVISION 4. SPECIAL LAND USE PERMITS
- 27 Sec. 7.4.7. Additional criteria for specified uses.

In addition to the criteria contained in section 7.4.6 above for which each applicant for a special land use permit is required to provide information, the following additional criteria shall apply to specific uses as specified below. No application for a special land use permit for the uses specified below shall be granted by the city council unless it is determined that, in addition to meeting the requirements contained within the zoning district in which such property is located and the criteria contained in section 7.4.6 above, and complying with applicable regulations in article 4 of this chapter, satisfactory provisions and arrangements have been made concerning each of the following criteria:

- A. *Telecommunications towers and antennas.* In determining whether to authorize a special land use permit for a telecommunication tower or antenna, the city council shall comply with and apply the requirements of section 4.2.57.
- 38 B. Reserved.

Child daycare facility. In determining whether to authorize a special land use permit for a child daycare

39

C.

40	facility, the city council shall also consider each of the following criteria:
41	1. Whether there is adequate off-street parking for all staff members and for visitors to the
42	child daycare facility.
43	2. Whether the proposed off-street parking areas and the proposed outdoor play areas can be
44	adequately screened from adjoining properties so as not to adversely impact any adjoining
45	land use.
46	3. Whether there is an adequate and safe location for the dropping off and picking up of
47	children at the child daycare facility.
48	4. Whether the character of the exterior of the proposed structure will be compatible with the
49	residential character of the buildings in the zoning district in which the child daycare facility
50	is proposed to be located, if proposed for a residential zoned district.
<b>-</b> 1	D. Biomedical waste disposal facilities, disposal facilities, landfills, county or city solid waste disposal
51 52	facilities, county or city solid waste landfills, private industry solid waste disposal facilities, solid waste
53	handling facilities, solid waste thermal treatment technology facilities, and disposal facilities for
54	hazardous and/or toxic materials including radioactive materials.
55	1. In determining whether to authorize a special land use permit for a biomedical waste
56	disposal facility, disposal facility, landfill, county or city solid waste disposal facility, county
57	or city solid waste landfill, private industry solid waste disposal facility, solid waste handling
58	facility, solid waste thermal treatment technology facility, or disposal facility for hazardous
59	and/or toxic materials including radioactive materials, the city council shall also consider
60	each of the following criteria:
61	a. Whether the proposed use does not pose any potential negative impact resulting from air
62	pollution, degradation of soil and/or water quality, noise, odor, or other negative
63	environmental effects.
64	b. Whether the proposed use will not have a significant deleterious effect on use of land and
65	value of existing housing in adjacent and nearby neighborhoods.
66	c. Whether the proposed use will not create a negative traffic impact on any adjacent or
67	nearby residential streets resulting from truck and other vehicular traffic associated with
68	the facility.
69	d. Whether the proposed use does not represent an over-concentration of such uses in the
70	area.
71	(Ord. of 8-2-2017, § 1(7.4.7))
	CVIA PETER AS GOVERNO OR PRIVATOR
72	CHAPTER 27: ZONING ORDINANCE
73	ARTICLE 9 – DEFINITIONS
74	Sec. 9.1.3. Defined terms.
75	The following words, terms and phrases, when used in this article, shall have the meanings ascribed to
75 76	them in this section, except where the context clearly indicates a different meaning:

77 Automobile repair and maintenance, major, means a business that services passenger vehicles, including 78 the dismantling and repair of engines, transmissions, carburetors, drive shafts, and similar major vehicle 79 parts, the provision of collision repair services including body frame straightening and body part 80 replacement, or the painting or repainting of passenger vehicles and motorcycles. Major automobile 81 repair establishments may also perform minor automobile repairs. 82 Automobile repair and maintenance, minor, means a business that repairs, replaces, or services tires, 83 ignitions, hoses, spark plugs, and other minor vehicle parts as part of the regular upkeep of passenger 84 vehicles and motorcycles, and may perform regular maintenance such as brake repair and replacement, 85 lubrication, or replacement of small or incidental automobile parts. Minor automobile repair and 86 maintenance may also, as an accessory function, include automobile detailing, including the application 87 of paint protectors, the cleaning or polishing of a vehicles interior, exteriors, or engine, and the 88 installation of aftermarket parts and accessories such as tinting, alarms, sound systems, spoilers, 89 sunroofs or headlight covers. Minor automobile repair and maintenance does not include the 90 dismantling and repair of engines, transmissions, or drive shafts, the provision of collision repair services 91 including body frame straightening and body part replacement, or the painting or repainting of 92 passenger vehicles. Minor automobile repair does not include automobile car washes where vehicles are 93 washed and/or waxed either by hand or by mechanical equipment. 94 Bank, credit unions or other similar financial institutions means any building, property or activity of 95 which the principal use or purpose is for federally insured depository purposes and including the 96 provision of financial services such as loans and automated teller machines, but does not include cash 97 advance, check cashing establishments, short-term loan, and pay day lending Bank means a facility for 98 the custody, loan, or exchange of money; for the extension of credit; and for facilitating the transmission 99 of funds. 100 Bed and breakfast establishment means accessory use of a single-family detached dwelling by the 101 homeowner who resides in the dwelling, to provide sleeping accommodations to customers. Breakfast 102 may also be provided to the customers at no extra cost. For the purpose of this definition, the term "customer" means a person who pays for the sleeping accommodations for fewer than 30 consecutive 103 104 days. 105 Brewpub means any eating establishment which derives at least 50 percent of its total annual gross food 106 and beverage revenue from the sale of prepared meals and food and in which beer or malt beverages 107 are manufactured or brewed subject to the barrel production limits and regulations under state law. a 108 commercial business which conducts the retail sale of beer (malt beverages with alcohol content, as defined by federal law) which is brewed on the premises in compliance with applicable state and federal 109 laws. Such establishments may also include restaurants as an accessory use. See also Light malt 110 111 beverage manufacturing. 112 Bus or rail station or terminal means a designated place where a bus or train temporarily stops to 113 embark or disembark passengers. A terminal is the location where the bus or train starts or ends its 114 scheduled route.

115 116	Coin Laundry means an establishment with coin-operated clothing washing machines and dryers for public use.
117	
118 119 120	Commercial entertainment means places of amusement or assembly including but not limited to motion picture theaters or cinemas, live theater, comedy clubs, bowling alleys, dance halls, skating rinks, etc. This definition does not include night clubs, party houses or brewpubs.
121 122	Cottage development means Small detached dwelling units arranged on a single site whereby the dwelling units are arranged so that each unit faces a common open space.
123 124 125 126 127	Craft brewery (also known as micro-brewery) means a building or group of buildings where beer is brewed, bottled, packaged, and distributed for wholesale and/or retail distribution, and that produces small amounts of beer or malt beverage, less than 12,000 gallons in a calendar year. Much smaller than large-scale corporate breweries, these businesses are typically independently owned. Such breweries are generally characterized by their emphasis on quality, flavor and brewing technique. [TMOD-21-016]
128 129 130 131 132	Craft distillery (also known as micro-distillery) means a building or group of buildings where distilled spirits are manufactured (distilled, rectified or blended), bottled, packaged, and distributed for wholesale and/or retail distribution in small quantity, less than 12,000 gallons per calendar year and in which such manufactured distilled spirits may be sold for consumption on the premises and consumption off premises, subject to the limitations prescribed in O.C.G.A. § 3-5-24.2.
133 134 135	District, authorized zoning – a zoning district other than the base or underlying zoning district that is called out in the provisions of an overlay zoning district to described what uses are permitted or authorized to be developed within that overlay zoning district.
136	District, base zoning—see Underlying District
137 138 139	District, governing zoning – an underlying or authorized zoning district within an overlay zoning district by which the design and dimensional standards of any existing or proposed development must adhere to. Also used to determine site requirements on adjacent properties, such as buffers.
140 141 142	District, overlay zoning – a zoning district where certain additional requirements are superimposed upon an underlying or base zoning district and where the requirements of the underlying or base district may or may not be altered.
143 144	District, underlying zoning – Any zoning district that lies within or under the boundaries of an overlay zoning district, also known as base zoning district.
145 146 147 148	District, Zoning – Any district delineated on the official zoning map under the terms and provisions of this ordinance, or which may be created after the enactment of this ordinance for which regulations governing the area, height, use of buildings, or use of land, and other regulations related to development or maintenance of uses or structures are uniform.

149 Dry cleaning plant means an establishment for dry cleaning or laundry where the operation, equipment 150 and machinery is on-site. 151 Dwelling, cottage home means small detached dwelling units arranged on a single site whereby the 152 dwelling units are arranged so that each unit faces a common open space. 153 Essential services means the erection, construction, alteration, or maintenance by public utilities or City 154 departments of overhead, surface or underground gas, electrical steam, or water, distribution or 155 transmission systems, collection, communication, supply or disposal systems, including mains, drains, 156 sewers, pipes, conduits, tunnels, wires, cables, fire alarm boxes, police call boxes, traffic signals, 157 hydrants, poles, electrical substation, gas regulator stations and other similar equipment and accessories 158 in connection therewith, reasonably necessary for the furnishing of adequate service by such utility or 159 City department or for the public health, safety, or general welfare, shall be exempt from the 160 regulations of this code. The installation shall conform to Federal Communications Commission and 161 Federal Aviation Agency rules and regulations, and those of other authorities having jurisdiction. 162 Electric Vehicle (EV): An automotive-type vehicle for on-road use, such as passenger automobiles, buses, 163 trucks, vans, neighborhood electric vehicles, electric motorcycles, and the like, powered by an electric 164 motor that draws current from a rechargeable storage battery, fuel cell, photovoltaic array, or other 165 source of electric current which is charged by being plugged into an electrical source. For the purpose of 166 this ordinance, off-road, self-propelled electric vehicles, such as industrial trucks, hoists, lifts, transports, 167 golf carts, airline ground support equipment, tractors, boats, and the like, are not included, an 168 automotive-type vehicle for on-road use, such as passenger automobiles, buses, trucks, vans, 169 neighborhood electric vehicles, electric motorcycles, and the like, powered by an electric motor that 170 draws current from a rechargeable storage battery, fuel cell, photovoltaic array, or other source of 171 electric current which is charged by being plugged into an electrical source. 172 Electric Vehicle Supply Equipment (EVSE): The conductors, including the ungrounded, grounded, and 173 equipment grounding conductors, and the electric vehicle connectors, attachment plugs, and all other 174 fittings, devices, power outlets, or apparatus installed specifically for the purpose of transferring energy 175 between the premises wiring and the electric vehicle. 176 Electric Vehicle Supply Equipment (EVSE) infrastructure: The equipment, as defined by the National 177 Electrical Code, which is provided to support future electric vehicle charging. This shall include, but not 178 be limited to: the design load placed on electrical panels and service equipment to support the 179 additional electrical demand, the panel capacity to support additional feeder / branch circuits, the 180 installation of raceways, both underground and surface mounted, to support the electrical vehicle 181 supply equipment. 182 183 Plug-In Hybrid Electric Vehicle (PHEV): An automotive-type vehicle for on-road use, such as passenger 184 automobiles, buses, trucks, vans, neighborhood electric vehicles, electric motorcycles, and the like, 185 powered by an electric motor that draws current from a rechargeable storage battery, fuel cell,

186 187	photovoltaic array, or other source of electric current which is charged by being plugged into an electrical source, and having a second source of motive power such as gasoline or diesel.
188	
189 190 191 192	General business office means any building or part of a building in which one or more persons are employed in the management or direction of an agency, business or organization, but excludes such uses as retail sales, manufacturing, assembly or storage of goods, or assembly and amusement, see Office, professional.
193 194 195 196	Government facilities means buildings or office space utilized for the provision of services by the City of Stonecrest, DeKalb County, the State of Georgia, or the Federal Government including outdoor activities and parking. Such uses include, but are not limited to, the municipal building, fire stations, police stations, government offices, public parks and recreation related facilities and other similar uses
197	Group homes. See Child-caring care institution, Personal care homes, Transitional housing facility.
198 199	Growler means a professionally sanitized reusable container not exceeding 64 ounces in volume used to transport draft beer for off-premises consumption.
200	Growler Store means a retail store that sales growlers.
201 202	Heavy equipment repair, service or trade means a building or lot used for the repair, servicing, lease or sale of heavy equipment.
203 204 205	Home stay bed and breakfast residence means a single-family dwelling in which is provided not more than two rooms for not more than four people for overnight rental and a morning meal to transient persons for compensation on a nightly basis by the occupant of said dwelling.
206 207 208	Industrial district means any parcel of land which is zoned for industrial use including property used for light and heavy distribution, warehouses, assembly, manufacturing, quarrying, and truck terminals and landfills. Such districts include M and M-2 districts.
209 210 211	Large-scale brewery means a building or group of buildings where beer is brewed, bottled, packaged, and distributed for wholesale and/or retail distribution, and that produces more than 12,000 gallons in a calendar year.
212 213 214	Large-scale distillery means a building or group of buildings where distilled spirits are manufactured (distilled, rectified or blended), bottled, packaged, and distributed for wholesale and/or retail distribution in large quantity, more than 12,000 gallons per calendar year.
215 216 217 218	Livestock sales pavilion means any place or establishment conducted or operated for compensation or profit consisting of pens, or other enclosures, in which house horses, cattle, mules, burros, swine, sheep goats and poultry are temporarily received, held, assembled and/or slaughtered for either public or private sale.

219 220 221	Lot area, net means the total area of a proposed subdivision on an approved subdivision plat dedicated to individual lots, excluding any area dedicated to public or private street rights-of-way or utility easements.
222	Microbrewery, see Craft Brewery.
223	Net lot area, see Lot area, net.
224 225	Office, building or construction means a temporary structure used as an office or storage for construction operations and is located at the construction site.
226 227 228	Outdoor storage, commercial means the keeping, in an unenclosed area, of any goods, materials, or merchandise associated for a daily, monthly or annual fee. This term does not include the parking of any vehicles or outdoor display of merchandise.
229 230	Parking garage/structure, commercial means a covered or sheltered structure of one or more stories designed, constructed and used for the parking of motor vehicles for profit.
231 232	Parking lot, commercial means any area designed for temporary storage of motor vehicles by the motoring public in normal operating condition, for profit.
233 234	Parking lot means any area designed for temporary storage of motor vehicles by the motoring public in normal operating condition, whether for a fee or as a free service.
235 236 237 238	Radio or television broadcasting studio means an establishment primarily engaged in the provision of broadcasting and other information relay services accomplished through the use of electronic, fiber optic, satellite, and telephonic mechanisms, including film and sound recording, a radio station, television studio or a telegraphic service office.
239 240 241	Radio or television broadcasting transmission facility means an installation or facility used for transmitting terrestrial radio frequency and video signals for radio, television, wireless communication, broadcasting, microwave link, mobile telephone or other similar purposes.
242 243	Railroad car classification yard or team truck yard means an area used to separate rail cars onto one of several tracks or reconfigure team trucks into different configurations.
244 245	Recreational vehicle/boat and trailer sales and service means a facility established for the exhibition, sale, and repair of recreational vehicles/boats and personal use trailers.
246 247	Riding academies or stable means a building where horses and ponies are sheltered, fed, or kept and where riding lessons may be provided.
248 249 250	Swimming pools, commercial means any indoor or outdoor structure, chamber, or tank containing a body of water for swimming, diving, or bathing that is intended to be used for such purposes and is operated for profit through a membership or daily fee.
251 252	Temporary trailer means an enclosed or unenclosed structure, on wheels, that is used for temporary storage purposes.

253 254 255 256 257 258	Towing or wreckage service means a business engaged in the transport or conveyance of vehicles from one point to another, for a fee, by use of a flatbed truck, tow truck or wrecker truck but does not include disposal, permanent disassembly, salvage, or accessory storage of inoperable vehicles. Tow service means establishment that provides for the removal and temporary storage of vehicles, but does not include disposal, permanent disassembly, salvage, or accessory storage of inoperable vehicles. See also Automobile recovery and storage.			
259 260 261 262 263 264 265 266 267	Truck terminal means a building, structure or place at an industrial facility where trucks load and unload cargo and freight and where the cargo and freight may be broken down or aggregated into smaller or larger loads for transfer to other trucks or modes of transportation. This is not intended for long term warehousing or storage of inventory or for retail sales, but to serve solely as a transfer facility. an area and building where vehicles load and unload cargo and freight and where the cargo and freight may be broken down or aggregated into smaller or larger loads for transfer to other vehicles or modes of transportation. [TMOD-21-001]Warehousing or storage means a business establishment primarily engaged in the indoor or enclosed storage of merchandise, goods, and materials, not including "miniwarehouses", "self-storage facilities", and "truck terminals."			
268 269		Wireless Telecommunication Facilities – See Sub-section 4.2.57.B. – Supplemental Uses, Wireless telecommunications for the meaning of terms used in that section, including the following:		
270	1.	Accessory-equipment (or Equipment)		
271	2.	Administrative approval		
272	3.	Administrative review		
273	4.	Alternative Telecommunication Support Structure		
274	5.	Antenna		
275	6.	Applicant		
276	7.	Application		
277	8.	Attached wireless telecommunications facility		
278	9.	Carrier on wheels or cell on wheels (COW)		
279	10.	Collocate or collocation		
280	11.	Commission		
281	12.	Distributed antenna systems (DAS)		
282	13.	Equipment compound		
283	14.	FAA		
284	15.	FCC		

285	16.	Geographic search area (GSA)
286	17.	Grantee
287	18.	Guyed Structure
288	19.	Height
289	20.	Modification
290	21.	Ordinary maintenance
291	22.	Provider
292	23.	Public Right(s)-of-Way
293	24.	Public Street
294	25.	Small Cell or Small-Cell Installation
295	26.	Substantial increase in size
296	27.	Telecommunications Facility
297	28.	Telecommunications Service(s)
298	29.	Telecommunications Support Structure
299	30.	Utility
300	31.	Visual Quality

# Track Changes Summary of Proposed Amendments to the Zoning Ordinance related to TMOD-21-017 - Standardization of Definitions

Article	Section	Change
2	2.3.2- RE District	Inserted lists of permitted and special uses
2	2.4.2 – RLG District	Inserted lists of permitted and special uses
2	2.5.2 – R-100 District	Inserted lists of permitted and special uses
2	2.6.2 – R-85 District	Inserted lists of permitted and special uses
2	2.7.2 – R-75 District	Inserted lists of permitted and special uses
2	2.8.2 – R-60 District	Inserted lists of permitted and special uses
2	2.9.2 – MHP District	Inserted lists of permitted and special uses
2	2.10.2 – RNC District	Inserted lists of permitted and special uses
2	2.10.7 – RNC Minimum lot width; minimum lot size; building setback; street width; and private drive width requirements	Removed redundancy between subsections — deleted subsections C and D.
2	2.10.11 RND Off Street Parking Requirements	Updated land use terms for Child care institution, group
2	2.12.2 – RSM District	Inserted lists of permitted and special uses
2	2.12.5 – RSM, density bonus example	Deleted outdated graphic of density bonus example
2	2.13.2 – MR-1 District	Inserted lists of permitted and special uses
2	2.14.2 – MR-2 District	Inserted lists of permitted and special uses
2	2.15.2 – HR-1 District	Inserted lists of permitted and special uses
2	2.16.2 – HR-2 District	Inserted lists of permitted and special uses
2	2.17.2 – HR-3 District	Inserted lists of permitted and special uses
2	2.19.3 – MU-1 District	Inserted lists of permitted and special uses
2	2.19.6 – MU-1, density bonus example	Deleted outdated graphic of density bonus example
2	2.20.2 – MU-2 District	Inserted new section that lists permitted and special uses
2	2.21.2 – MU-3 District	Inserted new section that lists permitted and special uses

Article	Section	Change
2	2.22.2 – MU-4 District	Inserted lists of permitted and special uses
2	2.23.2 – MU-5 District	Inserted lists of permitted and special uses
2	2.25.3 – NS District	Inserted lists of permitted and special uses
2	2.26.2 – C-1 District	Inserted lists of permitted and special uses
2	2.27.2 – C-2 District	Inserted lists of permitted and special uses
2	2.28.2 – OD District	Inserted lists of permitted and special uses
2	2.29.2 – OI District	Inserted lists of permitted and special uses
2	2.30.2 – OIT District	Inserted lists of permitted and special uses
2	2.31.2 – M District	Inserted lists of permitted and special uses
2	2.32.2 – M-2 District	Inserted lists of permitted and special uses
2	2.32.5 – M-2 Solid waste facility/landfill provisions	Deleted outdated section. Landfills are a prohibited use, per TMOD-21-010.
3	3.1.6 – Overlay Use Table	Updated table with new land use terms
3	3.33.5 — Principal uses and structures	Removed Utility structure necessary for the transmission or distribution of services. This was replaced Telecommunications text amendment in 2019, TMOD-19-004.
3	3.4.5 – Arabia Mtn Conservation Overlay	Updated land use terms in the list of prohibited uses, and added clarification of the term net lot area and lot coverage (Sections 3.4.7, 3.4.8, and 3.4.9).
3	3.5.15.2 Stonecrest Area Overlay	Updated land use terms.
3	3.33.5 and 3.33.6 - I-20 Overlay	Updated land use terms.
4	4.1.3.D. Prohibited Uses	Clarified language regarding the disposal or storage of hazardous/toxic solid waste approved as part of TMOD-21-010.
Agricultural		
Agriculture and Forestry		
4	Table 4.1 Use Table	Change "Agricultural" to "Agricultural activities".
4	Table 4.1 Use Table	Remove "Commercial greenhouse or plant nursery" as it is identified in the Commercial Use list.

Article	Section	Change	
4	Table 4.1 Use Table	Change "Temporary or Portable Sawmill" to "Sawmill, Temporary or Portable".	
Resident	ial		
Dwelling	s		
4	Table 4.1 Use Table	Change "Dwelling, multi-family" to "Dwelling, multifamily".	
4	Table 4.1 Use Table	Change "High Rise Apartment" to "Dwelling, Apartment".	
4	Table 4.1 Use Table	Remove "live/work unit" from light industrial and heavy industrial	
Housing	and Lodging		
4	Table 4.1 Use Table	Change "Bed and Breakfast, home stay" to "Bed and Breakfast Establishment".	
4	Table 4.1 Use Table	Change "Child caring home" to "Child care home".	
4	Table 4.1 Use Table	Change "Child caring facility" to "Child care facility".	
4	Table 4.1 Use Table	Change "Extended stay hotel/motel" to "Hotel/motel, extended stay".	
4	Table 4.1 Use Table	Change "Short term vacation rental" to "Short-term vacation rental".	
Institutional/Public			
Educatio	n		
4	Table 4.1 Use Table	Remove "club, order or lodge, fraternal, non- commercial" from light industrial	
4	Table 4.1 Use Table	Remove "colleges, universities, research and training facilities" from light industrial	
4	Table 4.1 Use Table	Remove "places of worship" from light industrial and heavy industrial	
4	Table 4.1 Use Table	Change "Private educational services, home occupation" to "Educational use, private"	
4	Table 4.1 Use Table	Add "School, public kindergarten, elementary, middle or high schools" under Office Institutional and OIT	

Article	Section	Change
4	Table 4.1 Use Table	Change "Specialized School" to "School, Specialty" to match the definition.
4	Table 4.1 Use Table	Change "Vocational School" to "School, Vocational".
Commer	cial	
Automol	oile, boat and trailer sales	and service
4	Table 4.1 Use Table	Change "Auto recovery, storage" to "Automobile recovery and storage".
4	Table 4.1 Use Table	Remove "Automobile recovery and storage" from heavy industrial
4	Table 4.1 Use Table	Change "Boat sales" to "Recreational vehicle, boat and trailer sales and service".
4	Table 4.1 Use Table	Change "Automobile repair or maintenance, minor" to "Automobile repair, minor"
4	Table 4.1 Use Table	Remove "Automobile repair, minor" from heavy industrial
4	Table 4.1 Use Table	Remove "Automobile sales or trucks sales" from heavy industrial
4	Table 4.1 Use Table	Remove "Automobile service stations" from heavy industrial
4	Table 4.1 Use Table	Remove "Retail automobile parts or tire store" as it will be included under "Retail, 5,000 sf or less" or "Retail, over 5,000 sf."
4	Table 4.1 Use Table	Remove "Trailer or RV salesroom and lots".
Office		
4	Table 4.1 Use Table	Remove "Accounting office" from list as it will be included under "Office, professional"
4	Table 4.1 Use Table	Add "Automobile Brokerage" to Office Institutional" and "Office Institutional Transitional"
4	Table 4.1 Use Table	Separate "Building, landscape, heavy construction contractor office" into "Contractor, Landscape business" and "Contractor office, heavy construction". Remove from light and

Article	Section	Change
		heavy industrial as office only. It will be included as "office, professional". May be a permitted use if incidental business/building
4	Table 4.1 Use Table	Remove "Engineering or architecture office" as it will be included under "Office, professional".
4	Table 4.1 Use Table	Remove "Finance office or banking" as it will be included under "Office, professional".
4	Table 4.1 Use Table	Change "General business office" to "Office, professional".
4	Table 4.1 Use Table	Remove "Insurance office" as it will be included under "Office, professional".
4	Table 4.1 Use Table	Remove "Legal office" as it will be included under "Office, professional".
4	Table 4.1 Use Table Change "Medical office" to "Office, r	
4	Table 4.1 Use Table	Remove "Real estate office" as it will be included under "Office, professional".
Recreation	on and Entertainment	
4	Table 4.1 Use Table	Change "Indoor recreation" to "Recreation, indoor". Remove from Light and Heavy Industrial
4	Table 4.1 Use Table	Change "Outdoor recreation" to "Recreation, outdoor". Remove from Light and Heavy Industrial
4	Table 4.1 Use Table	Remove "Fairground Amusement Park" from Heavy Industrial
4	Table 4.1 Use Table	Remove "Night Club" or "Late Night Establishments" from Light and Heavy Industrial
Retail		
4	Table 4.1 Use Table	Remove "Apparel or accessories store" as it will be included under "Retail, 5,000 sf or less" or "Retail, over 5,000 sf."
4	Table 4.1 Use Table	Remove "Book, greeting card or stationary story" as it will be included under "Retail, 5,000 sf or less" or "Retail, over 5,000 sf."
4	Table 4.1 Use Table	Remove "Camera or photography" as it will be
	-	

Article	Section	Change
		included under "Retail, 5,000 sf or less" or "Retail, over 5,000 sf."
4	Table 4.1 Use Table	Remove "Computer or computer software store" as it will be included under "Retail, 5,000 sf or less" or "Retail, over 5,000 sf."
4	Table 4.1 Use Table	Remove "Convenience store (see alcohol outlet or fuel pumps accessory) as it will be included under "Retail, 5,000 sf or less".
4	Table 4.1 Use Table	Remove "Drive-thru facilities" and "Farmer's Market" Permanent from Light and Heavy Industrial.
4	Table 4.1 Use Table	Remove "Farm or garden supply store" as it will be included under "Retail, 5,000 sf or less" or "Retail, over 5,000 sf."
4	Table 4.1 Use Table	Remove "Florist" as it will be included under "Retail, 5,000 sf or less" or "Retail, over 5,000 sf."
4	Table 4.1 Use Table	Remove "Specialty food stores" as it will be included under "Retail, 5,000 sf or less" or "Retail, over 5,000 sf."
4	Table 4.1 Use Table	Remove "Gift, novelty or souvenir store" as it will be included under "Retail, 5,000 sf or less" or "Retail, over 5,000 sf."
4	Table 4.1 Use Table	Remove "Gold buying" as it will be included under "Retail, 5,000 sf or less" or "Retail, over 5,000 sf."
4	Table 4.1 Use Table	Remove "Grocery store" as it will be included under "Retail, 5,000 sf or less" or "Retail, over 5,000 sf."
4	Table 4.1 Use Table	Remove "Hardware store or other building materials store" as it will be included under "Retail, 5,000 sf or less" or "Retail, over 5,000 sf."
4	Table 4.1 Use Table	Remove "Hobby, toy or game store" as it will be included under "Retail, 5,000 sf or less" or "Retail, over 5,000 sf."
4	Table 4.1 Use Table	Remove "Jewelry store" as it will be included

Article	Section	Change
		under "Retail, 5,000 sf or less" or "Retail, over 5,000 sf."
4	Table 4.1 Use Table	Remove "Music or music equipment store" as it will be included under "Retail, 5,000 sf or less" or "Retail, over 5,000 sf."
4	Table 4.1 Use Table	Remove "News dealer or news store" as it will be included under "Retail, 5,000 sf or less" or "Retail, over 5,000 sf."
4	Table 4.1 Use Table	Remove "Office supplies and equipment store" as it will be included under "Retail, 5,000 sf or less" or "Retail, over 5,000 sf."
4	Table 4.1 Use Table	Remove "Pet supply store" as it will be included under "Retail, 5,000 sf or less" or "Retail, over 5,000 sf."
4	Table 4.1 Use Table	Remove "Pharmacy or drug store (see alcohol outlet)" as it will be included under "Retail, 5,000 sf or less" or "Retail, over 5,000 sf."
4	Table 4.1 Use Table	Remove "Radio, television or computer electronics store" as it will be included under "Retail, 5,000 sf or less" or "Retail, over 5,000 sf."
4	Table 4.1 Use Table	Remove "Specialty store" as it will be included under "Retail, 5,000 sf or less" or "Retail, over 5,000 sf."
4	Table 4.1 Use Table	Remove "Sporting goods store" as it will be included under "Retail, 5,000 sf or less" or "Retail, over 5,000 sf."
4	Table 4.1 Use Table	Remove "Thrift, secondhand, antique store" as it will be included under "Retail, 5,000 sf or less" or "Retail, over 5,000 sf."
4	Table 4.1 Use Table	Remove "Variety store" as it will be included under "Retail, 5,000 sf or less" or "Retail, over 5,000 sf."
Tempora	ry Commercial Uses	
4	Table 4.1 Use Table	Change "Temporary outdoor events" to "Temporary outdoor sales or event, seasonal".

Article	Section	Change
Services		
4	Table 4.1 Use Table	Change "Adult day care center" to "Adult Day Center".
4	Table 4.1 Use Table	Change "Adult day care facility" to "Adult daycare facility".
4	Table 4.1 Use Table	Change "Kennel, breeding or boarding" to "Kennel, breeding"
4	Table 4.1 Use Table	Remove "Photoengraving, typesetting and electrotyping" as it will be included under "Retail, 5,000 sf or less" or "Retail, over 5,000 sf."
4	Table 4.1 Use Table	Remove "Photographic studios" as it will be included under "Retail, 5,000 sf or less" or "Retail, over 5,000 sf."
4	Table 4.1 Use Table	Remove "Plumbing, HV/AC equipment establishments with no outdoor storage" as it will be included under a new use and definition of "Trade shops".
4	Table 4.1 Use Table	Change "Publishing or printing establishments" to "Printing or publishing establishments".
4	Table 4.1 Use Table	Remove "Quick copy printing store" as it will be included under "Retail, 5,000 sf or less" or "Retail, over 5,000 sf."
Services,	Medical and Health	
4	Table 4.1 Use Table	Change "Health services clinic" to "Clinic, health services".
4	Table 4.1 Use Table	Remove "Home healthcare service" as it will be included under a new use and definition of "Personal services establishment".
4	Table 4.1 Use Table	Change "Medical or dental laboratory" to "Laboratory, medical or dental".
Services,	Repair	
4	Table 4.1 Use Table	Remove "Furniture upholstery or repair, home appliance repair or service" as it will be included

Article	Section	Change
		under a new use and definition of "Personal services establishment".
4	Table 4.1 Use Table	Remove "Personal service, repair" as it will be included under "Personal services establishment".
Industrial		
4	Table 4.1 Use Table	Remove "Adult Day Care" was approved to be removed at 5/23/2022 City Council
4	Table 4.1 Use Table	Remove "Alcohol or alcoholic beverage manufacturing" as it will be included under "Industrial, light".
4	Table 4.1 Use Table	Remove "Alcohol outlet package stores" as it will be included under "Commercial as 5,000 sf of retail or less"
4	Table 4.1 Use Table	Remove "Automobile Brokerage" as it will be included under "Office Institutional" and "Office Institutional Transitional"
4	Table 4.1 Use Table	Remove "Automobile/truck manufacturing" as it will be included under "Industrial, heavy".
4	Table 4.1 Use Table	Add "Brewpub/Beer Growler, Accessory" as it will be included under "Industrial, light".
4	Table 4.1 Use Table	Remove "Automobile Brokerage" as it will be included under "Office Institutional" and "Office Institutional Transitional"
4	Table 4.1 Use Table	Add "Brewery Craft" as it will be included under "Industrial, light".
4	Table 4.1 Use Table	Add "Brewery Large Scale" as it will be included under "Industrial, heavy".
4	Table 4.1 Use Table	Remove "Brick, clay, tile or concrete products terracotta manufacturing" as it will be included under "Industrial, heavy".
4	Table 4.1 Use Table	Remove "Cement, lime, gypsum, or plaster of Paris manufacturing" as it will be included under "Industrial, heavy".

Article	Section	Change
4	Table 4.1 Use Table	Remove "Compressed gas fuel station" as it will be included under "Industrial, heavy" or "Industrial, light".
4	Table 4.1 Use Table	Remove "Chemical manufacture, organic or inorganic" as it will be included under "Industrial, heavy".
4	Table 4.1 Use Table	Add "Distillery Craft" as it will be included under "Industrial, light".
4	Table 4.1 Use Table	Add "Distillery Large Scale" as it will be included under "Industrial, heavy"
4	Table 4.1 Use Table	Remove "Distillation of bones or glue manufacture" as this use is prohibited.
4	Table 4.1 Use Table	Remove "Dye works" as this use is prohibited.
4	Table 4.1 Use Table	Remove "Explosives manufacture" as this use is prohibited.
4	Table 4.1 Use Table	Remove "Fabricated metal manufacture" as it will be included under "Industrial, heavy".
4	Table 4.1 Use Table	Remove "Fuel dealers, manufactures, or wholesalers" as manufacture is prohibited.  "Fuel dealers or wholesalers" will be included under "Industrial, heavy" or "Industrial, light".
4	Table 4.1 Use Table	Remove "Ice manufacturing plant" as it will be included under "Industrial, heavy".
4	Table 4.1 Use Table	Remove "Incineration of garbage or refuse when conducted within an enclosed plant" as this use is prohibited.
4	Table 4.1 Use Table	Remove "Leather manufacturing or processing" as it will be included under "Industrial, heavy".
4	Table 4.1 Use Table	Remove "Light malt beverage manufacturer" as it will be included under "Industrial, heavy" or "Industrial, light".
4	Table 4.1 Use Table	Change "Light manufacturing" to "Manufacturing, light".
4	Table 4.1 Use Table	Remove "Paper or pulp manufacture" as this use is prohibited.

Article	Se	ction	Change
4	Та	ble 4.1 Use Table	Remove "Petroleum or inflammable liquids production, refining" as this use is prohibited.
4	Table 4.1 Use Table		Remove "Radioactive materials, utilization, manufacture, processing or emission" as this use is prohibited.
4	Table 4.1 Use Table		Remove "Repair/manufacture of clocks, watches, toys, electrical appliances, electronics" as it will be included under "Industrial, light".
4	Table 4.1 Use Table		Change "Research, experimental or testing laboratories" to "Research and training facilities"
4	Table 4.1 Use Table		Remove "Rubber or plastics manufacture" as this use is prohibited.
4	Table 4.1 Use Table		Remove "Smelting: copper, iron, zing or ore" as this use is prohibited.
4	Table 4.1 Use Table		Change "Storage yard for damaged or confiscated vehicles" to "Storage yard for vehicles".
4	Table 4.1 Use Table		Remove "Sugar refineries" as this use is prohibited.
		Γ	
4	Table 4.1 Use Table		Remove "Tire retreading and recapping" as this use is prohibited.
4 Table 4.1 Use Table		Table 4.1 Use Table	Remove "Transportation equipment

4	Table 4.1 Use Table	Remove "Tire retreading and recapping" as this use is prohibited.
4	Table 4.1 Use Table	Remove "Transportation equipment manufacture" as it will be included under "Industrial, heavy".
4	Table 4.1 Use Table	Change "Truck stop or terminal" to two uses "Truck stop" and "Truck terminal" as they mean different things.
Communication - Utility		
4	Table 4.1 Use Table	Change "Electric transformer station, gas regulator station or telephone exchange" to "Essential services".
Article	Section	Change
4	4.2.29 Heavy	Remove outdated reference to landfills.

	Industrial Uses	
4	4.2.49 Solid waste facility regulations	Deleted section, which included outdated reference to landfills which are now prohibited.
4	4.3.5 Temporary outdoor sales or events	Updated terms
6	Table 6.2 Off-street Parking Ratios	Updated terms
7	7.4.7.D. Biomedical waste facility	Removed outdated subsection dealing with prohibited use.
Agricultural		
Animal Orient	ted Agriculture	
9	9.1.3 Defined Terms	Add the following definition: "Livestock sales pavilion - any place or establishment conducted or operated for compensation or profit consisting of pens, or other enclosures, in which house horses, cattle, mules, burros, swine, sheep, goats and poultry are temporarily received, held, assembled and/or slaughtered for either public or private sale."
9	9.1.3 Defined Terms	Rename "Riding Stable" to "Riding academies or stables" and change existing definition to "Riding Academies or Stables - a building where horses and ponies are sheltered, fed, or kept and where riding lessons may be provided."
Residential		
Dwellings		1
9	9.1.3 Defined Terms	Rename "Cottage Homes" to "Dwelling, cottage home".
9	9.1.3 Defined Terms	Rename "Live-work unit" to "Live/work unit".
Housing and Lodging		
9	9.1.3 Defined Terms	Delete "Home stay bed and breakfast" as it will be considered "Bed and Breakfast Establishment".
Institutional/	Public	
Community Fa	acilities	

	1	
9	9.1.3 Defined Terms	Add the following definition: "Government facilities - Buildings or office space utilized for the provision of services by the City of Stonecrest, DeKalb County, the State of Georgia, or the Federal Government including outdoor activities and parking. Such uses include, but are not limited to, the municipal building, fire stations, police stations, government offices, public parks and recreation related facilities and other similar uses."
9	9.1.3 Defined Terms	Add the following definition: "Swimming pools, commercial – any indoor or outdoor structure, chamber, or tank containing a body of water for swimming, diving, or bathing that is intended to be used for such purposes and is operated for profit through a membership or daily fee."
Commercial		
Automobile, l	boat and trailer sales and	d service
9	9.1.3 Defined Terms	Change "Automobile repair and maintenance, major" to "Automobile repair, major".
9	9.1.3 Defined Terms	Change "Automobile repair and maintenance, minor" to "Automobile repair, minor".
Recreation ar	nd entertainment	
9	9.1.3 Defined Terms	Add the following definition: "Commercial entertainment means places of amusement or assembly including but not limited to motion picture theaters or cinemas, live theater, comedy clubs, bowling alleys, dance halls, skating rinks, etc. This definition does not include night clubs, party houses or brewpubs."
Office		
9	9.1.3 Defined Terms	Add the following definition: "Office, building or construction – a temporary structure used as an office or storage for construction operations and is located at the construction site."
9	9.1.3 Defined Terms	Change the definition of "General business See Office, professional."
Retail		

9 Temporary Co	9.1.3 Defined Terms  ommercial Uses  9.1.3 Defined Terms	Add the following definition: "Trade shops - a building designed and equipped for carrying on the trades of metal working, woodworking, welding, plumbing, HVAC, machine work, electrical work, roofing or siding and glasswork and includes contracting in these trades."  Add the following definition "Temporary trailer – a enclosed or unenclosed structure, on wheels, that is used for temporary storage purposes."
Transportatio	n and Storage	
9	9.1.3 Defined Terms	Add the following definition: "Bus or rail station or terminal – a designated place where a bus or train temporarily stops to embark or disembark passengers. A terminal is the location where the bus or train starts or ends its scheduled route."
9	9.1.3 Defined Terms	Change "Commercial Parking Lot" to "Parking lot, commercial" and add the following definition: "Parking lot, commercial - means any area designed for temporary storage of motor vehicles by the motoring public in normal operating condition, for profit.
9	9.1.3 Defined Terms	Change "Commercial parking garage" to "Parking garage, commercial".
Services		
9	9.1.3 Defined Terms	Add the following definition: "Bank, credit unions or other similar financial institutions — any building, property or activity of which the principal use or purpose is for federally insured depository purposes and including the provision of financial services such as loans and automated teller machines, but does not include cash advance, check cashing establishments, short-term loan, and pay day lending."
9	9.1.3 Defined Terms	Change "Check cashing facility to "Check cashing establishment".

9	9.1.3 Defined Terms	Add the following definition: "Coin Laundry - an establishment with coin-operated clothing washing machines and dryers for public use."
9	9.1.3 Defined Terms	Add the following definition: "Outdoor storage, commercial - the keeping, in an unenclosed area, of any goods, materials, or merchandise associated for a daily, monthly or annual fee. This term does not include the parking of any vehicles or outdoor display of merchandise."
Industrial		
9	9.1.3 Defined Terms	Add the following definition: "Heavy equipment repair, service or trade – a building or lot used for the repair, servicing, lease or sale of heavy equipment."
9	9.1.3 Defined Terms	Add the following definition: "Railroad car classification yard or team truck yard – An area used to separate rail cars onto one of several tracks or reconfigure team trucks into different configurations."
9	9.1.3 Defined Terms	Modify the definition of "Tow service" to "Towing or wreckage service – a business engaged in the transport or conveyance of vehicles from one point to another, for a fee, by use of a flatbed truck, tow truck or wrecker truck but does not include disposal, permanent disassembly, salvage, or accessory storage of inoperable vehicles."
9	9.1.3 Defined Terms	Revise the definition of Truck Terminal — "Truck terminal means a building, structure or place at an industrial facility where trucks load and unload cargo and freight and where the cargo and freight may be broken down or aggregated into smaller or larger loads for transfer to other trucks or modes of transportation. This is not intended for long term warehousing or storage of inventory or for retail sales, but to serve solely as a transfer facility."
9	9.1.3 Defined Terms	Add the following definition: "Warehousing or storage means a business establishment primarily engaged in the indoor or enclosed storage of merchandise, goods, and materials,

		not including "mini-warehouses", "self-storage
		facilities," or "truck terminals."
Communic	cation - Utility	
9	9.1.3 Defined Terms	Add the following definition: "Essential services - the erection, construction, alteration, or maintenance by public utilities or City departments of overhead, surface or underground gas, electrical steam, or water, distribution or transmission systems, collection, communication, supply or disposal systems, including mains, drains, sewers, pipes, conduits, tunnels, wires, cables, fire alarm boxes, police call boxes, traffic signals, hydrants, poles, electrical substation, gas regulator stations and other similar equipment and accessories in connection therewith, reasonably necessary for the furnishing of adequate service by such utility or City department or for the public health, safety, or general welfare, shall be exempt from the regulations of this code. The installation shall conform to Federal Communications Commission and Federal Aviation Agency rules and regulations, and those of other authorities having jurisdiction."
9	9.1.3 Defined Terms	Add the following definition: "Radio or television broadcasting studio - An establishment primarily engaged in the provision of broadcasting and other information relay services accomplished through the use of electronic, fiber optic, satellite, and telephonic mechanisms, including film and sound recording, a radio station, television studio or a telegraphic service office."
9	9.1.3 Defined Terms	Add the following definition: "Radio or television broadcasting transmission facility - is an installation or facility used for transmitting terrestrial radio frequency and video signals for radio, television, wireless communication, broadcasting, microwave link, mobile telephone or other similar purposes."
Wireless T	elecommunication	

9	9.1.3 Defined Terms	Add the following definition: "Wireless
		Telecommunication Facilities – See Sub-section
		4.2.57.B. – Supplemental Uses, Wireless
		telecommunications for the meaning of terms
		used in that section, including the following:
		Accessory-equipment (or Equipment)
		2. Administrative approval
		3. Administrative review
		4. Alternative Telecommunication Support
		Structure
		5. Antenna
		6. Applicant
		7. Application
		8. Attached wireless telecommunications
		facility
		9. Carrier on wheels or cell on wheels
		(COW)
		10. Collocate or collocation
		11. Commission
		12. Distributed antenna systems (DAS)
		13. Equipment compound
		14. FAA
		15. FCC
		16. Geographic search area (GSA)
		17. Grantee
		18. Guyed Structure
		19. Height
		20. Modification
		21. Ordinary maintenance
		22. Provider
		23. Public Right(s)-of-Way
		24. Public Street
		25. Small Cell or Small-Cell Installation
		26. Substantial increase in size
		27. Telecommunications Facility
		28. Telecommunications Service(s)
		29. Telecommunications Support Structure
		30. Utility
		31. Visual Quality

### **Chapter 27 ZONING ORDINANCE**

### **CONTENTS:**

Chapter 27 ZONING ORDINANCE	1
ARTICLE 1. GENERAL REQUIREMENTS	1
DIVISION 1. GENERAL PROVISIONS	1
Sec. 1.1.1. Short title.	1
Sec. 1.1.2. Effective date	1
Sec. 1.1.3. Purpose and intent of code	1
Sec. 1.1.4. Minimum requirements	2
Sec. 1.1.5. Authority	2
Sec. 1.1.6. General applicability.	2
Sec. 1.1.7. Applicability to all property.	3
Sec. 1.1.8. General prohibition.	3
Sec. 1.1.9. Interpretation and authority to administer.	3
Sec. 1.1.10. Components of zoning ordinance	3
Sec. 1.1.11. Transitional provisions.	3
Sec. 1.1.12. Relation to and conflict with other provisions	6
Sec. 1.1.13. Relation to private agreements.	6
Sec. 1.1.14. Zoning maps	6
Sec. 1.1.15. Interpretation of zoning maps.	7
Sec. 1.1.16. Rules applicable to parcels split into two or more zoning districts	8
Sec. 1.1.18. Transition period	
Sec. 1.1.19. Annexation	8
DIVISION 2. RELATIONSHIP TO COMPREHENSIVE PLAN	9
Sec. 1.2.1. Relationship to comprehensive plan.	9
ARTICLE 2. DISTRICT REGULATIONS	10
DIVISION 1. ESTABLISHMENT OF DISTRICTS	10
Sec. 2.1.1. Districts established	10
Sec. 2.1.2. Prior district classifications and conversion	11
Sec. 2.1.3. Additional regulations.	11
Sec. 2.1.4. Reserved.	11
Sec. 2.1.5. Permitted uses	11
DIVISION 2. RESIDENTIAL ZONING DISTRICTS: DIMENSIONAL REQUIREMENTS	11
Sec. 2.2.1. Dimensional requirements.	11
DIVISION 3. RE (RESIDENTIAL ESTATE) DISTRICT	13

	Sec. 2.3.1. Statement of purpose and intent.	.13
	Sec. 2.3.2. Permitted and special land uses.	13
	Sec. 2.3.3. Dimensional requirements.	16
	Sec. 2.3.4. Site and building design standards.	16
DIVIS	SION 4. RLG (RESIDENTIAL LARGE LOT) DISTRICT	16
	Sec. 2.4.1. Statement of purpose and intent.	16
	Sec. 2.4.2. Permitted and special land uses.	17
	Sec. 2.4.3. Dimensional requirements.	18
	Sec. 2.4.4. Site and building design standards.	18
DIVIS	SION 5. R-100 (RESIDENTIAL MEDIUM LOT-100) DISTRICT	19
	Sec. 2.5.1. Statement of purpose and intent.	.19
	Sec. 2.5.2. Permitted and special land uses.	.19
	Sec. 2.5.3. Dimensional requirements.	21
	Sec. 2.5.4. Site and building design standards.	21
DIVIS	SION 6. R-85 (RESIDENTIAL MEDIUM LOT-85) DISTRICT	.22
	Sec. 2.6.1. Statement of purpose and intent.	.22
	Sec. 2.6.2. Permitted and special land uses.	22
	Sec. 2.6.3. Dimensional requirements.	24
	Sec. 2.6.4. Site and building design standards.	24
DIVIS	SION 7. R-75 (RESIDENTIAL MEDIUM LOT-75) DISTRICT	24
	Sec. 2.7.1. Statement of purpose and intent.	24
	Sec. 2.7.2. Permitted and special land uses.	25
	Sec. 2.7.3. Dimensional requirements.	27
	Sec. 2.7.4. Site and building design standards.	27
DIVIS	SION 8. R-60 (RESIDENTIAL SMALL LOT-60) DISTRICT	.27
	Sec. 2.8.1. Statement of purpose and intent.	.27
	Sec. 2.8.2. Permitted and special land uses.	.28
	Sec. 2.8.3. Dimensional requirements.	.29
	Sec. 2.8.4. Site and building design standards.	.30
DIVIS	SION 9. MHP (MOBILE HOME PARK) DISTRICT	.30
	Sec. 2.9.1. Statement of purpose and intent.	.30
	Sec. 2.9.2. Permitted and special land uses.	.30
	Sec. 2.9.3. Dimensional requirements.	.32
	Sec. 2.9.4. Site and building design standards.	.32
	Sec. 2.9.5. Transitional buffer zone requirement.	.32
DIVIS	SION 10. RNC (RESIDENTIAL NEIGHBORHOOD CONSERVATION) DISTRICT	.32
	Sec. 2.10.1. Scope of provisions	32

Se	c. 2.10.2. Statement of purpose and intent.	32
Se	c. 2.10.3. Permitted and special land uses.	33
Se	c. 2.10.4. Scaled site plan	35
Se	c. 2.10.5. Calculation and design of greenspace.	36
Se	c. 2.10.6. Development standards and permitted uses.	37
Se	c. 2.10.7. Minimum lot width; minimum lot size; building setback; street width; and priva	te
	drive width requirements.	37
Se	c. 2.10.8. Maximum height of buildings.	39
Se	c. 2.10.9. Maximum lot coverage.	39
Se	c. 2.10.10. Ownership, control, and maintenance of required greenspace	39
Se	c. 2.10.11. Off-street parking requirements	40
Se	c. 2.10.12. Relation of RNC (Residential Neighborhood Conservation) District regulations subdivision or other regulations.	
	I 11. MEDIUM AND HIGH DENSITY RESIDENTIAL ZONING DISTRICTS: DIMENSIONAL	42
Se	c. 2.11.1. Medium and high density ranges.	42
Se	c. 2.11.2. Dimensional requirements.	42
DIVISION	I 12. RSM (SMALL LOT RESIDENTIAL MIX) DISTRICT	45
Se	c. 2.12.1. Statement of purpose and intent.	45
Se	c. 2.12.2. Permitted and special land uses	45
Se	c. 2.12.3. Dimensional requirements.	47
Se	c. 2.12.4. Site and building design standards	47
Se	c. 2.12.5. Density and location criteria	47
Se	c. 2.12.6. Amenity proximity requirements	48
Se	c. 2.12.7. Bonus density qualifying standards.	49
DIVISION	I 13. MR-1 (MEDIUM DENSITY RESIDENTIAL-1) DISTRICT	50
Se	c. 2.13.1. Statement of purpose and intent.	50
Se	c. 2.13.2. Permitted and special land uses.	51
Se	c. 2.13.3. Dimensional requirements.	53
Se	c. 2.13.4. Site and building design standards	53
Se	c. 2.13.5. Density and location criteria.	53
DIVISION	I 14. MR-2 (MEDIUM DENSITY RESIDENTIAL-2) DISTRICT	54
Se	c. 2.14.1. Statement of purpose and intent.	54
Se	c. 2.14.2. Permitted and special land uses.	54
Se	c. 2.14.3. Dimensional requirements.	57
Se	c. 2.14.4. Site and building design standards.	57
Se	c. 2.14.5. Density and location criteria.	57
Sa	c 2.14.6. Ruilding heights	57

DIVISION 15. HR-1 (HIGH DENSITY RESIDENTIAL-1) DISTRICT	59
Sec. 2.15.1. Statement of purpose and intent.	59
Sec. 2.15.2. Permitted and special land uses.	59
Sec. 2.15.3. Dimensional requirements.	61
Sec. 2.15.4. Site and building design standards.	61
Sec. 2.15.5. Density and location criteria	62
Sec. 2.15.6. Building heights.	62
DIVISION 16. HR-2 (HIGH DENSITY RESIDENTIAL-2) DISTRICT	63
Sec. 2.16.1. Statement of purpose and intent.	63
Sec. 2.16.2. Permitted and special land uses.	63
Sec. 2.16.3. Dimensional requirements.	65
Sec. 2.16.4. Site and building design standards.	65
Sec. 2.16.5. Density and location criteria	66
Sec. 2.16.6. Building heights.	66
DIVISION 17. HR-3 (HIGH DENSITY RESIDENTIAL-3) DISTRICT	67
Sec. 2.17.1. Statement of purpose and intent.	67
Sec. 2.17.2. Permitted and special land uses.	67
Sec. 2.17.3. Dimensional requirements.	69
Sec. 2.17.4. Site and building design standards.	69
Sec. 2.17.5. Density and location criteria	70
Sec. 2.17.6. Building heights.	70
DIVISION 18. MIXED-USE ZONING DISTRICTS	71
Sec. 2.18.1. Statement of purpose and intent.	71
Sec. 2.18.2. Mixed-use district densities.	71
Sec. 2.18.3. Mixed-use dimensional requirements.	72
DIVISION 19. MU-1 (MIXED-USE LOW DENSITY) DISTRICT	74
Sec. 2.19.1. Dimensional requirements.	74
Sec. 2.19.2. Site and building design standards.	75
Sec. 2.19.3. Permitted and special land uses.	75
Sec. 2.19.4. MU-1 (Mixed-Use Low Density) District rezoning submittal requirements	77
Sec. 2.19.5. Mixed-use building restrictions.	78
Sec. 2.19.6. Density and location criteria (MU-1 District)	78
Sec. 2.19.7. Reserved.	80
Sec. 2.19.8. MU-1 retail size restrictions	80
DIVISION 20. MU-2 (MIXED-USE LOW-MEDIUM DENSITY) DISTRICT	81
Sec. 2.20.1. District requirements, standards and criteria.	81
Sec. 2.20.2. Permitted and special land uses	81

DIVISION 21. MU-3 (MIXED-USE MEDIUM DENSITY) DISTRICT	84
Sec. 2.21.1. District requirements, standards and criteria	84
Sec. 2.21.2. Permitted and special land uses.	84
DIVISION 22. MU-4 (MIXED-USE HIGH DENSITY) DISTRICT	87
Sec. 2.22.1. District requirements, standards and criteria	87
Sec. 2.22.2. Permitted and special land uses.	87
DIVISION 23. MU-5 (MIXED-USE VERY HIGH DENSITY) DISTRICT	90
Sec. 2.23.1. District requirements, standards and criteria	90
Sec. 2.23.2. Permitted and special land uses.	90
DIVISION 24. NONRESIDENTIAL ZONING DISTRICTS: DIMENSIONAL REQUIREMENTS	93
Sec. 2.24.1. Dimensional requirements.	93
DIVISION 25. NS (NEIGHBORHOOD SHOPPING) DISTRICT	95
Sec. 2.25.1. Statement of purpose and intent.	95
Sec. 2.25.2. Intensity limitations.	96
Sec. 2.25.3. Permitted and special land uses.	96
Sec. 2.25.4. Dimensional requirements.	98
Sec. 2.25.5. Site and building design standards.	98
DIVISION 26. C-1 (LOCAL COMMERCIAL) DISTRICT	98
Sec. 2.26.1. Statement of purpose and intent.	98
Sec. 2.26.2. Permitted and special land uses.	98
Sec. 2.26.3. Dimensional requirements.	102
Sec. 2.26.4. Site and building design standards.	102
DIVISION 27. C-2 (GENERAL COMMERCIAL) DISTRICT	103
Sec. 2.27.1. Statement of purpose and intent.	103
Sec. 2.27.2. Permitted and special land uses.	103
Sec. 2.27.3. Dimensional requirements.	107
Sec. 2.27.4. Site and building design standards.	107
DIVISION 28. OD (OFFICE-DISTRIBUTION) DISTRICT	107
Sec. 2.28.1. Statement of purpose and intent.	107
Sec. 2.28.2. Permitted and special land uses.	107
Sec. 2.28.3. Dimensional requirements.	110
Sec. 2.28.4. Site and building design standards.	110
DIVISION 29. OI (OFFICE-INSTITUTIONAL) DISTRICT	110
Sec. 2.29.1. Statement of purpose and intent.	110
Sec. 2.29.2. Permitted and special land uses.	110
Sec. 2.29.3. Dimensional requirements.	113
Sec. 2.29.4. Site and huilding design standards	113

DIVISION 30. OIT (OFFICE-INSTITUTIONAL-TRANSITIONAL) DISTRICT	114
Sec. 2.30.1. Statement of purpose and intent.	114
Sec. 2.30.2. Permitted and special land uses.	114
Sec. 2.30.3. Dimensional requirements.	117
Sec. 2.30.4. Site and building design standards.	117
DIVISION 31. M (LIGHT INDUSTRIAL) DISTRICT	117
Sec. 2.31.1. Statement of purpose and intent.	117
Sec. 2.31.2. Permitted and special land uses.	117
Sec. 2.31.3. Dimensional requirements.	121
Sec. 2.31.4. Site and building design standards.	121
Sec. 2.31.5 Conversion of buildings to residential prohibited	121
DIVISION 32. M-2 (HEAVY INDUSTRIAL) DISTRICT	121
Sec. 2.32.1. Statement of purpose and intent.	121
Sec. 2.32.2. Permitted and special land uses.	122
Sec. 2.32.3. Dimensional requirements.	125
Sec. 2.32.4. Site and building design standards.	125
Sec. 2.32.5. [RESERVED]	125
Sec. 2.32.6. – Conversion of buildings to residential use prohibited	125
ARTICLE 3. OVERLAY DISTRICT REGULATIONS	125
DIVISION 1. OVERLAY DISTRICTS	125
Sec. 3.1.1. Overlay districts generally.	126
Sec. 3.1.2. Purpose and intent.	126
Sec. 3.1.3. Plan submittal, review and approval.	127
Sec. 3.1.4. Conceptual plan package review.	127
Sec. 3.1.5. Final design package.	129
Sec. 3.1.6. – Overlay Use table.	130
DIVISION 4. ARABIA MOUNTAIN CONSERVATION OVERLAY DISTRICT	143
Sec. 3.4.1. Title.	143
Sec. 3.4.2. Purpose and intent.	143
Sec. 3.4.3. District boundaries.	143
Sec. 3.4.4. Applicability of regulations.	144
Sec. 3.4.5. Principal uses and principal structures.	144
Sec. 3.4.6. Accessory uses and accessory structures.	145
Sec. 3.4.7. Lot coverage.	145
Sec. 3.4.8. Clearing and grading of lots.	145
Sec. 3.4.9. Development standards.	146
Sec. 3.4.9.1. Non-residential zoning district dimensional requirements	147

	Sec. 3.4.9.1.a. Design standards	.148
	Sec. 3.4.9.2 Height limitation.	.149
	Sec. 3.4.10. Tree removal and replacement.	.150
	Sec. 3.4.11. Protection of steep slopes.	.150
	Sec. 3.4.12. Driveways.	.150
	Sec. 3.4.13. Recording of conservation easements.	.150
	Sec. 3.4.14. Notation of all conservation easements on official zoning maps	.150
	Sec. 3.4.15. Lighting	.150
	Sec. 3.4.16. Density bonus.	.151
	Sec. 3.4.17. Approval of plats where density bonus permitted	.151
	Sec. 3.4.18. AMCOD advisory committee.	.151
	Sec. 3.4.19. Residential properties which are not subject to sections 3.4.7 and 3.4.8	.151
DIVIS	ION 5. STONECREST AREA OVERLAY DISTRICT	.152
	Sec. 3.5.1. Scope of regulations.	.152
	Sec. 3.5.2. Applicability of regulations.	.152
	Sec. 3.5.3. Statement of purpose and intent.	.152
	Sec. 3.5.4. District boundaries.	.153
	Sec. 3.5.5. Open space.	.153
	Sec. 3.5.6. Greenspace requirements.	.154
	Sec. 3.5.7. Transitional buffer zone requirements.	.155
	Sec. 3.5.8. Street standards.	.155
	Sec. 3.5.9. Underground utilities.	.156
	Sec. 3.5.10. Streetlights	.156
	Sec. 3.5.11. Interparcel access.	.156
	Sec. 3.5.12. Multi-modal access plans required	.156
	Sec. 3.5.13. High-rise mixed-use zone (Tier I Zone).	.157
	Sec. 3.5.14. Mid-rise mixed-use zone (Tier II Zone).	.158
	Sec. 3.5.15. Low-rise mixed-use zone (Tier III).	.160
	Sec. 3.5.15.1. Transitional mixed use zone (Tier IV).	.163
	Sec. 3.5.15.2. Cluster village mixed-use zone (Tier V)	.166
	Sec. 3.5.15.3. Viewshed zone (Tier VI).	.169
	Sec. 3.5.16. Shared parking	.169
	Sec. 3.5.17. Permits for uses.	.169
	Sec. 3.5.18. Design guidelines.	.170
	Sec. 3.5.19. Plans required; certificates of compliance.	.170
	Sec. 3.5.20. Conceptual plan package review.	.170
טוייוכ	TION 22 INTERSTATE 20 CORDINOR COMPATIBLE LISE OVERLAY DISTRICT	172

Sec. 3.33.1. Scope of regulations	172
Sec. 3.33.2. Applicability of regulations.	172
Sec. 3.33.3. Statement of purpose and intent.	172
Sec. 3.33.4. District boundaries and maps.	173
Sec. 3.33.5. Principal uses and structures.	174
Sec. 3.33.6. Prohibited uses.	176
Sec. 3.33.7. Accessory uses and structures.	176
Sec. 3.33.8. Special permits.	177
Sec. 3.33.9. Development standards	177
Sec. 3.33.10. Open space requirements.	178
Sec. 3.33.11. Transitional buffer zone and transitional height requirements	179
Sec. 3.33.12. Architectural regulations.	180
Sec. 3.33.13. Landscaping requirements.	180
Sec. 3.33.14. Sidewalks, street tree planting zone, landscaping and ground cover	er
requirements, and curb cuts	181
Sec. 3.33.15. Underground utilities	182
Sec. 3.33.16. Streetlights and street furnishings	182
Sec. 3.33.17. Street and interparcel access.	182
Sec. 3.33.18. Multimodal access plans required	182
Sec. 3.33.19. Sign regulations.	182
Sec. 3.33.20. Shared parking.	183
Sec. 3.33.21. Design guidelines.	184
Sec. 3.33.22. Plans required; certificates of compliance.	184
Sec. 3.33.23. Conceptual plan package review.	184
Sec. 3.33.24. Final design package review and approval process	186
Sec. 3.33.25. Final approval of plans	186
RTICLE 4. USE REGULATIONS	187
DIVISION 1. OVERVIEW OF USE CATEGORIES AND USE TABLE	187
Sec. 4.1.1. Overview	187
Sec. 4.1.2. Interpretation of unlisted uses.	187
Sec. 4.1.3. Use table.	187
DIVISION 2. SUPPLEMENTAL USE REGULATIONS	199
Sec. 4.2.1. Accessory buildings, structures, and uses	199
Sec. 4.2.2. Accessory buildings, structures and uses; location, yard and building	; •
restrictions.	199
Sec. 4.2.3. Accessory dwelling unit, guesthouse, in-law suite	200
Sec. 4.2.4. Adult daycare center (seven or more clients)	201
Sec. 4.2.5. Adult daycare facility (up to six clients).	201

Sec. 4.2.6. Sexually oriented businesses.	202
Sec. 4.2.7. Agriculture and forestry	204
Sec. 4.2.8. Alcohol outlets, retail, package liquor store.	206
Sec. 4.2.9. Amateur radio service antenna structure	206
Sec. 4.2.10. Issuance of license and employee permits; employee permit fees	207
Sec. 4.2.11. Animal care facilities.	208
Sec. 4.2.12. Antennas, satellite dishes, television receivers.	209
Sec. 4.2.13. Automobile wash service, principal, accessory, detail or mobile	209
Sec. 4.2.14. Automotive sales and service; boat, trailer sales and service	209
Sec. 4.2.15. Bed and breakfast inn and home stay.	212
Sec. 4.2.16. Building and construction office, landscape contractors	212
Sec. 4.2.17. Cemetery, columbarium, mausoleum, as principal use	212
Sec. 4.2.18. Check cashing.	213
Sec. 4.2.19. Child daycare facility (up to six children), or child daycare center (seven or	more
children)	213
Sec. 4.2.20. Coliseum, stadium, amphitheater.	214
Sec. 4.2.21. Commercial recreation and entertainment	214
Sec. 4.2.22. Crematories.	216
Sec. 4.2.23. Drive-through facility, restaurant.	216
Sec. 4.2.24. Dwellings; cottage, mobile home, townhouse, urban single-family, and	
Sec. 4.2.24. Dwellings; cottage, mobile home, townhouse, urban single-family, and condominium.	217
condominium.	217
condominium	217 217
condominium.  Sec. 4.2.25. Emission stations.  Sec. 4.2.26. Extended stay motels/hotels.	217 217 218
condominium.  Sec. 4.2.25. Emission stations.  Sec. 4.2.26. Extended stay motels/hotels.  Sec. 4.2.27. Farmers markets, temporary seasonal.	217 217 218 219
condominium.  Sec. 4.2.25. Emission stations.  Sec. 4.2.26. Extended stay motels/hotels.  Sec. 4.2.27. Farmers markets, temporary seasonal.  Sec. 4.2.28. Fuel pumps, accessory.	217 217 218 219
condominium.  Sec. 4.2.25. Emission stations.  Sec. 4.2.26. Extended stay motels/hotels.  Sec. 4.2.27. Farmers markets, temporary seasonal.  Sec. 4.2.28. Fuel pumps, accessory.  Sec. 4.2.29. Heavy industrial uses.	217 217 218 219 221
condominium.  Sec. 4.2.25. Emission stations.  Sec. 4.2.26. Extended stay motels/hotels.  Sec. 4.2.27. Farmers markets, temporary seasonal.  Sec. 4.2.28. Fuel pumps, accessory.  Sec. 4.2.29. Heavy industrial uses.  Sec. 4.2.30. Heliport, general aviation airport.	217218219221222
condominium.  Sec. 4.2.25. Emission stations.  Sec. 4.2.26. Extended stay motels/hotels.  Sec. 4.2.27. Farmers markets, temporary seasonal.  Sec. 4.2.28. Fuel pumps, accessory.  Sec. 4.2.29. Heavy industrial uses.  Sec. 4.2.30. Heliport, general aviation airport.  Sec. 4.2.31. Home occupations and private educational uses.	217218219221222
condominium.  Sec. 4.2.25. Emission stations.  Sec. 4.2.26. Extended stay motels/hotels.  Sec. 4.2.27. Farmers markets, temporary seasonal.  Sec. 4.2.28. Fuel pumps, accessory.  Sec. 4.2.29. Heavy industrial uses.  Sec. 4.2.30. Heliport, general aviation airport.  Sec. 4.2.31. Home occupations and private educational uses.  Sec. 4.2.32. Late-night establishments and night clubs.	217218219221222222223
condominium.  Sec. 4.2.25. Emission stations.  Sec. 4.2.26. Extended stay motels/hotels.  Sec. 4.2.27. Farmers markets, temporary seasonal.  Sec. 4.2.28. Fuel pumps, accessory.  Sec. 4.2.29. Heavy industrial uses.  Sec. 4.2.30. Heliport, general aviation airport.  Sec. 4.2.31. Home occupations and private educational uses.  Sec. 4.2.32. Late-night establishments and night clubs.  Sec. 4.2.33. Live-work.	217217218219221222222224
condominium.  Sec. 4.2.25. Emission stations.  Sec. 4.2.26. Extended stay motels/hotels.  Sec. 4.2.27. Farmers markets, temporary seasonal.  Sec. 4.2.28. Fuel pumps, accessory.  Sec. 4.2.29. Heavy industrial uses.  Sec. 4.2.30. Heliport, general aviation airport.  Sec. 4.2.31. Home occupations and private educational uses.  Sec. 4.2.32. Late-night establishments and night clubs.  Sec. 4.2.33. Live-work.  Sec. 4.2.34. Mines, mining, quarries, gravel pits, borrow pits, and sand pits.	217217218221221222222224224
condominium.  Sec. 4.2.25. Emission stations.  Sec. 4.2.26. Extended stay motels/hotels.  Sec. 4.2.27. Farmers markets, temporary seasonal.  Sec. 4.2.28. Fuel pumps, accessory.  Sec. 4.2.29. Heavy industrial uses.  Sec. 4.2.30. Heliport, general aviation airport.  Sec. 4.2.31. Home occupations and private educational uses.  Sec. 4.2.32. Late-night establishments and night clubs.  Sec. 4.2.33. Live-work.  Sec. 4.2.34. Mines, mining, quarries, gravel pits, borrow pits, and sand pits.  Sec. 4.2.35. Mini-warehouses.	217218219221222223224224225
condominium.  Sec. 4.2.25. Emission stations.  Sec. 4.2.26. Extended stay motels/hotels.  Sec. 4.2.27. Farmers markets, temporary seasonal.  Sec. 4.2.28. Fuel pumps, accessory.  Sec. 4.2.29. Heavy industrial uses.  Sec. 4.2.30. Heliport, general aviation airport.  Sec. 4.2.31. Home occupations and private educational uses.  Sec. 4.2.32. Late-night establishments and night clubs.  Sec. 4.2.33. Live-work.  Sec. 4.2.34. Mines, mining, quarries, gravel pits, borrow pits, and sand pits.  Sec. 4.2.35. Mini-warehouses.  Sec. 4.2.36. Moving buildings, requirements.	217218219221222223224224225226
condominium.  Sec. 4.2.25. Emission stations.  Sec. 4.2.26. Extended stay motels/hotels.  Sec. 4.2.27. Farmers markets, temporary seasonal.  Sec. 4.2.28. Fuel pumps, accessory.  Sec. 4.2.29. Heavy industrial uses.  Sec. 4.2.30. Heliport, general aviation airport.  Sec. 4.2.31. Home occupations and private educational uses.  Sec. 4.2.32. Late-night establishments and night clubs.  Sec. 4.2.33. Live-work.  Sec. 4.2.34. Mines, mining, quarries, gravel pits, borrow pits, and sand pits.  Sec. 4.2.35. Mini-warehouses.  Sec. 4.2.36. Moving buildings, requirements.  Sec. 4.2.37. Outdoor display and seating.	217218219221222224225226
condominium.  Sec. 4.2.25. Emission stations.  Sec. 4.2.26. Extended stay motels/hotels.  Sec. 4.2.27. Farmers markets, temporary seasonal.  Sec. 4.2.28. Fuel pumps, accessory.  Sec. 4.2.29. Heavy industrial uses.  Sec. 4.2.30. Heliport, general aviation airport.  Sec. 4.2.31. Home occupations and private educational uses.  Sec. 4.2.32. Late-night establishments and night clubs.  Sec. 4.2.33. Live-work.  Sec. 4.2.34. Mines, mining, quarries, gravel pits, borrow pits, and sand pits.  Sec. 4.2.35. Mini-warehouses.  Sec. 4.2.36. Moving buildings, requirements.  Sec. 4.2.37. Outdoor display and seating.  Sec. 4.2.38. Outdoor storage of materials, supplies, equipment or vehicles.	217218219221222223224225226226

Sec. 4.2.42. Places of worship, convents; monasteries; temporary religious meetings	229
Sec. 4.2.43. Private elementary, middle and high school.	230
Sec. 4.2.44. Salvage yard, junkyard	230
Sec. 4.2.45. School, specialized and vocational.	231
Sec. 4.2.46. Senior housing; independent and assisted living, nursing, and continuing car	e.231
Sec. 4.2.47. Service areas, outdoor, for nonresidential uses.	233
Sec. 4.2.48. Shelters for homeless or battered persons and transitional housing facilities	233
Sec. 4.2.50. Swimming pool, community.	233
Sec. 4.2.51. Telecommunications towers and antennas	233
Sec. 4.2.52. Tennis court, accessory to residential.	233
Sec. 4.2.53. Transit shelters.	234
Sec. 4.2.54. Truck stop.	234
Sec. 4.2.55. Urban garden or community gardens	234
Sec. 4.2.56. Utility structure necessary for transmission or distribution of service	236
Sec. 4.2.57. Wireless telecommunications	236
Sec. 4.2.58. Party Houses	255
Sec. 4.2.59. Short term vacation rental	255
Sec. 4.2.60. Smoking Lounges	256
Sec.4.2.61. Eating and Drinking Establishments that also operate another use	256
DIVISION 3. TEMPORARY USE REGULATIONS	257
Sec. 4.3.1. Temporary outdoor uses; general requirements.	257
Sec. 4.3.2. Duration, frequency and hours of operation of temporary outdoor uses	257
Sec. 4.3.3. Temporary outdoor seasonal activities.	258
Sec. 4.3.4. Temporary outdoor retail sales displays	259
Sec. 4.3.5. Temporary outdoor sales or events	260
Sec. 4.3.6. Yard sales.	261
Sec. 4.3.7. Temporary buildings, use and construction of	261
ARTICLE 5. SITE DESIGN AND BUILDING FORM STANDARDS	262
DIVISION 1. BLOCK AND LOT REQUIREMENTS	262
Sec. 5.1.1. Blocks.	262
Sec. 5.1.2. Lots.	262
Sec. 5.1.3. Lots, access.	263
Sec. 5.1.4. Lots, corner.	263
Sec. 5.1.5. Lots, double frontage	264
Sec. 5.1.6. Every use must be upon a lot of record	264
Sec. 5.1.7. Buildings on single-family and duplex lots	265
Sec. 5.1.8. Multiple principal buildings on a lot.	265

Sec. 5.1.9. Minimum lot size and minimum lot width.	265
Sec. 5.1.10. Maximum lot coverage.	265
Sec. 5.1.11. Street frontage for lots.	265
Sec. 5.1.12. Lots served by wells and septic tanks; sewer and water connections	265
DIVISION 2. GENERAL YARD AND MEASUREMENT PROVISIONS	266
Sec. 5.2.1. Minimum required yards and building setbacks	266
Sec. 5.2.2. Minimum floor area per dwelling unit	268
Sec. 5.2.3. Compatibility of new and existing subdivisions	268
Sec. 5.2.4. Transitional height plane.	269
Sec. 5.2.5. Height measurement requirements and thresholds	270
DIVISION 3. SUPPLEMENTAL STREET REGULATIONS AND TRAFFIC IMPACT	271
Sec. 5.3.1. Design standards by street type.	271
Sec. 5.3.2. Street connectivity	271
Sec. 5.3.3. Sight visibility triangles.	272
Sec. 5.3.4. Traffic impact study.	273
Sec. 5.3.5. Traffic calming features.	273
DIVISION 4. STREETSCAPE AND LANDSCAPING REQUIREMENTS	273
Sec. 5.4.1. Purpose and intent.	273
Sec. 5.4.2. Applicability.	274
Sec. 5.4.3. Streetscape elements and dimensions.	274
Sec. 5.4.4. Site and parking area landscaping.	279
Sec. 5.4.5. Transitional buffers	280
Sec. 5.4.6. Screening.	283
Sec. 5.4.7. Walls, fences, and retaining walls	283
DIVISION 5. OPEN SPACE STANDARDS	285
Sec. 5.5.1. Applicability.	285
Sec. 5.5.2. Maintenance, management and ownership	286
Sec. 5.5.3. Standards and design	287
DIVISION 6. SUPPLEMENTAL SITE IMPROVEMENTS	293
Sec. 5.6.1. Outdoor lighting	293
Sec. 5.6.2. Stormwater detention facilities.	294
DIVISION 7. BUILDING FORM AND CONFIGURATION STANDARDS	294
Sec. 5.7.1. Application of standards	294
Sec. 5.7.2. Exemptions and variances.	295
Sec. 5.7.3. Conflict with other standards and review.	295
Sec. 5.7.4. Materials	295
Sec. 5.7.5. Detached houses	297

Sec. 5.7.6. Single-family attached buildings.	300
Sec. 5.7.7. Multifamily, nonresidential, live/work and mixed-use buildings	305
Sec. 5.7.8. Large-scale retail; additional standards	308
ARTICLE 6. PARKING	311
Sec. 6.1.1. Introduction.	311
Sec. 6.1.2. Interpretation.	311
Sec. 6.1.3. Parking regulations, off-street parking spaces	311
Sec. 6.1.4. Off-street parking ratios.	314
Sec. 6.1.5. Off-street parking reduction for shared parking	318
Sec. 6.1.6. Shared driveways and interparcel access.	320
Sec. 6.1.7. Number of handicapped parking spaces required	320
Sec. 6.1.8. On-street parking	321
Sec. 6.1.9. Parking structures.	321
Sec. 6.1.10. Parking area landscaping.	321
Sec. 6.1.11. Paving surfaces.	321
Sec. 6.1.12. Stacking spaces.	322
Sec. 6.1.13. Valet parking requirements.	322
Sec. 6.1.14. Off-street loading requirements	322
Sec. 6.1.15. Parking of trailers in residential districts.	324
Sec. 6.1.16. Alternative fuel vehicles parking.	324
Sec. 6.1.17. Bicycle/moped parking requirements.	325
ARTICLE 7. ADMINISTRATION	326
DIVISION 1. GOVERNING BODIES AND AUTHORITY	326
Sec. 7.1.1. Purpose and intent; compliance with law.	326
Sec. 7.1.2. Governing bodies	326
DIVISION 2. GENERAL PROCEDURES	330
Sec. 7.2.1. Applications and public hearing	330
Sec. 7.2.2. Applications	331
Sec. 7.2.3. Reserved.	332
Sec. 7.2.4. Public hearings	332
Sec. 7.2.5 Community Impact Notification	333
DIVISION 3. ZONING AND COMPREHENSIVE PLAN AMENDMENTS AND PROCEDURES	334
Sec. 7.3.1. Initiation of proposals for text and map amendments	334
Sec. 7.3.2. Consistency with comprehensive plan.	334
Sec. 7.3.3. Staff analysis, findings of fact, and recommendations.	334
Sec. 7.3.4. Standards and factors governing review of proposed amendments to the	
comprehensive plan map.	335

Sec. 7.3.5. Standards and factors governing review of proposed amendn	
zoning map	335
Sec. 7.3.6. Reserved.	336
Sec. 7.3.7. Action by the planning commission	336
Sec. 7.3.8. Action by the city council	336
Sec. 7.3.9. Conditions of zoning.	337
Sec. 7.3.10. Modifications and changes to approved conditions of zoning	g337
DIVISION 4. SPECIAL LAND USE PERMITS	338
Sec. 7.4.1. Special land use permits generally.	338
Sec. 7.4.2. Initiation of applications and public hearing requirements	338
Sec. 7.4.3. Initiation of ordinance for application for special land use per	mit339
Sec. 7.4.4. Reserved.	339
Sec. 7.4.5. Staff analysis, findings of fact, and recommendation on each	application339
Sec. 7.4.6. Special land use permit; criteria to be considered	339
Sec. 7.4.7. Additional criteria for specified uses.	340
Sec. 7.4.8. Action by the planning commission	341
Sec. 7.4.9. Action by the city council	341
Sec. 7.4.10. Appeals of decisions of the city council	342
Sec. 7.4.11. Limitations of special land use permits.	342
Sec. 7.4.12. Transfer of special land use permits	343
DIVISION 5. VARIANCES AND APPEALS TO THE ZONING BOARD OF APPEALS	343
Sec. 7.5.1. Testimony and burden of proof	343
Sec. 7.5.2. Appeals of decisions of administrative officials	343
Sec. 7.5.3. Applications for variances; and criteria to be used by the zoni appeals in deciding applications for variances	=
Sec. 7.5.4. Applications for variances to reduce or waive off-street parki space requirements	
Sec. 7.5.5. Limitations of authority of the zoning board of appeals	346
Sec. 7.5.6. Decision by the zoning board of appeals	347
Sec. 7.5.7. Compliance with standards upon denial	347
Sec. 7.5.8. Appeals of decisions of the zoning board of appeals	347
Sec. 7.5.9. Fair Housing Act accommodation variance	347
DIVISION 6. SPECIAL ADMINISTRATIVE PERMITS; WAIVERS AND VARIANCES	348
Sec. 7.6.1. Special administrative permits generally	348
Sec. 7.6.2. Standards for special administrative permits, criteria to be ap	plied348
Sec. 7.6.3. Time limitations.	348
Sec. 7.6.4. Reserved	348
Sec. 7.6.5. Administrative variances, administrative waivers: authority	3/10

	Sec. 7.6.6. Procedures for applications for administrative variances and administrative waivers.	350
	Sec. 7.6.7. Criteria used by the director of planning in deciding administrative variances	
	and administrative waivers.	
	Sec. 7.6.8. Persons entitled to appeal to the zoning board of appeals	351
DIVIS	SION 7. ENFORCEMENT, VIOLATIONS, AND PENALTIES	351
	Sec. 7.7.1. Administration and enforcement; granting of permits.	351
	Sec. 7.7.2. Development permits.	351
	Sec. 7.7.3. Building permits and certificates of occupancy required	351
	Sec. 7.7.4. Applications for permits and certificates of occupancy.	351
	Sec. 7.7.5. Development and building permits; plans required	352
	Sec. 7.7.6. Issuance of development permits.	352
	Sec. 7.7.7. Duration of validity of development permits.	353
	Sec. 7.7.8. Building inspection.	353
	Sec. 7.7.9. Records.	353
	Sec. 7.7.10. Inspection; right of entry.	353
	Sec. 7.7.11. Inspection; warrants.	354
	Sec. 7.7.12. Remedies.	354
	Sec. 7.7.13. Notice to stop work; revocation of permits	354
	Sec. 7.7.14. Fees	355
	Sec. 7.7.15. Certificates of occupancy	355
	Sec. 7.7.16. Violations of this chapter.	355
	Sec. 7.7.17. Penalties.	356
	Sec. 7.7.18. Repeal of conflicting ordinances; validity of prior approvals and actions	356
	Sec. 7.7.19. Reserved.	356
ARTICLE 8.	NONCONFORMITIES	357
	Sec. 8.1.1. Statement of intent and purpose.	357
	Sec. 8.1.2. Applicability.	357
	Sec. 8.1.3. Legal nonconforming lot.	358
	Sec. 8.1.4. Legal nonconforming single-family lots; lot merger requirements	359
	Sec. 8.1.5. Nonconforming use.	359
	Sec. 8.1.6. Nonconforming structures.	360
	Sec. 8.1.7. Landscaping and screening requirements for new or additional parking, service or storage areas.	360
	Sec. 8.1.8. Nonconforming parking.	
	Sec. 8.1.9. Prior nonconformities	
	Sec. 8.1.10. Nonconforming signs.	
	Sec. 8.1.11. Nonconformities caused by government action.	
	- 555. 5	

Sec. 8.1.12. Rezoning that results in nonconforming structures	361
Sec. 8.1.13. Nonconforming uses requiring a special administrative permit or special land use permit.	361
Sec. 8.1.14. Buildings and structures where construction has begun	361
Sec. 8.1.15. Reconstruction of damaged or destroyed nonconforming structures	362
Sec. 8.1.16. Expansion, redevelopment or improvement of legal nonconforming buildi structures and/or sites.	•
Sec. 8.1.17. Prior variances, special exceptions, and special permits authorized	363
ARTICLE 9. DEFINITIONS	364
Sec. 9.1.1. Statement of intent and purpose.	364
Sec. 9.1.2. Interpretation.	364
Sec. 9.1.3. Defined terms.	364
Sec. 9.2. Official zoning maps	422
Sec. 9.3. Stonecrest overlay maps	422
Sec. 9.4. I-20 Corridor overlay maps.	422
Sec. 9.5. Transition period	422

### <u>Tables</u>

Table 1.1. Prior Zoning District Conversion to Established New Districts	5
Table 2.1. Zoning Districts Established	10
Table 2.2. Residential Zoning Districts Dimensional Requirements	11
Table 2.3. Summary of Density Ranges for Medium and High Density Residential Zoning Districts	42
Table 2.4. Medium and High Density Residential Zoning Districts Dimensional Requirements	42
Table 2.6. Residential Density Bonus Eligibility and Percent, with Example Calculation	48
Table 2.9. MR-2 Building Height	58
Table 2.11. HR-1 Building Height	62
Table 2.13. HR-2 Building Height	66
Table 2.15. HR-3 Building Height for Density	70
Table 2.16. Summary of Mixed-Use Zoning District Densities	71
Table 2.17. Mixed-Use Zoning Districts Dimensional Requirements	72
Table 2.19. Residential Density Bonus Eligibility and Percent, with Example Calculation	79
Table 2.24. Nonresidential Zoning Districts Dimensional Requirements	93
Table 3.1 Overlay Use Table	131
Table 3.2. Bonus FAR: Tier I	158
Table 3.2. Bonus FAR: Tier II	160
Table 3.3 Bonus FAR: Tier III	162
Table 3.4 Bonus FAR: Tier IV	165
Table 3.9. Maximum Bonus Floor Area Ratio in Interstate 20 Corridor Compatible Use Overlay	178
Table 4.1. Use Table	189
Table 4.2. Maximum Accessory Building Floor Area - Select Residential Structures	200
Table 4.3. Temporary Outdoor Uses Operational Requirements	258
Table 5.1. Required Streetscape Dimensions	277
Table 5.2(a). Transitional Buffer Class by District	282
Table 5.2(b). Transitional Buffer Minimum by Buffer Class	282
Table 5.3. Fence and Wall Standards	285
Table 5.4. Enhanced Open Space: Minimum Requirements	289
Table 5.5. Enhanced Open Space Types with Minimum Size	290
Table 5.7. Lighting Level Standards by Footcandle	294
Table 6.1. Minimum Parking Space Dimensions	312
Table 6.2. Off-street Parking Ratios	314
Table 6.3. Shared Parking Reduction Table	319
Table 6.4. Example of Shared Parking Reduction Calculation	320
Table 6.5. Off-street loading space requirements	322

### **Chapter 27 ZONING ORDINANCE**

### ARTICLE 1. GENERAL REQUIREMENTS

#### **DIVISION 1. GENERAL PROVISIONS**

#### Sec. 1.1.1. Short title.

This chapter shall be known and shall be cited as the "Zoning Ordinance of Stonecrest, Georgia," and may be referred to herein as "zoning ordinance" or "this chapter."

(Ord. of 8-2-2017, § 1(1.1.1))

#### Sec. 1.1.2. Effective date.

This zoning ordinance was adopted on August 7, 2017, and became effective on August 7, 2017 (the "effective date"). As of the effective date, any pre-existing zoning ordinance shall be repealed.

(Ord. of 8-2-2017, § 1(1.1.2))

### Sec. 1.1.3. Purpose and intent of code.

This chapter is enacted by the City of Stonecrest to promote the public health, safety, morals and general welfare of the residents of the City of Stonecrest, Georgia, and to implement the Comprehensive Plan. To these ends, this chapter is intended to achieve the following purposes:

- A. To guide and regulate the orderly growth, development, redevelopment and preservation of the City of Stonecrest in accordance with a well-considered comprehensive plan and with long-term objectives, principles and standards deemed beneficial to the interest and welfare of the people;
- B. To protect the established character of both private and public property;
- C. To promote, in the public interest, the wise utilization of land;
- D. To provide for adequate light, air, convenience of access, and safety from fire, flood and other dangers;
- E. To reduce or prevent congestion in the public streets;
- F. To facilitate the creation of a convenient, attractive and harmonious community;
- G. To encourage an aesthetically attractive environment, both built and natural, and to provide for regulations that protect and enhance these aesthetic considerations;
- H. To expedite the provision of adequate police and fire protection, safety from crime, disaster evacuation, civil defense, transportation, water, sewerage, flood protection, schools, parks, forests, playgrounds, recreational facilities, airports and other public requirements;
- I. To protect against destruction of, or encroachment upon, historic areas;
- J. To protect against overcrowding of land, overcrowding of population in relation to the community facilities existing or available, obstruction of light and air, danger and congestion in travel and transportation, and loss of life or health or property from fire, flood, or other danger;

### The Code of the City of Stonecrest, Georgia, Chapter 27 ZONING ORDINANCE ARTICLE 1. GENERAL REQUIREMENTS

- To encourage economic development activities that provide desirable employment and enlarge the tax base;
- L. To promote the preservation of the unique natural and physical resources of the City including forested areas, riverbeds, stream beds, and archaeological sites;
- M. To achieve compliance with all applicable state and federal regulations;
- N. To protect the public welfare by protecting approach slopes and other safety areas of licensed airports;
- O. To provide for and promote housing for all income groups and all citizens within the city;
- P. To implement the authority, powers and duties of the planning commission and the zoning board of appeals pursuant to state and local law, including, but not limited to, Ga. Const. art. IX, section II, ¶ IV;
- Q. To reduce or eliminate the secondary effects of sexually oriented businesses and other establishments that create such secondary effects while protecting legitimate constitutional rights of said establishments; and
- R. To provide for protection of the constitutional rights and obligations of all citizens within the city.

(Ord. of 8-2-2017, § 1(1.1.3))

### Sec. 1.1.4. Minimum requirements.

In their interpretation and application, the provisions of this chapter shall be considered minimum requirements for the promotion of the public health, safety, morals and general welfare, as set forth in section 1.1.3 hereof establishing the intent and purpose of this chapter. Within each zoning district, the regulations set forth shall be minimum requirements and shall apply uniformly to each class or kind of building, structure or land, except as may be altered through conditions of zoning applied to specific properties or variances or waivers, as provided for in article 7 of this chapter.

(Ord. of 8-2-2017, § 1(1.1.4))

### Sec. 1.1.5. Authority.

This chapter is enacted pursuant to the City of Stonecrest's authority to adopt plans and exercise the power of zoning granted by the Ga. Const. art. IX, section II, ¶ IV; City of Stonecrest's authority to enact regulations and exercise powers granted by the Ga. Const. art. IX, section II, ¶¶ I and III; authority granted by the State of Georgia, the City of Stonecrest's Charter, and the Official Code of Georgia Annotated (O.C.G.A.); the city's general police powers; and other powers and authority provided by federal, state and local laws applicable hereto.

(Ord. of 8-2-2017, § 1(1.1.5))

#### Sec. 1.1.6. General applicability.

All buildings and structures erected hereafter, all uses of land, water, buildings or structures established hereafter, all structural alterations or relocations of existing buildings occurring hereafter, and all enlargements of, additions to, changes in and relocations of existing uses occurring hereafter shall be subject to all regulations of this chapter which are applicable to the zoning district or districts in which such buildings, structures, uses or land are located. Existing buildings, structures and uses which comply with the regulations of this chapter shall be subject to all regulations of this chapter. Existing buildings, structures and uses which do not comply with the regulations of this chapter shall be authorized to continue subject to the provisions of article 8 of this chapter relating to nonconformities.

(Ord. of 8-2-2017, § 1(1.1.6))

### Sec. 1.1.7. Applicability to all property.

The regulations in this chapter shall apply to all buildings, structures, land and uses within the incorporated area of Stonecrest, Georgia.

(Ord. of 8-2-2017, § 1(1.1.7))

### Sec. 1.1.8. General prohibition.

No building or structure, and no use of any building, structure, land, or property, and no lot of record, now or hereafter existing, shall hereafter be established, constructed, expanded, altered, moved, diminished, divided, eliminated or maintained in any manner except in conformity with the provisions of this chapter. No use of any land, building, structure or property shall be permitted unless expressly and specifically authorized in the district or districts within which said use is located or by the supplemental regulations contained in article 4 of this chapter. When a use is not directly mentioned, the director of planning may determine that the proposed use is functionally similar to an allowed land use, as listed in Table 4.1, Use Regulations. The city council subsequently amend the applicable definitions in article 9 of this chapter, pursuant to the amendment procedures in article 7 of this chapter.

(Ord. of 8-2-2017, § 1(1.1.8))

### Sec. 1.1.9. Interpretation and authority to administer.

The director of planning is designated to administer, interpret and enforce the provisions of this chapter for all proposed zoning, variances, comprehensive planning, and applications requiring zoning compliance, including, but not limited to, subdivisions, site plans, permits and zoning compliance certifications for licenses and occupational taxes. Unless otherwise specified, where this zoning ordinance refers to "the director" or "the planning director," it shall mean the director of planning or his designee.

(Ord. of 8-2-2017, § 1(1.1.9))

### Sec. 1.1.10. Components of zoning ordinance.

This chapter and the official zoning map and official overlay district maps of the city on file and maintained by the planning department shall together constitute the zoning ordinance.

(Ord. of 8-2-2017, § 1(1.1.10))

### Sec. 1.1.11. Transitional provisions.

- A. New development. Upon the effective date of this zoning ordinance or any subsequent amendment thereafter, any new building, structure or lot legally established shall be used, constructed or developed only in accordance with all applicable provisions of this zoning ordinance.
- B. Existing development. Any existing use, lot, building or other structure legally established prior to the effective date of this zoning ordinance that does not comply with all of the provisions of this zoning ordinance shall be subject to the provisions of article 8 of this chapter, nonconformities.
- C. Transition to new zoning districts. The zoning district names in effect under DeKalb County's prior version of its zoning ordinance are converted as shown in Table 1.1. To the extent other sections of the Code of the City of Stonecrest refer to such previous district names, unless and until such other sections are amended to

# The Code of the City of Stonecrest, Georgia, Chapter 27 ZONING ORDINANCE ARTICLE 1. GENERAL REQUIREMENTS

- reflect a new intent, any reference to such previous district names shall be deemed to refer to both the previous district name and the new district name to which it is converted in this zoning ordinance.
- D. Pre-existing violations. Any violation of the pre-existing zoning ordinance for which a citation has been issued as of the effective date of this zoning ordinance shall continue to be prosecuted subject to the penalties existing at the time of the issuance of the citation. If a violation of the pre-existing zoning ordinance existed as of the effective date of this zoning ordinance without a citation having been issued, and if the underlying activity that would have constituted a violation under the pre-existing zoning ordinance would not constitute a violation under this zoning ordinance, the violation shall be deemed to have been cured and no citation shall be issued.
- E. Completed applications prior to effective date of this zoning ordinance.
  - 1. Any proper and complete application (as defined in article 9 of this chapter) for a permit, license, rezoning, variance, or other approval that was submitted to and accepted by the DeKalb County planning department prior to the effective date of this zoning ordinance shall be evaluated by the City of Stonecrest based on the applicable law, rules, regulations and development standards in place at the time the application was submitted.
  - Applicants who submitted an application prior to the effective date of this zoning ordinance but who
    wish to proceed under the standards of this zoning ordinance may withdraw their application and
    submit a new application in accordance with the standards in this zoning ordinance and pay any fee
    required under this zoning ordinance.

#### F. Prior approvals.

- 1. Zoning conditions.
  - a. Any project that was approved prior to the effective date of the ordinance from which this chapter is derived by DeKalb County may be developed according to the provisions of the previously approved development, program, or plan. Where conditions were attached to such prior approval and such conditions conflict with a standard or requirement of this zoning ordinance, the previously approved zoning condition shall apply. If a previously approved development, program, plan or condition does not address a particular development standard or requirement of this zoning ordinance shall apply.
  - b. If an owner or applicant desires to have the standards and requirements of this chapter to apply instead of standards and requirements established by previously approved zoning conditions, the owner or applicant must apply for a zoning condition amendment, as provided in article 7 of this chapter.
  - c. Notwithstanding subsections A. and B. of this section, when no land disturbance or building permit has been issued on property located in an overlay district and on which a zoning condition was previously approved, and if the previously approved zoning condition is in conflict with the overlay district regulations, the overlay district regulations shall supersede the previously approved zoning condition.
- 2. Development applications. Projects with valid approvals or permits issued prior to the effective date of this zoning ordinance may be developed in accordance with the applicable law, rules, regulations and development standards in effect at the time of the approval or permit issuance, provided the permit or approval is valid and has not lapsed. Any reapplication for an expired approval or permit shall meet the standards of this zoning ordinance.
- 3. Special land use permits. Properties subject to a special land use permit that was approved prior to the effective date of this zoning ordinance shall continue to be subject to the terms of the special land use permit and previous zoning regulations even if the zoning district classification is amended to a new zoning district as part of the adoption of this zoning ordinance.

# The Code of the City of Stonecrest, Georgia, Chapter 27 ZONING ORDINANCE ARTICLE 1. GENERAL REQUIREMENTS

**Table 1.1. Prior Zoning District Conversion to Established New Districts** 

Old District	New District by Type	District Name
	Residential Single-Family Districts	•
R-200	Residential Estate	RE
R-150		
R-30,000	Residential Large Lot	RLG
R-20,000		
R-100	Residential Medium Lot	R-100
R-85	Residential Medium Lot	R-85
R-75	Residential Medium Lot	R-75
R-60	Residential Small Lot	R-60
R-50		
MHP	Mobile Home Park	MHP
R-NVD	Neighborhood Conservation	RNC
	Medium and High Density Residential Dist	tricts
R-A5	Small Lot Residential Mix	RSM
R-A8		
R-CH		
R-CD		
R-DT		
TND		
RM-150		
RM-100	Medium Density Residential-1	MR-1
RM-85	Medium Density Residential-2	MR-2
RM-75		
New	High Density Residential-1	HR-1
RM-HD	High Density Residential-2	HR-2
New	High Density Residential-3	HR-3
	Mixed Use Districts	
PC-1	Mixed Use Low Density	MU-1
New	Mixed Use Low-Medium Density	MU-2
New	Mixed Use Medium Density	MU-3
OCR	Mixed Use High Density	MU-4
PC-2, PC-3	Mixed Use Very High Density	MU-5
	Nonresidential Districts	
NS	Neighborhood Shopping	NS
C-1	Local Commercial	C-1
C-2	General Commercial	C-2
O-I-T	Office-Institutional-Transitional	OIT
O-I	Office-Institutional	OI
O-D	Office-Distribution	OD
М	Light Industrial	M
M-2	Heavy Industrial	M-2

(Ord. of 8-2-2017, § 1(1.1.11))

## Sec. 1.1.12. Relation to and conflict with other provisions.

The provisions of this chapter shall be interpreted and applied so as to constitute the minimum requirements for the promotion of the public health, safety, morals, and general welfare. Whenever any provision of this chapter imposes a greater requirement or a higher standard than is required by any federal or state law or other city ordinance, resolution or regulation, the provision of this chapter shall govern unless preempted by said federal or state law. Whenever any provision of any federal or state law or other city ordinance, resolution or regulation imposes a greater requirement or a higher standard than is required by this chapter, the provision of such state or federal statute or other city ordinance or regulation shall apply. Whenever any conflict arises between this chapter and chapter 14 of the Code of the City of Stonecrest, the provisions of this zoning ordinance shall prevail, with the exception of chapter 14, article II, environmental control. Compliance with the provisions of this chapter shall not be interpreted to obviate the requirements for compliance with any and all other provisions of federal or state law, or the Code, including, but not limited to, the requirements for licenses or permits of any kind.

(Ord. of 8-2-2017, § 1(1.1.12))

#### Sec. 1.1.13. Relation to private agreements.

This chapter is not intended to abrogate, annul or otherwise interfere with any easement, covenant or other private agreement or legal relationship, provided that when the regulations of this chapter are more restrictive or impose higher standards or requirements than such easements, covenants, or other private agreements or legal relationships, the regulations of this chapter shall govern. Private restrictive covenants to which the city is not a party shall not be regulated or enforced by the city under this chapter.

(Ord. of 8-2-2017, § 1(1.1.13))

#### Sec. 1.1.14. Zoning maps.

The city shall be divided into the zoning districts identified in articles 2 and 3 of this chapter, as depicted on the official zoning maps entitled "Official Zoning Map, Stonecrest, Georgia" (the "official zoning maps"). The official zoning maps, to be adopted contemporaneously with this chapter, together with all explanatory information contained or referenced thereon, is hereby adopted by reference and declared to be a part of this chapter.

The official zoning maps shall be adopted contemporaneously with this chapter in digital format and contained on a compact disk to be maintained in its original, unedited and unaltered form by the clerk to the city council. A printed copy of the compact disk's contents depicting the official zoning maps on the date of its initial adoption shall also be maintained in its original, unedited and unaltered form by the clerk to the city council.

Any subsequent amendments made by the city council to the official zoning maps after the initial date of adoption with this chapter shall be indicated on the digital version of the official zoning maps by the director of planning. The director of the planning shall continuously maintain the digital version of the official zoning maps so that they accurately show all amendments made thereto by the city council since the initial date of adoption, indicating the dates of said amendments. A copy of the updated and current version of the official zoning maps in digital format, showing all amendments thereto since the date of initial adoption, shall be held in the custody of the director of planning.

Any conditions of zoning related to any property, either existing at the time of initial adoption imposed by DeKalb County or subsequently imposed by the city council shall be on the official zoning maps, with reference to the applicable zoning case number. The clerk to the city council shall maintain custody of the minutes applicable to the referenced zoning case numbers adopted by the City of Stonecrest, which state the zoning conditions. The director of planning shall maintain the minutes applicable to zoning conditions adopted by DeKalb County prior to the incorporation of the City of Stonecrest. All conditions referenced in the minutes of DeKalb County on parcels previously imposed by DeKalb County are hereby adopted and incorporated as if they were adopted by the City of

# The Code of the City of Stonecrest, Georgia, Chapter 27 ZONING ORDINANCE ARTICLE 1. GENERAL REQUIREMENTS

Stonecrest. If there is a conflict between the conditions on the official zoning map, or the condition is not depicted on the official zoning map, the conditions imposed in the text of the minutes incorporating the conditions shall apply. Uncertified copies of the official zoning maps may be provided to the public for informational purposes only.

Verifications of the current zoning status of property shall be the responsibility of the director of planning. To verify the current zoning status of a particular parcel, an individual may obtain a certified copy of the official zoning maps, or a portion thereof, from the director of planning. Certified copies of the official zoning maps, or portions thereof, shall be certified by the director of planning with his signature and the date on which the portions were certified. The director of planning shall be the final authority as to the current zoning status of all land, buildings and structures located in the city, except for:

- (1) Amendments enacted by the city council but not yet depicted on the official zoning maps; and
- (2) Uncertainties to be clarified by the city council as described in section 1.1.15.

Any inaccuracy on the official zoning maps that is reasonably determined to be a scrivener's error may be corrected by the planning director.

(Ord. of 8-2-2017, § 1(1.1.14))

## Sec. 1.1.15. Interpretation of zoning maps.

Where uncertainty exists as to the boundaries of zoning districts as shown on the official zoning maps, the following rules shall apply:

- A. Boundaries indicated as approximately following the centerlines of streets, highways, or alleys shall be construed to follow centerlines of rights-of-way or prescriptive easements. In case of closure of a street or alley, or vacation of any easement, the boundary shall be construed as remaining at its prior location unless ownership of the closure or vacated area is divided other than at the center, in which case the boundary shall be construed as moving to correspond with the ownership, but not beyond any previous right-of-way or easement line.
- B. Boundaries indicated as approximately following platted lot lines shall be construed as following such lot lines.
- C. Boundaries indicated as approximately following city limit lines shall be construed as following such city limits.
- D. Boundaries indicated as approximately following railroad lines shall be construed to be midway in the right-of-way.
- E. Boundaries indicated as approximately following shorelines of bodies of water shall be construed to follow such shorelines. Boundaries indicated as approximately following the centerlines of creeks, streams, rivers, or other predominantly linear bodies of water shall be construed to follow such centerlines.
- F. Boundaries indicated as parallel to or concentric with, or extensions of features indicated in sections A. through E. of this section, shall be so construed. Distances and dimensions not specifically indicated on the official zoning map shall be determined from the official zoning map by the director of planning.
- G. Where areas appear to be unclassified on the official zoning map, and classification cannot be established by the above rules, such areas shall be considered to be classified Residential Estate (RE) until action is taken by the city council to amend the official zoning map.
- H. Where territory is added to the jurisdictional area, it shall be considered to be classified Residential Estate (RE) until action is taken by the city council to amend the official zoning map.
- I. Where uncertainties continue to exist or further interpretation is required beyond that provided for in the above sections, the question shall be presented by the director of planning to the city council to

# The Code of the City of Stonecrest, Georgia, Chapter 27 ZONING ORDINANCE ARTICLE 1. GENERAL REQUIREMENTS

enact a clarifying resolution and said action shall be recorded on the official zoning map as is provided herein.

(Ord. of 8-2-2017, § 1(1.1.15))

## Sec. 1.1.16. Rules applicable to parcels split into two or more zoning districts.

Where a parcel of land is split into two or more zoning districts, each such portion of said parcel may only be used for the purposes allowed within the zoning district to which each respective portion is classified. No principal or accessory use of land, buildings or structures, and no use or building or structure authorized by special administrative permit, special land use permit, or special exception, shall be authorized unless said use or building or structure is authorized or permitted within the applicable zoning district.

(Ord. of 8-2-2017, § 1(1.1.16))

#### Sec. 1.1.17. Reserved.

# Sec. 1.1.18. Transition period.

In the event that chapter 27 references a code, section, plan, or ordinance of DeKalb County that has not been adopted, amended or developed by the City of Stonecrest, DeKalb County's current version of the code, section, plan or ordinance shall apply. In the event that chapter 27 refers to a department or official not yet created in the City of Stonecrest, the reference shall refer to the planning director or his designee.

(Ord. of 8-2-2017, § 1(1.1.18))

#### Sec. 1.1.19. Annexation.

When the city is a qualified municipality pursuant to O.C.G.A. § 36-66-4(e), all annexed property shall be zoned without further action for the same use for which that property was zoned immediately prior to annexation.

(Ord. of 8-2-2017, § 1(1.1.19))

# DIVISION 2. RELATIONSHIP TO COMPREHENSIVE PLAN

# Sec. 1.2.1. Relationship to comprehensive plan.

- A. Role of the comprehensive plan. The city comprehensive plan, consisting of its future development map and related policies, as may be amended from time to time, is hereby established as the official policy of the city concerning designated future land uses, and as a guide to decisions regarding the appropriate manner in which property may be zoned in the incorporated areas of the city. A copy of the city comprehensive plan, as may be amended from time to time, shall be maintained at the Planning & Zoning Department and be available for inspection by the public.
- B. Relationship between the comprehensive plan and zoning. The city comprehensive plan does not change the existing zoning districts in the city, and does not itself permit or prohibit any existing or future land uses. Instead, the comprehensive plan establishes broad planning policy for current and future land uses and will be consulted as a guideline for making decisions about applications to amend the official city zoning map and text of the zoning ordinance.
- C. Consistency with comprehensive plan character areas. Any applicant seeking to rezone property to a classification that is inconsistent with the adopted comprehensive plan must first obtain approval of an amendment to the comprehensive plan from the City Council, following the procedures in this Zoning Ordinance.
- D. Amendments to the comprehensive plan. The comprehensive plan shall be reviewed and updated or amended (as appropriate) according to a schedule approved by the City Council, and as required by the DCA in compliance with the Rules of DCA, Chapter 110-12-1, Minimum Standards and Procedures for Local Comprehensive Planning. However, exceptions may be granted by the City Council in between the regular review and update cycle in cases of demonstrated hardship, or in cases of large-scale developments that may provide special economic benefits to the community. Requests for amendment exceptions shall be subject to same approval process as any regular scheduled comprehensive plan update, being subject to approval by City Council after receiving recommendations from the Planning Commission and following all the required elements of public involvement process, including public hearings.

[TMOD-21-001]

# **ARTICLE 2. DISTRICT REGULATIONS**

# **DIVISION 1. ESTABLISHMENT OF DISTRICTS**

## Sec. 2.1.1. Districts established.

City of Stonecrest establishes the following zoning districts listed in Table 2.1, which apply to property as illustrated on the official zoning map. See article 3 of this chapter for overlay districts.

**Table 2.1. Zoning Districts Established** 

District Name	District Type			
Residential Single-Family Districts				
RE	Residential Estate			
RLG	Residential Large Lot			
R-100	Residential Medium Lot-100			
R-85	Residential Medium Lot-85			
R-75	Residential Medium Lot-75			
R-60	Residential Small Lot			
MHP	Mobile Home Park			
RNC	Neighborhood Conservation			
Medium and High Density Residentia	l Districts			
RSM	Small Lot Residential Mix			
MR-1	Medium Density Residential-1			
MR-2	Medium Density Residential-2			
HR-1	High Density Residential-1			
HR-2	High Density Residential-2			
HR-3	High Density Residential-3			
Mixed Use Districts				
MU-1	Mixed-Use Low Density			
MU-2	Mixed-Use Low-Medium Density			
MU-3	Mixed-Use Medium Density			
MU-4	Mixed-Use High Density			
MU-5	Mixed-Use Very High Density			
Nonresidential Districts				
NS	Neighborhood Shopping			
C-1	Local Commercial			
C-2	General Commercial			
OD	Office-Distribution			
OI	Office-Institutional			
OIT	Office-Institutional-Transitional			
M	Light Industrial			
M-2	Heavy Industrial			

(Ord. of 8-2-2017, § 1(2.1.1))

#### Sec. 2.1.2. Prior district classifications and conversion.

The zoning district classifications established prior to the effective date of this zoning ordinance in DeKalb County that are no longer active shall be treated as classifications as shown in article 1 of this chapter, Table 1.1.

(Ord. of 8-2-2017, § 1(2.1.2))

#### Sec. 2.1.3. Additional regulations.

Additional regulations for a variety of development and building types can be found in article 4 of this chapter (use regulations), article 5 of this chapter (site development regulations), and article 6 of this chapter (parking). Street type classifications for front setback requirements are set forth in chapter 14.

(Ord. of 8-2-2017, § 1(2.1.3))

#### Sec. 2.1.4. Reserved.

(Ord. of 8-2-2017, § 1(2.1.4))

[TMOD-21-001]

#### Sec. 2.1.5. Permitted uses.

Permitted principal and accessory uses by zoning district, and whether a use is allowed by right or only with special approval, are set forth in Table 4.1. Table 4.1 also provides additional notation where supplemental regulations, also found in article 4 of this chapter, may apply.

# DIVISION 2. RESIDENTIAL ZONING DISTRICTS: DIMENSIONAL REQUIREMENTS

## Sec. 2.2.1. Dimensional requirements.

Dimensional requirements, such as overall site requirements, individual lot dimensions, and setbacks for residential zoning districts are established in Table 2.2, Residential Zoning Districts Dimensional Requirements. Residential infill development may also be subject to compatibility regulations as specified in sections 5.2.3 and 5.2.4.

**Table 2.2. Residential Zoning Districts Dimensional Requirements** 

Residential Sin	gle-Family Zo	ning District	S					
KEY:								
<b>Housing Types</b>	: SF: Single-Fa	mily, TF: Tw	o-Family, TR	F: Three-Fam	nily, MF: Mult	ifamily		
Element	RE	RLG	R-100	R-85	R-75	R-60	МНР	RNC*
			Lot Dime	nsions (minir	num)			
Lot area (square feet)	43,560 (1 acre)	20,000	15,000	12,000	10,000	6,000/3,500 cottage	Parks: 20 acres	*
							Lots: 4,000	
Lot width, street	150	65	100	85	75	60	Parks: 400 Lots: 50	*

frontage								
(feet)								
Lot width at building line (feet)	150	65	100	85	75	60	N/A	*
Lot width fronting cul- de-sac (feet)	35	35	35	35	35	35	N/A	*
Lot coverage (maximum percent)	25	30	35	35	35	35	N/A	*
Bui	lding Setback	ks (minimum)	Subject to a	ticle 5 of this	chapter, Ave	eraging Require	ements	
Front thoroughfares (feet)	60	70	50	50	45	30	Parks: 250 Lots: 10	*
Front arterials (feet)	50	60	40	40	35	20	150	*
Front collector and all other streets (feet)	45	55	35	35	30	If RC/TC/NC: 15 If SUB: 20	100	*
Front with alley access (feet)	N/A	25	25	25	25	10	Parks: N/A Lots: 10	*
Side - interior building setback (feet)	20	10	10	8.5	7.5	7.5	Parks: 50 Lots: 7.5	*
Side - corner lot on public street (feet)**	Same as dis	trict indicate	s front setba	ck, following	street type a	long the corne	r side propert	y line
Rear (feet)	40	40	40	40	40	30	Parks: 40**** Lots: 7.5****	*
		Unit	: Size, heated	living area (ı	minimum)			
Unit size (square feet)	2,000	2,000	2,000	1,800	1,600	1,200 If cottage: 800—1,200	N/A	*
				(maximum)		_		
Main building (feet) (Residential infill overlay = 28 feet)	35	35	35	35	35	35	35	*
Accessory building (feet)	24	24	24	24	24	24	N/A	*
			Open Space (	minimum pe	rcent)			
Open space	20 percent***	20 percent***	20 percent***	20 percent***	20 percent***	20 percent***	20 percent***	*

(Ord. of 8-2-2017, § 1(2.1.5))

[TMOD-21-001]

# DIVISION 3. RE (RESIDENTIAL ESTATE) DISTRICT

## Sec. 2.3.1. Statement of purpose and intent.

The purpose and intent of the City Council in establishing the RE (Residential Estate) District is as follows:

- A. To preserve rural and estate residential character and to provide for very low density rural residential uses.
- B. To provide for the protection of neighborhoods within the city where lots have a minimum area of one acre;
- C. To provide protections for existing development as new subdivisions are created;
- D. To ensure that the uses and structures authorized in the RE (Residential Estate) District are those uses and structures designed to serve the housing, recreational, educational, religious, and social needs of the neighborhood;
- E. To provide for appropriately sized accessible and useable open space in new developments for the health, recreational and social opportunities for city citizens;
- F. To provide areas for agricultural uses as appropriate;
- G. To implement the future development map of the city's comprehensive plan.

(Ord. of 8-2-2017, § 1(2.3.1))

# Sec. 2.3.2. Permitted and special land uses.

Permitted uses and uses requiring special land use permits shall be as provided below. In cases where a use is permitted but there are supplemental use regulations for that use specified in article 4 of this chapter, such regulations shall also apply.

(Ord. of 8-2-2017, § 1(2.3.2)) [TMOD-22-001]

## A. Permitted Uses

The following uses are permitted as of right under this code:

#### Agricultural Activities

- a. Dairy; see section 4.2
- b. Keeping of livestock; see section 4.2
- c. Keeping of poultry/pigeons; see section 4.2

<sup>\*</sup> See division 10 of this article.

<sup>\*\*</sup> See article 5 of this chapter, corner lots section for reduction eligibility.

<sup>\*\*\*</sup> Open space requirement shall apply to new subdivisions if project is >five acres or >36 units (chapter 14).

<sup>\*\*\*\* 100</sup> feet if adjacent to property zoned or used for residential purposes.

- d. Livestock sales pavilion; see section 4.2
- e. Riding academies or stables; see section 4.2
- f. Sawmill, temporary or portable; see section 4.2
- g. Urban Community Garden, up to 5 acres; see section 4.2
- Residential
  - a. Dwelling, single-family (detached)
- 3. Institutional/Public
  - a. Golf course or clubhouse, public or private; see section 4.2
  - b. Government facilities
  - c. Neighborhood or subdivision clubhouse or amenities; see section 4.2
  - d. School, public kindergarten, elementary, middle or high schools
- 4. Commercial
  - a. Kennel, noncommercial
- Communications Utility
  - a. Essential services
  - b. Satellite television antenna; see section 4.2
- 6. Wireless Telecommunications
  - a. Carrier on Wheels (declared emergency); see section 4.2
- B. Special Administrative Uses

The following uses are permitted only with administrative approval:

- 1. Agricultural
  - a. Urban, community garden, over 5 acres
- Residential
  - a. Home occupation, no customer contact; see section 4.2
  - b. Party house
- 3. Commercial
  - Farmer's market, temporary/seasonal; see section 4.2
  - b. Temporary outdoor retail sales; see section 4.2
  - c. Temporary outdoor sales or events, seasonal; see section 4.2
  - d. Temporary produce stand; see section 4.2
  - e. Temporary trailer, as home sales office or construction trailer; see section 4.2
- 4. Wireless Telecommunications
  - a. Attached wireless telecommunication facility used for non-residential purposes (prohibited if used as residential)

- b. Carrier on wheels (non-emergency or event, no more than 120 days); see section 4.2
- c. Small cell installations (new support structures or collocation) on private property or ROW; see section 4.2

## C. Special Land Use Permit

The following uses are permitted only with a special land use permit:

- Residential
  - a. Bed and breakfast establishment; see section 4.2
  - b. Home occupation, with customer contact; see section 4.2
  - c. Child care home, 5 or less; see section 4.2
  - d. Convents or monasteries; see section 4.2
  - e. Personal care home, 6 or less; see section 4.2
  - f. Senior housing; see section 4.2
  - g. Short-term vacation rental
- 2. Institutional/Public
  - a. Cemetery, columbarium, mausoleum; see section 4.2
  - b. Places of worship; see section 4.2
  - c. Recreation club; see section 4.2
  - d. School, private kindergarten, elementary, middle or high schools; see section
  - 4.2
  - e. Special events facility
  - f. Swimming pools, commercial; see section 4.2
- Commercial
  - a. Adult daycare facility, up to 6; see section 4.2
  - b. Animal shelter/rescue center; see section 4.2
  - c. Child day care facility, up to 6; see section 4.2
  - d. Kennel, breeding; see section 4.2
  - e. Kennel, commercial
- 4. Communication Utility
  - a. Amateur radio service or antenna; see section 4.2
- Wireless Telecommunication
  - a. New support structure from 51 feet to 150 feet; see section 4.2
- D. Permitted Accessory